

### **Display Advertisements**

Arkansas Democrat Gazette (3/24/15, 3/25/15, 3/29/15 and 4/12/15)

North Little Rock Times (3/26/15 and 4/9/15)

El Latino (3/26/15 and 4/9/15)

Hola Arkansas News Article (4/10/15)

#### TRANSPORTATION DEPARTMENT

Scott E. Bennett, P.E.

Director

Telephone: (501) 569-2000

Voice/TTY: 711





P.O. Box 2261 Little Rock, AR 72203-2261 Telefax: (501) 569-2400 www.ArkansasHighways.com

March 23, 2015

Arkansas Democrat-Gazette Retail - Display Advertising 121 E. Capitol Ave. Little Rock, AR 72201

Email: trayburn@arkansasonline.com

Attn: Tracy Rayburn

Re: AHTD Job No. CA0602

Greetings,

Please publish the enclosed "Notice of Public Meeting" on the following dates:

Sunday, March 29, 2015 Sunday, April 12, 2015

#### Send one copy of the proof of publication with invoice for payment to:

Arkansas State Highway and Transportation Department

**Attn: Environmental Division / Yulissa Mendoza** 

PO# 17-180 P.O. Box 2261 Little Rock, AR 72203 Phone: 501-569-2281

Fax: 501-569-2089

Sincerely,

Ruby Jordan-Johnson Section Head-Public Involvement **Environmental Division** 

# OPEN HOUSE NOTICE OF PUBLIC MEETING



WHAT: Public Involvement Meeting to discuss and present transportation solutions for the I-30 Planning and Environmental Linkages Study. Information will be presented on the evaluation and screening of the Reasonable Alternatives and the resulting PEL Recommendation(s). The study area includes I-30 in Little Rock and North Little Rock, from I-40 to I-530, including the Arkansas River Bridge, as well as I-40 from JFK Blvd. to Hwy. 67.

**WHEN:** Thursday, April 16, 2015 4:00 p.m. to 7:00 p.m.

WHERE: Horace Mann Arts and Science Magnet Middle School (Cafeteria) 1000 East Roosevelt Road Little Rock, AR

Sponsor: Arkansas State Highway and Transportation Department (AHTD)

Special communication or accommodation needs under the Americans with Disabilities Act (ADA) may contact the Connecting Arkansas Program Manager at 501-255-1519 or email <a href="mailto:Info@ConnectingArkansasProgram.com">Info@ConnectingArkansasProgram.com</a>.

The hearing or speech impaired, may contact the Arkansas Relay System at (Voice/TTY 711). Requests should be made at least 4 days prior to the public meeting.

NOTICE OF NONDISCRIMINATION: The Arkansas State Highway and Transportation Department (AHTD) complies with all civil rights provisions of federal statutes and related authorities that prohibit discrimination in programs and activities receiving federal financial assistance. Therefore, the Department does not discriminate on the basis of race, sex, color, age, national origin, religion or disability, in the admission, access to and treatment in the Department's programs and activities, as well as the Department's hiring or employment practices. Complaints of alleged discrimination and inquiries regarding the Department's nondiscrimination policies may be directed to Joanna P. McFadden Section Head-EEO/DBE (ADA/504/Title VI Coordinator), P. O. Box 2261, Little Rock, AR 72203, (501) 569-2298, (Voice/TTY 711), or the following email address: Joanna.Mcfadden@arkansashighways.com

This notice is available from the ADA/504/Title VI Coordinator in large print, on audiotape and in Braille.

AHTD Job No. CA0602 / ConnectingArkansasProgram.com

#### TRANSPORTATION DEPARTMENT

Scott E. Bennett, P.E.

Director

Telephone: (501) 569-2000

Voice/TTY: 711





P.O. Box 2261 Little Rock, AR 72203-2261 Telefax: (501) 569-2400 www.ArkansasHighways.com

March 20, 2015

The Times **Retail – Display Advertising**400 W. 26<sup>th</sup> St.

North Little Rock, AR 72114

Email: tmason@cabotstarherald.com

Attn: Teresa Mason

Re: AHTD Job No. CA0602

Greetings,

Please publish the enclosed "Notice of Public Meeting" on the following dates:

Thursday, March 26, 2015 Thursday April 9, 2015

#### Send one copy of the proof of publication with invoice for payment to:

Arkansas State Highway and Transportation Department

Attn: Environmental Division / Yulissa Mendoza

PO# 17-186 P.O. Box 2261 Little Rock, AR 72203 Phone: 501-569-2281

Fax: 501-569-2089

Sincerely,

Ruby Jordan-Johnson Section Head-Public Involvement Environmental Division

# OPEN HOUSE NOTICE OF PUBLIC MEETING



WHAT: Public Involvement Meeting to discuss and present transportation solutions for the I-30 Planning and Environmental Linkages Study. Information will be presented on the evaluation and screening of the Reasonable Alternatives and the resulting PEL Recommendation(s). The study area includes I-30 in Little Rock and North Little Rock, from I-40 to I-530, including the Arkansas River Bridge, as well as I-40 from JFK Blvd. to Hwy. 67.

**WHEN:** Thursday, April 16, 2015 4:00 p.m. to 7:00 p.m.

WHERE: Horace Mann Arts and Science Magnet Middle School (Cafeteria) 1000 East Roosevelt Road Little Rock, AR

Sponsor: Arkansas State Highway and Transportation Department (AHTD)

Special communication or accommodation needs under the Americans with Disabilities Act (ADA) may contact the Connecting Arkansas Program Manager at 501-255-1519 or email <a href="mailto:Info@ConnectingArkansasProgram.com">Info@ConnectingArkansasProgram.com</a>.

The hearing or speech impaired, may contact the Arkansas Relay System at (Voice/TTY 711). Requests should be made at least 4 days prior to the public meeting.

NOTICE OF NONDISCRIMINATION: The Arkansas State Highway and Transportation Department (AHTD) complies with all civil rights provisions of federal statutes and related authorities that prohibit discrimination in programs and activities receiving federal financial assistance. Therefore, the Department does not discriminate on the basis of race, sex, color, age, national origin, religion or disability, in the admission, access to and treatment in the Department's programs and activities, as well as the Department's hiring or employment practices. Complaints of alleged discrimination and inquiries regarding the Department's nondiscrimination policies may be directed to Joanna P. McFadden Section Head-EEO/DBE (ADA/504/Title VI Coordinator), P. O. Box 2261, Little Rock, AR 72203, (501) 569-2298, (Voice/TTY 711), or the following email address: Joanna.Mcfadden@arkansashighways.com

This notice is available from the ADA/504/Title VI Coordinator in large print, on audiotape and in Braille.

AHTD Job No. CA0602 / ConnectingArkansasProgram.com

#### TRANSPORTATION DEPARTMENT

Scott E. Bennett, P.E.

Director

Telephone: (501) 569-2000

Voice/TTY: 711





P.O. Box 2261 Little Rock, AR 72203-2261 Telefax: (501) 569-2400 www.ArkansasHighways.com

March 20, 2015

El Latino

Retail – Display Advertising
201 East Markham, Suite 200
Little Rock, AR 72201
Email: luis@arktimes.com
Attn: Luis Garciarossi

Re: AHTD Job No. CA0602

Greetings,

Please publish the enclosed "Notice of Public Meeting" on the following dates:

Thursday, March 26, 2015 Thursday April 9, 2015

#### Send one copy of the proof of publication with invoice for payment to:

Arkansas State Highway and Transportation Department

Attn: Environmental Division / Yulissa Mendoza

PO# 17-182 P.O. Box 2261 Little Rock, AR 72203 Phone: 501-569-2281

Fax: 501-569-2089

Sincerely,

Ruby Jordan-Johnson Section Head-Public Involvement Environmental Division

### AVISO DE REUNIONES PÚBLICA DE FORO ABIERTO



**QUÉ:** 

Reunión de Participación Pública para discutir y presentar soluciones de transporte para el Estudio de Planeación y Vínculos Ambientales de la I-30. Se presentará información sobre la evaluación y filtración de Alternativas Razonables y las recomendaciones de la Planeación y Vínculos Ambientales (PEL). El área de estudio incluye I-30 en Little Rock y North Little Rock desde I-40 hasta I-530, incluyendo el Puente del Rio Arkansas y también I-40 desde el bulevar JFK hasta la carretera 67.

**CUÁNDO:** Jueves, 16 de Abril del 2015 4 p.m. a 7 p.m.

**DONDE:** Cafetería de la Escuela Secundaria de Artes y Ciencias de Horace Mann 1000 Calle East Roosevelt Little Rock, AR

Patrocinador: El Departamento de Carreteras y Transporte del Estado de Arkansas (AHTD, por sus siglas en inglés)

Necesidades especiales de comunicación o acomodo bajo la Ley de Americanos con Discapacidades (ADA, por sus siglas en inglés) pueden ponerse en contacto con el administrador de programas Connecting Arkansas al teléfono 501-255-1519 o por correo electrónico <a href="mailto:Info@ConnectingArkansasProgram.com">Info@ConnectingArkansasProgram.com</a>.

Si tiene necesidades comunicativas especiales, puede contactar el sistema de Retransmisión de Arkansas al (Voz / TTY 711). Las solicitudes deben hacerse por lo menos 4 días antes de la reunión pública. Si tiene cualquier pregunta sobre este proyecto contacte a Miguel Mondragon al (501) 569-2384.

AVISO DE NO DISCRIMINACIÓN: El Departamento de Carreteras y Transporte del Estado de Arkansas (AHTD, por sus siglas en inglés) cumple con todas las disposiciones de derechos civiles de los estatutos federales y autoridades relacionadas que prohíben la discriminación en programas y actividades que reciben asistencia financiera federal. Por lo tanto, el Departamento no discrimina en base a raza, sexo, color, edad, origen nacional, religión o discapacidad, en la admisión, el acceso y el tratamiento en los programas y las actividades del Departamento, así como en las prácticas de contratación o empleo del Departamento. Las quejas de presunta discriminación y consultas sobre la política antidiscriminatoria del Departamento se pueden dirigir a Joanna P. McFadden Jefe de Sección-EEO / DBE (Coordinador ADA/504/Título VI), PO Box 2261, Little Rock, AR 72203, (501) 2298, (Voz / TTY 711), o al correo Joanna.Mcfadden@arkansashighways.com

Este aviso está disponible a través de la Coordinadora ADA/504/Título VI en letra grande, cinta de audio y en braille.

AHTD Número de Trabajo CA0602

#### TRANSPORTATION DEPARTMENT

Scott E. Bennett, P.E.

Director

Telephone: (501) 569-2000

Voice/TTY: 711





P.O. Box 2261 Little Rock, AR 72203-2261 Telefax: (501) 569-2400 www.ArkansasHighways.com

March 27, 2015

Hola Arkansas

Retail – Display Advertising
P.O. Box 25743

Little Rock, AR 72221

Email: publisher@hola-arkansas.com

Attn: Maura

Re: AHTD Job No. CA0602

Greetings:

Please publish the enclosed "Spanish News Article" on the following date:

Friday, April 10, 2015

Send one copy of the proof of publication with invoice for payment to:

Arkansas State Highway and Transportation Department **Attention:** Environmental Division/Yulissa Mendoza PO # 17-189

P. O. Box 2261 Little Rock, Arkansas 72203 Phone: 501-569-2281 Fax: 501-569-2089

Sincerely,

Ruby Jordan-Johnson Section Head - Public Involvement Environmental Division

Enclosure

The Arkansas State Highway and Transportation Department (AHTD) is dedicated to working with the local community to provide safe and reliable transportation solutions for Arkansas. As part of this mission, AHTD has been conducting a Planning and Environmental Linkages (PEL) study to encourage community discussion and involvement for transportation improvements along Interstate 30 in central Arkansas.

The I-30 PEL study area includes I-30 from I-40 in the north to I-530 in the south, including the Arkansas River Bridge, as well as I-40 from JFK Boulevard east to U.S. 67.

A major focus of the study is to identify and document the transportation needs and potential improvements for the I-30 study area. Some of the transportation challenges being addressed include traffic congestion and increasing travel times, inadequate roadway capacity for existing and future traffic, roadway safety and operational concerns, and structural and functional roadway and bridge deficiencies.

The PEL process provides an opportunity for early input and coordination with the public, affected communities and agencies. AHTD understands that any proposed solution for the transportation corridor must address issues and concerns from many stakeholders. The PEL process is driven by continuous outreach to engage the community throughout the study. A public meeting has been scheduled on April 16 to discuss and present transportation solutions for the I-30 corridor, and you are encouraged to attend to view maps and exhibits, ask questions, and share your thoughts and ideas on the I-30 study. The meeting will be held in a "come and go" format with no formal presentation.

If you have any questions concerning this project, please contact Miguel Mondragon at (501) 569-2384.

#### **I-30 PEL Study Public Meeting**

Thursday, April 16, 2015 4–7 p.m. Horace Mann Arts and Science Magnet Middle School (Cafeteria) 1000 East Roosevelt Road Little Rock, AR El Departamento de Carreteras y Transporte del Estado de Arkansas (DCTA) está dedicado a trabajar en conjunto con la comunidad local para proveer soluciones de transporte seguras y fiables. Como parte de esta misión DCTA ha estado realizando un estudio de Vínculos de Planeamiento y Medio Ambiente (VPMA) para fomentar la discusión y participación comunitaria para mejoras en el transporte a lo largo de la carretera interestatal 30 en el área central de Arkansas.

El estudio VPMA de la I-30 incluye la I-30 desde el Norte de la I-40 hasta el Sur de la I-530, incluyendo el puente sobre el río Arkansas y también la I-40 desde el Este del bulevar JFK hasta la U.S. 67.

Uno de los aspectos principales del estudio es el de identificar y documentar las necesidades de transporte y las posibles mejoras para la zona del estudio en al área de la I-30. Algunos de los desafíos de transporte que están siendo evaluados incluyen la congestión del tráfico, el aumento de los tiempos de viaje, la capacidad insuficiente de la carretera para el tráfico actual y futuro, la seguridad vial y los asuntos operacionales y las deficiencias estructurales y funcionales de las carreteras y los puentes.

El proceso de VPMA provee una oportunidad para obtener opiniones con anticipación y para coordinar con el público, las comunidades y agencias afectadas.

EL Departamento de carreteras y transporte del estado de Arkansas comprende que cualquier solución propuesta para el corredor de transporte debe incluir las cuestiones y preocupaciones de las numerosas partes interesadas.

El proceso de VPMA es impulsado por un esfuerzo continuo para incluir a la comunidad durante todo el estudio.

El día 16 de abril se llevará a cabo una reunión pública, para discutir y presentar soluciones de transporte para el corredor de la I-30 y le animamos a usted a asistir para ver mapas y exposiciones, hacer preguntas y compartir sus pensamientos e ideas en el estudio de la I-30. La reunión se llevará a cabo en un formato de "ir y venir", sin presentaciones formales.

Si tiene cualquier pregunta sobre este proyecto contacte a Miguel Mondragon al (501) 569-2384.

#### Reunión de Participación pública

Jueves, 16 de abril del 2015 4-7pm Cafetería de la Escuela Secundaria de Artes y Ciencias de Horace Mann 1000 Calle East Roosevelt Little Rock, AR

#### Maura Lozano-Yancy publisher@hola-arkansas.com President & Group Publisher Presidente & Gerente de Publicaciones

Michael Warren Yancy sales@hola-arkansas.com Sales & Strategic Partnerships VP Ventas & Alianzas Estratégicas

**Maria Mendez** 

editor@hola-arkansas.com **Associate Managing Editor** Editora Asociada de Gerencia

 Juan Bustamante **Community Affairs Director Director Servicios Communitarios** 

Steven Montgomery VP Creative & Group Designer VP de Diseño del Grupo

Fabian Orozco Jimenez production@hola-arkansas.com **Production & Design Director** Director de Diseño y Produccion

Juan Carlos Uribe Website & Social Media Management Director de Sitios Web and Medios Sociales

Karina Oliva

Karina@Hola-MediaGroup.com Social Media Communications Manager Gerente de Comunicaciones Sociales

> Jeff Nixon Associate Webmaster, IT Asesor Director de I'l

Laura Martinez de Gutiérrez Katherina-Marie Craft **Photographers Fotografos** 

Francisco Granados **Distribution Relations** Asesor de Distribución



Propiedad Literaria de ¡Hola! Arkansas Hispanic Media & Publishing Co. An ¡Hola! Media Group LLC publication

### Sales & Distribution Office

P. O Box 25743 Little Rock, Arkansas 72118 (501) 771-5007

Toll-free: 1-844-300-HOLA www.Hola-Arkansas.com

© Copyright 2000-2015

ALL RIGHTS RESERVED. All materials contained on this publication are protected by United States copyright law and no part of this publication may be reproduced, distributed, transmitted, displayed, published or broadcast without the prior written permission of ¡Hola! Media Group, LLC / ¡Hola! Arkansas Hispanic Media & Publishing Co. You may not alter or remove any trademark, copyright or other notice from copies of the content.

## AHTD invita al público a discutir mejoras a la carretera I-30

Hola! Arkansas Little Rock, AR

El Departamento de Carreteras y Transporte del Estado de Arkansas (AHTD, por sus siglas en inglés) está dedicado a trabajar en conjunto con la comunidad local para proveer soluciones de transporte seguro y fiable. Como parte de esta misión, la AHTD ha estado realizando un estudio de Vínculos de Planeamiento y Medio Ambiente (PEL, por sus siglas en inglés) para fomentar la discusión y participación comunitaria para mejoras en el transporte a lo largo de la carretera interestatal 30 en . el área central de Arkansas.

El estudio del área de la I-30 del PEL incluye la I-30. desde la I-40 al norte hasta la I-530 Sur, incluyendo el puente Arkansas River Bridge y también la I-40 desde el bulevar este de la JFK hasta la vía U.S. 67.

Uno de los aspectos principales del estudio es el de identificar y documentar las necesidades de transporte y las posibles mejoras para el estudio del área de la I-30.

Algunos de los desafíos de transporte que están siendo evaluados incluyen la conturales y funcionales de las carreteras y los puentes.

El proceso del PEL provee una oportunidad para obtener opiniones anticipadas y coordinar con el público, las



tráfico, el aumento en los tiempos de recorrido, la insuficiente capacidad de la carretera para el actual y futuro tráfico, la seguridad

afectadas. comprende que cualquier solución propuesta para las rutas de transporté debe incluir las vial, los asuntos operacionacuestiones y preocupaciointeresadas. El proceso del PEL es impulsado por un esfuerzo continuo de incluir durante todo el estudio a la

comunidad. El día jueves 16 de abril de 4 a 7 p.m. se realizará una reunión pública en la Cafetería de la Escuela Intermedia de Artes y Ciencias Horace Mann ubicada en el 1000 East Roosevelt Rd en Little Rock, AR, para discutir y presentar soluciones de transporte para la carretera I-30, se le recomienda asistir para ver los mapas y exposiciones, hacer preguntas y compartir sus pensamientos e ideas en el estudio de la I-30. La reunión se llevará a cabo en un formato de "intercambio de ideas", sin presentaciones formales.

Si tiene cualquier pregunta sobre este proyecto contacte a Miguel Mondragón al

### AHTD to hold public involvement meeting to discuss improvements to Interstate 30

¡Hola! Arkansas Little Rock, AR

The Arkansas State Highway and Transportation Department (AHTD) is dedicated to working with the local community to provide safe and reliable transportation solutions for Arkansas. As part of this mission. AHTD has been conducting a Planning and Environmental Linkages (PEL) study. to encourage community discussion and involvement for transportation improvements along Interstate 30 in central Arkansas.

The I-30 PEL study area includes I-30 from I-40 in the north to I-530 in the south, including the Arkansas River Bridge, as well as I-40 from JFK Boulevard east to U.S. 67.

les, las deficiencias estruc-

A major focus of the study is to identify and document the transportation needs and potential improvements for the I-30 study area.

Some of the transportation challenges being addressed include traffic congestion and increasing travel times, inadequate roadway capacity for existing and future traffic, roadway safety and operational concerns, and structural and functional roadway and bridge deficiencies.

nes de las numerosas partes

y las agencias


The PEL process provides an opportunity for early input and coordination with the public, affected communities and agencies.

AHTD understands that any proposed solution for the transportation corridor must address issues and concerns from many stakeholders. The PEL process is driven by continuous outreach to engage the community throughout the study.

A public meeting has been scheduled on Thursday April 16 from 4 to 7 p.m. in the

Horace Mann Arts and Science Magnet Middle School at the Cafeteria located at 1000 East Roosevelt Road in Little Rock, AR, to discuss and present transportation solutions for the I-30 corridor, and you are encouraged to attend to view maps and exhibits, ask questions, and share your thoughts and ideas on the I-30 study. The meeting will be held in a "come and go" format with no formal presentation.


If you have any questions concerning this project, please contact Miguel Mondragon at (501) 569-2384.



ANECESITA UN BUEN ABOCADO? **NEED A GOOD LAWYER?** 









William O. "Bill" James, Jr.

### **Public Meeting Flyer**

English Version
Spanish Version
Flyer Distribution List

### OPEN HOUSE PUBLIC MEETING NOTICE



**WHAT:** Public Involvement Meeting to discuss and present

transportation solutions for the I-30 Planning and

Environmental Linkages Study. The study area includes

I-30 in Little Rock and North Little Rock from

I-40 to I-530, including the Arkansas River Bridge,

as well as I-40 from JFK Blvd. to Hwy. 67.

WHEN: Thursday, April 16, 2015

4:00 p.m. to 7:00 p.m.

**WHERE:** Horace Mann Arts and Science Magnet Middle School

(Cafeteria)

1000 East Roosevelt Road

Little Rock, AR

The Arkansas State Highway and Transportation Department (AHTD) will conduct a public involvement meeting in Little Rock, Arkansas to discuss and present transportation solutions for the Interstate 30 Planning and Environmental Linkages (PEL) Study. This meeting will present information on the evaluation and screening of the Reasonable Alternatives (that were presented at the public meeting on January 29, 2015) and the resulting PEL Recommendation(s). The PEL Recommendation(s) will be further refined during the NEPA process. This will be an "open house" meeting with no formal presentations. The public is invited to visit any time during the scheduled hours to view maps and exhibits, ask questions, and provide input on the study.

Anyone needing project information or special accommodations under the Americans with Disabilities Act (ADA) is encouraged to write to the Connecting Arkansas Program Manager, 4701 Northshore Drive, North Little Rock, AR 72118, call (501) 255-1519, fax (501) 372-8042 or email <a href="mailto:Info@ConnectingArkansasProgram.com">Info@ConnectingArkansasProgram.com</a>. Hearing or speech impaired, please contact the Arkansas Relay System at (Voice/TTY 711). Requests should be made at least four days prior to the public meeting.

NOTICE OF NONDISCRIMINATION: The Arkansas State Highway and Transportation Department (AHTD) complies with all civil rights provisions of federal statutes and related authorities that prohibit discrimination in programs and activities receiving federal financial assistance. Therefore, the Department does not discriminate on the basis of race, sex, color, age, national origin, religion or disability, in the admission, access to and treatment in the Department's programs and activities, as well as the Department's hiring or employment practices. Complaints of alleged discrimination and inquiries regarding the Department's nondiscrimination policies may be directed to Joanna P. McFadden Section Head - EEO/DBE (ADA/504/Title VI Coordinator), P.O. Box 2261, Little Rock, AR 72203, (501) 569-2298, (Voice/TTY 711), or the following email address: Joanna.Mcfadden@arkansashighways.com

This notice is available from the ADA/504/Title VI Coordinator in large print, on audiotape and in Braille. AHTD Job No. CA0602 / ConnectingArkansasProgram.com

## AVISO DE REUNION PÚBLICA DE FORO ABIERTO



WHAT:

Reunión de Participación Pública para discutir y presentar soluciones de transporte para el Estudio de Planeación y Vínculos Ambientales (PEL, por sus siglas en inglés) de la carretera I-30. El área de estudio incluye Interestatal 30 en Little Rock y North Little Rock desde Interestatal 40 hasta Interestatal 530, incluyendo el Puente del Rio Arkansas y también Interestatal 40 desde el bulevar JFK hasta la carretera 67.

WHEN: Jueves, 16 de abril del 2015

4:00 p.m. a 7:00 p.m.

WHERE: Cafetería de la Escuela Secundaria de Artes y Ciencias de Horace Mann

1000 Calle East Roosevelt

Little Rock, AR

\*

El Departamento de Carreteras y Transporte del Estado de Arkansas (AHTD, por sus siglas en inglés) realizara una reunión de participación pública en Little Rock, Arkansas para discutir y presentar soluciones de transporte para el Estudio de Planeación y Vínculos Ambientales (PEL, por sus siglas en ingles) de la carretera I-30. Esta reunión presentará información sobre la evaluación y filtración de las Alternativas Razonables (las cuales fueron presentadas en la reunión pública del 29 de enero del 2015) y las recomendaciones que surgieron de la la Planeacion y Vínculos Ambientales (PEL). Las recomendaciones del estudio PEL serán perfeccionadas aún más de acuerdo al proceso de la Ley Nacional de Evaluación Ambiental (NEPA). La reunión pública se llevará a cabo en un formato informal y abierto. No habrá presentación formal. Se invita al público a visitar en cualquier momento durante las horas programadas para ver exposiciones, hacer preguntas, y proporcionar comentarios.

Necesidades especiales de comunicación o acomodo bajo la Ley de Americanos con Discapacidades (ADA, por sus siglas en inglés) pueden escribir á el administrador de programas Connecting Arkansas, 4701 Northshore Drive, North Little Rock, AR 72118, o llamar al teléfono 501-255-1519, o por correo electrónico Info@ConnectingArkansasProgram.com.

Si tienen necesidades comunicativas especiales, pueden contactar el sistema de Retransmisión de Arkansas al (Voz / TTY 711). Las solicitudes deben hacerse por lo menos 4 días antes de la reunión pública.

AVISO DEINDISCRIMINACION: El Departamento de Carreteras y Transporte del estado de Arkansas (AHTD, por sus siglas en inglés) cumple con todas las disposiciones de derechos civiles de los estatutos federales y autoridades relacionadas que prohíben la discriminación en programas y actividades que reciben asistencia financiera federal. Por lo tanto, el Departamento no discrimina en base a raza, sexo, color, edad, origen nacional, religión o discapacidad, en la admisión, el acceso y el tratamiento en los programas y las actividades del Departamento, así como en las prácticas de contratación o empleo del Departamento. Las quejas de presunta discriminación y consultas sobre la política antidiscriminatoria del Departamento se pueden dirigir a Joanna P. McFadden Jefe de Sección-EEO / DBE (Coordinador ADA/504/Título VI), PO Box 2261, Little Rock, AR 72203, (501) 569 - 2298, (Voz / TTY 711), o al correo electrónico: Joanna.Mcfadden@arkansashighways.com

Este aviso está disponible a través de la Coordinadora ADA/504/Título VI en letra grande, cinta de audio y en braille. AHTD Número de Trabajo CA0602 / ConnectingArkansasProgram.com

| Туре  | Business/Organization   | Location  | Contact | Notes |
|---|---|---|---------|-------|
| Attractions   | Argenta Community Theatre   | 405 Main St North Little Rock, AR   |         |       |
| Attractions   | Arkansas Arts Center  | 501 East 9th Street   |         |       |
| Attractions   | Arkansas Inland Maritime Museum   | 120 Riverfront Park Dr, North Little Rock, AR 72114   |         |       |
| Attractions   | Historic Arkanas Museum   | 200 E 3rd St, Little Rock, AR 72201   |         |       |
| Attractions   | Little Rock River Market  | 400 President Clinton Ave   |         |       |
| Attractions   | Museum of Discovery   | 500 President Clinton Ave #150, Little Rock, AR 72201   |         |       |
| Attractions   | William j Clinton Presidential Center and Park  | 1200 President Clinton Avenue, Little Rock, AR 72201  |         |       |
| Church  | Bethel AME Church NLR   | 600 N CEDAR NLR AR 72114  |         |       |
| Church  | Eight Street Baptist Church   | 821 Hickory St NLR AR 72114   |         |       |
| Church  | First Baptist Church  | 811 SA Jones NLR AR 72114   |         |       |
| Church  | First Baptist Church  | 2015 Main St NLR AR 72114   |         |       |
| Church  | First Pentecostal Church  | 1401 Calvary Road N Little Rock, AR   |         |       |
| Church  | Friendly Chapel   | 116 South Pine NLR AR 72114   |         |       |
| Church  | Full Counsel Metro Church   | 1700 Maple StreetNorth Little Rock, AR  |         |       |
| Church  | Greater Macedonia Baptist Church  | 600 E. 24th Street, LR, AR 72206  |         |       |
| Church  | Independent Baptist Church  | 822 Locust St NLR AR 72114  |         |       |
| Church  | King Solomon Baptist Church   | 1304 Pine St NLR AR 72114   |         |       |
| Church  | Morning Star Baptist Church   | 105 N Smothers St NLR AR 72114  |         |       |
| Church  | Mt Pleasant Baptist Church  | 2200 Willow St NLR AR 72114   |         |       |
| Church  | Samaritan Hill Baptist Church   | 1001 E 13th St NLR AR 72114   |         |       |
| Church  | St John Baptist Church  | 2501 Main St Little Rock AR 72206   |         |       |
| Church  | St. Edwards   |   |         |       |
|   | Ward Chapel A.M.E. Church   | 1301 Hanger Street, LR, AR 72202 - Deliver to Mary Williams at  |         |       |
| Church  |   | Shorter College (604 Locust ST, NLR)  |         |       |
| Community Center  | Boys & Girls Club of Centrl Ar  | 1616 W 3rd St, Little Rock, AR 72201  |         |       |
| Community Center  | Dunbar Community Center   | 1001 West 16th Street, Little Rock, AR 72202  |         |       |
| Community Center  | East Little Rock Community Center   | 2500 East 6th Street  |         |       |
| Community Center  | Little Rock Parks & Recreation  | 500 West Markham, Room 108, Little Rock, Arkansas 72201   |         |       |
| Community Center  | NLR Community Center  | 2700 Willow St, North Little Rock, Ark. 72114   |         |       |
| Community Center  | North Little Rock Boys & Girls  | 600 N Palm St, N Little Rock, AR 72114  |         |       |
| Community Center  | North Little Rock Boys and Girls Club   | 1212 Jim Wetherington Pl, N Little Rock, AR   |         |       |
| Community Center  | Sherman Park Recreation Center  | 624 North Beech Street, North Little Rock, AR 72114   |         |       |
| Gas Station   | 15 Gas stations along I-30  |   |         |       |
| Library   | Argenta Branch Library  | 420 Main St, NORTH LITTLE ROCK, AR 72114  |         |       |
| Library   | Central Arkansas Library System   | 120 River Market Ave, LITTLE ROCK, AR 72201   |         |       |
| Library   | Central Arkansas Library System: Main Library   | 100 S ROCK ST, LITTLE ROCK, AR 72201  |         |       |
| Library   | North Little Rock City Library  | 506 MAIN ST, NORTH LITTLE ROCK, AR 72114  |         |       |
| Library   | NORTH LITTLE ROCK CITY LIBRARY  | 2801 ORANGE ST, NORTH LITTLE ROCK, AR 72114   |         |       |
| Library   | William F. Laman Public Library - Main Branch   | 2801 Orange St, NORTH LITTLE ROCK, AR 72114   |         |       |
| Misc  | Arkansas College of Barbering   | 200 East Washington Av  |         |       |
| Misc  | North Little Rock City Hall   | 300 Main St   |         |       |
| Misc  | NAACP   | 2020 West 3rd Street, Suite 219, LR, AR 72205   |         |       |
| Misc  | Eastgate Terrace  | 622 E. 19th Street, NLR   |         |       |
| School  | Webster University  | 200 West Capitol Avenue   |         |       |
| School  | Pine St Family Development Center   | 900 E 19th Street North Little Rock,AR  |         |       |
| School  | Shorter College   | 604 Locust Street, NLR, AR 72114  |         |       |
| School  | UALR William H. Bowen School of Law   | 1201 McMath Ave Little Rock, AR   |         |       |
| School  | University of Arkansas at Pine Bluff-North Little Rock Center   | 1333 Main Street  |         |       |
| School  | William J Clinton Library/Clinton School of Public Service  | 1200 President Clinton Avenue, Little Rock, AR 72201  |         |       |
| Residence   | SOCO Leasing LLC  | 1201 N. Cypress St., North Little Rock, AR  |         |       |
| Residence   | 10th Street Warehouse   | 425 E. 10th St., North Little Rock, AR  |         |       |
| Residence   | Hope Rental Properties, LLC   | 901 N. Cypress St, North Little Rock, AR  |         |       |
| Residence   | Hope Rental Properties, LLC   | 903 N. Cypress St., North Little Rock, AR   |         |       |
| Residence   | Hope Rental Properties, LLC   | 905 N. Cypress St., North Little Rock, AR   |         |       |
| Residence   | Hope Rental Properties, LLC   | 907 N. Cypress St., North Little Rock, AR   |         |       |
| Residence   | Hope Rental Properties, LLC   | 909 N. Cypress St., North Little Rock, AR   |         |       |
| Residence   | Hope Rental Properties, LLC   | 911 N. Cypress St., North Little Rock, AR   |         |       |
| Residence   | Long Family Evoc Trust  | 614 President Clinton Ave., Little Rock, AR   |         |       |
| Residence   | Jacimore Lawrence Living Trust  | 620 President Clinton Ave., Little Rock, AR   |         |       |
| Residence   | Acxiom  | 601 E. 3rd St., Little Rock, AR   |         |       |
| Residence   | Little Rock Newspapers, Inc   | 806 E. 4th St., Little Rock, AR   |         |       |
| Residence   | Hasting Realty Co.  | 505 Rector St., Little Rock, AR   |         |       |
| Storage Building  | City of North Little Rock   | 620 Markham St./Ferry St. North Little Rock, AR   |         |       |
| Fuel Station  | Benny and Janie Magness   | 416 Broadway St. North Little Rock, AR  |         |       |
| Commercial  | 10th Street Warehouse   | 416 Broadway St. North Little Rock, AR 401 E. 10th St. North Little Rock, AR  |         |       |
|   |   | 1 Alltel Arena Way North Little Rock, AR  |         |       |
| Socurity Gata Harres  | Cedar Creek LLC   | 400 E. 13th St. North Little Rock, AR   |         |       |
| Security Gate House   |   | 400 E. ISHI SI. NOITH LITTE KOCK, AK  |         |       |
| Utility Facility  |   | E 10th St. North Little Book, AP  |         |       |
| Utility Facility<br>Billboard   | Vickie Matthews   | E. 10th St. North Little Rock, AR   |         |       |
| Utility Facility<br>Billboard<br>Commercial Building  | Vickie Matthews<br>Long Family Evoc Trust   | 614 E. Markham St. Little Rock, AR  |         |       |
| Utility Facility Billboard Commercial Building Billboard  | Vickie Matthews<br>Long Family Evoc Trust<br>SOCO Leasing LLC   | 614 E. Markham St. Little Rock, AR<br>1301 N. Cypress St. North Little Rock, AR   |         |       |
| Utility Facility Billboard Commercial Building Billboard Commercial Building  | Vickie Matthews Long Family Evoc Trust SOCO Leasing LLC Jacimore Lawrence Living Trust  | 614 E. Markham St. Little Rock, AR<br>1301 N. Cypress St. North Little Rock, AR<br>618 E. Markham St. Little Rock, AR   |         |       |
| Utility Facility Billboard Commercial Building Billboard Commercial Building ?  | Vickie Matthews Long Family Evoc Trust SOCO Leasing LLC Jacimore Lawrence Living Trust Industrial Realty Co.  | 614 E. Markham St. Little Rock, AR<br>1301 N. Cypress St. North Little Rock, AR<br>618 E. Markham St. Little Rock, AR<br>E. 4th St. Little Rock, AR   |         |       |
| Utility Facility Billboard Commercial Building Billboard Commercial Building ? Science/nature cente   | Vickie Matthews Long Family Evoc Trust SOCO Leasing LLC Jacimore Lawrence Living Trust Industrial Realty Co. r City of Little Rock  | 614 E. Markham St. Little Rock, AR 1301 N. Cypress St. North Little Rock, AR 618 E. Markham St. Little Rock, AR E. 4th St. Little Rock, AR 500 W. Markham St. Little Rock, AR   |         |       |
| Utility Facility Billboard Commercial Building Billboard Commercial Building ? Science/nature cente Billboard                               | Vickie Matthews Long Family Evoc Trust SOCO Leasing LLC Jacimore Lawrence Living Trust Industrial Realty Co. r City of Little Rock Jacimore Lawrence Living Trust   | 614 E. Markham St. Little Rock, AR 1301 N. Cypress St. North Little Rock, AR 618 E. Markham St. Little Rock, AR E. 4th St. Little Rock, AR 500 W. Markham St. Little Rock, AR 618 E. Markham St. Little Rock, AR  |         |       |
| Utility Facility Billboard Commercial Building Billboard Commercial Building ? Science/nature cente Billboard Billboard                     | Vickie Matthews Long Family Evoc Trust SOCO Leasing LLC Jacimore Lawrence Living Trust Industrial Realty Co. City of Little Rock Jacimore Lawrence Living Trust National Advertising Co.                    | 614 E. Markham St. Little Rock, AR 1301 N. Cypress St. North Little Rock, AR 618 E. Markham St. Little Rock, AR E. 4th St. Little Rock, AR 500 W. Markham St. Little Rock, AR 618 E. Markham St. Little Rock, AR Frontage Road and 29th St. Little Rock, AR                   |         |       |
| Utility Facility Billboard Commercial Building Billboard Commercial Building ? Science/nature cente Billboard Billboard Commercial Building | Vickie Matthews Long Family Evoc Trust SOCO Leasing LLC Jacimore Lawrence Living Trust Industrial Realty Co. City of Little Rock Jacimore Lawrence Living Trust National Advertising Co. Hasting Realty Co. | 614 E. Markham St. Little Rock, AR 1301 N. Cypress St. North Little Rock, AR 618 E. Markham St. Little Rock, AR E. 4th St. Little Rock, AR 500 W. Markham St. Little Rock, AR 618 E. Markham St. Little Rock, AR Frontage Road and 29th St. Little Rock, AR 501 E. Rector St. |         |       |
| Utility Facility Billboard Commercial Building Billboard Commercial Building ? Science/nature cente Billboard Billboard                     | Vickie Matthews Long Family Evoc Trust SOCO Leasing LLC Jacimore Lawrence Living Trust Industrial Realty Co. City of Little Rock Jacimore Lawrence Living Trust National Advertising Co.                    | 614 E. Markham St. Little Rock, AR 1301 N. Cypress St. North Little Rock, AR 618 E. Markham St. Little Rock, AR E. 4th St. Little Rock, AR 500 W. Markham St. Little Rock, AR 618 E. Markham St. Little Rock, AR Frontage Road and 29th St. Little Rock, AR                   |         |       |



#### TRANSPORTATION DEPARTMENT

Scott E. Bennett, P.E.

Director

Telephone: (501) 569-2000

Voice/TTY: 711





P.O. Box 2261 Little Rock, AR 72203-2261 Telefax: (501) 569-2400 www.ArkansasHighways.com

March 19, 2015

Erma Hendrix Board of Directors Ward 1, City of Little Rock 500 W. Markham St., Rm. 203 Little Rock, AR 72201

SUBJECT: Notice of I-30 and I-40 Public Meeting in Little Rock

AHTD Job No. CA0602

I-530-Hwy. 67 (Widening & Reconst.) (I-30 & I-40)

Interstate 30 Planning and Environmental Linkages Study

Pulaski County

Board of Directors Hendrix:

The Arkansas State Highway and Transportation Department will hold a public meeting in Little Rock to discuss and present transportation solutions for the Interstate 30 Planning and Environmental Linkages (PEL) study. The study area includes I-30 in Little Rock and North Little Rock from I-40 to I-530, including the Arkansas River Bridge, as well as I-40 from JFK Boulevard to Highway 67.

This meeting will present information on the evaluation and screening of the Reasonable Alternatives (that were presented at the public meeting on January 29, 2015) and the resulting PEL Recommendation(s). The PEL Recommendation(s) will be further refined during the NEPA process. The meeting will be held on Thursday, April 16, 2015 from 4 p.m. – 7 p.m. at the Horace Mann Arts and Science Magnet Middle School (Cafeteria), 1000 East Roosevelt Road, Little Rock.

This "open house" meeting is for the public to view maps and exhibits, ask questions, and provide input on the study. You are invited and encouraged to attend this meeting and offer your views concerning the project. Any publicity you might give this meeting is appreciated.

If you have any questions, please contact Ms. Keli Wyle, P.E., at (501) 569-2247, Keli.Wylie@ahtd.ar.gov or Mr. Earl Mott, P.E., Garver at (501) 537-3258, wemott@garverusa.com.

Sincerely,

Scott E. Bennett, P.E.

Director of Highways and Transportation

#### TRANSPORTATION DEPARTMENT

Scott E. Bennett, P.E.

Director

Telephone: (501) 569-2000

Voice/TTY: 711





P.O. Box 2261 Little Rock, AR 72203-2261 Telefax: (501) 569-2400 www.ArkansasHighways.com

March 19, 2015

Joan Adcock Board of Directors Ward 10, City of Little Rock 500 W. Markham St., Rm. 203 Little Rock, AR 72201

SUBJECT: Notice of I-30 and I-40 Public Meeting in Little Rock

AHTD Job No. CA0602

I-530-Hwy. 67 (Widening & Reconst.) (I-30 & I-40)

Interstate 30 Planning and Environmental Linkages Study

Pulaski County

Board of Directors Adcock:

The Arkansas State Highway and Transportation Department will hold a public meeting in Little Rock to discuss and present transportation solutions for the Interstate 30 Planning and Environmental Linkages (PEL) study. The study area includes I-30 in Little Rock and North Little Rock from I-40 to I-530, including the Arkansas River Bridge, as well as I-40 from JFK Boulevard to Highway 67.

This meeting will present information on the evaluation and screening of the Reasonable Alternatives (that were presented at the public meeting on January 29, 2015) and the resulting PEL Recommendation(s). The PEL Recommendation(s) will be further refined during the NEPA process. The meeting will be held on Thursday, April 16, 2015 from 4 p.m. – 7 p.m. at the Horace Mann Arts and Science Magnet Middle School (Cafeteria), 1000 East Roosevelt Road, Little Rock.

This "open house" meeting is for the public to view maps and exhibits, ask questions, and provide input on the study. You are invited and encouraged to attend this meeting and offer your views concerning the project. Any publicity you might give this meeting is appreciated.

If you have any questions, please contact Ms. Keli Wyle, P.E., at (501) 569-2247, Keli.Wylie@ahtd.ar.gov or Mr. Earl Mott, P.E., Garver at (501) 537-3258, wemott@garverusa.com.

Sincerely,

Scott E. Bennett, P.E.

Director of Highways and Transportation

#### TRANSPORTATION DEPARTMENT

Scott E. Bennett, P.E.

Director

Telephone: (501) 569-2000

Voice/TTY: 711





P.O. Box 2261 Little Rock, AR 72203-2261 Telefax: (501) 569-2400 www.ArkansasHighways.com

March 19, 2015

Joan Adcock
Board of Directors Ward 10, City of Little Rock
6808 Mabelvale Pike
Little Rock, AR 72209

SUBJECT: Notice of I-30 and I-40 Public Meeting in Little Rock

AHTD Job No. CA0602

I-530-Hwy. 67 (Widening & Reconst.) (I-30 & I-40)

Interstate 30 Planning and Environmental Linkages Study

Pulaski County

Board of Directors Adcock:

The Arkansas State Highway and Transportation Department will hold a public meeting in Little Rock to discuss and present transportation solutions for the Interstate 30 Planning and Environmental Linkages (PEL) study. The study area includes I-30 in Little Rock and North Little Rock from I-40 to I-530, including the Arkansas River Bridge, as well as I-40 from JFK Boulevard to Highway 67.

This meeting will present information on the evaluation and screening of the Reasonable Alternatives (that were presented at the public meeting on January 29, 2015) and the resulting PEL Recommendation(s). The PEL Recommendation(s) will be further refined during the NEPA process. The meeting will be held on Thursday, April 16, 2015 from 4 p.m. – 7 p.m. at the Horace Mann Arts and Science Magnet Middle School (Cafeteria), 1000 East Roosevelt Road, Little Rock.

This "open house" meeting is for the public to view maps and exhibits, ask questions, and provide input on the study. You are invited and encouraged to attend this meeting and offer your views concerning the project. Any publicity you might give this meeting is appreciated.

If you have any questions, please contact Ms. Keli Wyle, P.E., at (501) 569-2247, Keli.Wylie@ahtd.ar.gov or Mr. Earl Mott, P.E., Garver at (501) 537-3258, wemott@garverusa.com.

Sincerely,

Scott E. Bennett, P.E.

Director of Highways and Transportation

#### TRANSPORTATION DEPARTMENT

Scott E. Bennett, P.E.

Director

Telephone: (501) 569-2000

Voice/TTY: 711





P.O. Box 2261 Little Rock, AR 72203-2261 Telefax: (501) 569-2400 www.ArkansasHighways.com

March 19, 2015

Ken Richardson Board of Directors Ward 2, City of Little Rock 500 W. Markham St., Rm. 203 Little Rock, AR 72201

SUBJECT: Notice of I-30 and I-40 Public Meeting in Little Rock

AHTD Job No. CA0602

I-530-Hwy. 67 (Widening & Reconst.) (I-30 & I-40)
Interstate 30 Planning and Environmental Linkages Study

Pulaski County

Board of Directors Richardson:

The Arkansas State Highway and Transportation Department will hold a public meeting in Little Rock to discuss and present transportation solutions for the Interstate 30 Planning and Environmental Linkages (PEL) study. The study area includes I-30 in Little Rock and North Little Rock from I-40 to I-530, including the Arkansas River Bridge, as well as I-40 from JFK Boulevard to Highway 67.

This meeting will present information on the evaluation and screening of the Reasonable Alternatives (that were presented at the public meeting on January 29, 2015) and the resulting PEL Recommendation(s). The PEL Recommendation(s) will be further refined during the NEPA process. The meeting will be held on Thursday, April 16, 2015 from 4 p.m. – 7 p.m. at the Horace Mann Arts and Science Magnet Middle School (Cafeteria), 1000 East Roosevelt Road, Little Rock.

This "open house" meeting is for the public to view maps and exhibits, ask questions, and provide input on the study. You are invited and encouraged to attend this meeting and offer your views concerning the project. Any publicity you might give this meeting is appreciated.

If you have any questions, please contact Ms. Keli Wyle, P.E., at (501) 569-2247, Keli.Wylie@ahtd.ar.gov or Mr. Earl Mott, P.E., Garver at (501) 537-3258, wemott@garverusa.com.

Sincerely,

Scott E. Bennett, P.E.

Director of Highways and Transportation

#### TRANSPORTATION DEPARTMENT

Scott E. Bennett, P.E.

Director

Telephone: (501) 569-2000

Voice/TTY: 711





P.O. Box 2261 Little Rock, AR 72203-2261 Telefax: (501) 569-2400 www.ArkansasHighways.com

March 19, 2015

Kathy Webb Board of Directors Ward 3, City of Little Rock 500 W. Markham St., Rm. 203 Little Rock, AR 72201

SUBJECT: Notice of I-30 and I-40 Public Meeting in Little Rock

AHTD Job No. CA0602

I-530-Hwy. 67 (Widening & Reconst.) (I-30 & I-40)
Interstate 30 Planning and Environmental Linkages Study

Pulaski County

Board of Directors Webb:

The Arkansas State Highway and Transportation Department will hold a public meeting in Little Rock to discuss and present transportation solutions for the Interstate 30 Planning and Environmental Linkages (PEL) study. The study area includes I-30 in Little Rock and North Little Rock from I-40 to I-530, including the Arkansas River Bridge, as well as I-40 from JFK Boulevard to Highway 67.

This meeting will present information on the evaluation and screening of the Reasonable Alternatives (that were presented at the public meeting on January 29, 2015) and the resulting PEL Recommendation(s). The PEL Recommendation(s) will be further refined during the NEPA process. The meeting will be held on Thursday, April 16, 2015 from 4 p.m. – 7 p.m. at the Horace Mann Arts and Science Magnet Middle School (Cafeteria), 1000 East Roosevelt Road, Little Rock.

This "open house" meeting is for the public to view maps and exhibits, ask questions, and provide input on the study. You are invited and encouraged to attend this meeting and offer your views concerning the project. Any publicity you might give this meeting is appreciated.

If you have any questions, please contact Ms. Keli Wyle, P.E., at (501) 569-2247, Keli.Wylie@ahtd.ar.gov or Mr. Earl Mott, P.E., Garver at (501) 537-3258, wemott@garverusa.com.

Sincerely,

Scott E. Bennett, P.E.

Director of Highways and Transportation

#### TRANSPORTATION DEPARTMENT

Scott E. Bennett, P.E.

Director

Telephone: (501) 569-2000

Voice/TTY: 711





P.O. Box 2261 Little Rock, AR 72203-2261 Telefax: (501) 569-2400 www.ArkansasHighways.com

March 19, 2015

Brad Cazort
Board of Directors Ward 4, City of Little Rock
500 W. Markham St., Rm. 203
Little Rock, AR 72201

SUBJECT: Notice of I-30 and I-40 Public Meeting in Little Rock

AHTD Job No. CA0602

I-530-Hwy. 67 (Widening & Reconst.) (I-30 & I-40)
Interstate 30 Planning and Environmental Linkages Study

Pulaski County

**Board of Directors Cazort:** 

The Arkansas State Highway and Transportation Department will hold a public meeting in Little Rock to discuss and present transportation solutions for the Interstate 30 Planning and Environmental Linkages (PEL) study. The study area includes I-30 in Little Rock and North Little Rock from I-40 to I-530, including the Arkansas River Bridge, as well as I-40 from JFK Boulevard to Highway 67.

This meeting will present information on the evaluation and screening of the Reasonable Alternatives (that were presented at the public meeting on January 29, 2015) and the resulting PEL Recommendation(s). The PEL Recommendation(s) will be further refined during the NEPA process. The meeting will be held on Thursday, April 16, 2015 from 4 p.m. – 7 p.m. at the Horace Mann Arts and Science Magnet Middle School (Cafeteria), 1000 East Roosevelt Road, Little Rock.

This "open house" meeting is for the public to view maps and exhibits, ask questions, and provide input on the study. You are invited and encouraged to attend this meeting and offer your views concerning the project. Any publicity you might give this meeting is appreciated.

If you have any questions, please contact Ms. Keli Wyle, P.E., at (501) 569-2247, Keli.Wylie@ahtd.ar.gov or Mr. Earl Mott, P.E., Garver at (501) 537-3258, wemott@garverusa.com.

Sincerely,

Scott E. Bennett, P.E.

Director of Highways and Transportation

#### TRANSPORTATION DEPARTMENT

Scott E. Bennett, P.E.

Director

Telephone: (501) 569-2000

Voice/TTY: 711





P.O. Box 2261 Little Rock, AR 72203-2261 Telefax: (501) 569-2400 www.ArkansasHighways.com

March 19, 2015

Lance Hines
Board of Directors Ward 5, City of Little Rock
500 W. Markham St., Rm. 203
Little Rock, AR 72201

SUBJECT: Notice of I-30 and I-40 Public Meeting in Little Rock

AHTD Job No. CA0602

I-530-Hwy. 67 (Widening & Reconst.) (I-30 & I-40)
Interstate 30 Planning and Environmental Linkages Study

Pulaski County

Board of Directors Hines:

The Arkansas State Highway and Transportation Department will hold a public meeting in Little Rock to discuss and present transportation solutions for the Interstate 30 Planning and Environmental Linkages (PEL) study. The study area includes I-30 in Little Rock and North Little Rock from I-40 to I-530, including the Arkansas River Bridge, as well as I-40 from JFK Boulevard to Highway 67.

This meeting will present information on the evaluation and screening of the Reasonable Alternatives (that were presented at the public meeting on January 29, 2015) and the resulting PEL Recommendation(s). The PEL Recommendation(s) will be further refined during the NEPA process. The meeting will be held on Thursday, April 16, 2015 from 4 p.m. – 7 p.m. at the Horace Mann Arts and Science Magnet Middle School (Cafeteria), 1000 East Roosevelt Road, Little Rock.

This "open house" meeting is for the public to view maps and exhibits, ask questions, and provide input on the study. You are invited and encouraged to attend this meeting and offer your views concerning the project. Any publicity you might give this meeting is appreciated.

If you have any questions, please contact Ms. Keli Wyle, P.E., at (501) 569-2247, Keli.Wylie@ahtd.ar.gov or Mr. Earl Mott, P.E., Garver at (501) 537-3258, wemott@garverusa.com.

Sincerely,

Scott E. Bennett, P.E.

Director of Highways and Transportation

#### TRANSPORTATION DEPARTMENT

Scott E. Bennett, P.E.

Director

Telephone: (501) 569-2000

Voice/TTY: 711





P.O. Box 2261 Little Rock, AR 72203-2261 Telefax: (501) 569-2400 www.ArkansasHighways.com

March 19, 2015

Doris Wright
Board of Directors Ward 6, City of Little Rock
500 W. Markham St., Rm. 203
Little Rock, AR 72201

SUBJECT: Notice of I-30 and I-40 Public Meeting in Little Rock

AHTD Job No. CA0602

I-530-Hwy. 67 (Widening & Reconst.) (I-30 & I-40)

Interstate 30 Planning and Environmental Linkages Study

Pulaski County

Board of Directors Wright:

The Arkansas State Highway and Transportation Department will hold a public meeting in Little Rock to discuss and present transportation solutions for the Interstate 30 Planning and Environmental Linkages (PEL) study. The study area includes I-30 in Little Rock and North Little Rock from I-40 to I-530, including the Arkansas River Bridge, as well as I-40 from JFK Boulevard to Highway 67.

This meeting will present information on the evaluation and screening of the Reasonable Alternatives (that were presented at the public meeting on January 29, 2015) and the resulting PEL Recommendation(s). The PEL Recommendation(s) will be further refined during the NEPA process. The meeting will be held on Thursday, April 16, 2015 from 4 p.m. – 7 p.m. at the Horace Mann Arts and Science Magnet Middle School (Cafeteria), 1000 East Roosevelt Road, Little Rock.

This "open house" meeting is for the public to view maps and exhibits, ask questions, and provide input on the study. You are invited and encouraged to attend this meeting and offer your views concerning the project. Any publicity you might give this meeting is appreciated.

If you have any questions, please contact Ms. Keli Wyle, P.E., at (501) 569-2247, Keli.Wylie@ahtd.ar.gov or Mr. Earl Mott, P.E., Garver at (501) 537-3258, wemott@garverusa.com.

Sincerely,

Scott E. Bennett, P.E.

Director of Highways and Transportation

#### TRANSPORTATION DEPARTMENT

Scott E. Bennett, P.E.

Director

Telephone: (501) 569-2000

Voice/TTY: 711





P.O. Box 2261 Little Rock, AR 72203-2261 Telefax: (501) 569-2400 www.ArkansasHighways.com

March 19, 2015

Doris Wright
Board of Directors Ward 6, City of Little Rock
3705 Cobb Street
Little Rock, AR 72204

SUBJECT: Notice of I-30 and I-40 Public Meeting in Little Rock

AHTD Job No. CA0602

I-530-Hwy. 67 (Widening & Reconst.) (I-30 & I-40)

Interstate 30 Planning and Environmental Linkages Study

Pulaski County

Board of Directors Wright:

The Arkansas State Highway and Transportation Department will hold a public meeting in Little Rock to discuss and present transportation solutions for the Interstate 30 Planning and Environmental Linkages (PEL) study. The study area includes I-30 in Little Rock and North Little Rock from I-40 to I-530, including the Arkansas River Bridge, as well as I-40 from JFK Boulevard to Highway 67.

This meeting will present information on the evaluation and screening of the Reasonable Alternatives (that were presented at the public meeting on January 29, 2015) and the resulting PEL Recommendation(s). The PEL Recommendation(s) will be further refined during the NEPA process. The meeting will be held on Thursday, April 16, 2015 from 4 p.m. – 7 p.m. at the Horace Mann Arts and Science Magnet Middle School (Cafeteria), 1000 East Roosevelt Road, Little Rock.

This "open house" meeting is for the public to view maps and exhibits, ask questions, and provide input on the study. You are invited and encouraged to attend this meeting and offer your views concerning the project. Any publicity you might give this meeting is appreciated.

If you have any questions, please contact Ms. Keli Wyle, P.E., at (501) 569-2247, Keli.Wylie@ahtd.ar.gov or Mr. Earl Mott, P.E., Garver at (501) 537-3258, wemott@garverusa.com.

Sincerely,

Scott E. Bennett, P.E.

Director of Highways and Transportation

#### TRANSPORTATION DEPARTMENT

Scott E. Bennett, P.E.

Director

Telephone: (501) 569-2000

Voice/TTY: 711





P.O. Box 2261 Little Rock, AR 72203-2261 Telefax: (501) 569-2400 www.ArkansasHighways.com

March 19, 2015

B.J. (Brenda) Wyrick Board of Directors Ward 7, City of Little Rock 500 W. Markham St., Rm. 203 Little Rock, AR 72201

SUBJECT: Notice of I-30 and I-40 Public Meeting in Little Rock

AHTD Job No. CA0602

I-530-Hwy. 67 (Widening & Reconst.) (I-30 & I-40)

Interstate 30 Planning and Environmental Linkages Study

Pulaski County

Board of Directors Wyrick:

The Arkansas State Highway and Transportation Department will hold a public meeting in Little Rock to discuss and present transportation solutions for the Interstate 30 Planning and Environmental Linkages (PEL) study. The study area includes I-30 in Little Rock and North Little Rock from I-40 to I-530, including the Arkansas River Bridge, as well as I-40 from JFK Boulevard to Highway 67.

This meeting will present information on the evaluation and screening of the Reasonable Alternatives (that were presented at the public meeting on January 29, 2015) and the resulting PEL Recommendation(s). The PEL Recommendation(s) will be further refined during the NEPA process. The meeting will be held on Thursday, April 16, 2015 from 4 p.m. – 7 p.m. at the Horace Mann Arts and Science Magnet Middle School (Cafeteria), 1000 East Roosevelt Road, Little Rock.

This "open house" meeting is for the public to view maps and exhibits, ask questions, and provide input on the study. You are invited and encouraged to attend this meeting and offer your views concerning the project. Any publicity you might give this meeting is appreciated.

If you have any questions, please contact Ms. Keli Wyle, P.E., at (501) 569-2247, Keli.Wylie@ahtd.ar.gov or Mr. Earl Mott, P.E., Garver at (501) 537-3258, wemott@garverusa.com.

Sincerely,

Scott E. Bennett, P.E.

Director of Highways and Transportation

#### TRANSPORTATION DEPARTMENT

Scott E. Bennett, P.E.

Director

Telephone: (501) 569-2000

Voice/TTY: 711





P.O. Box 2261 Little Rock, AR 72203-2261 Telefax: (501) 569-2400 www.ArkansasHighways.com

March 19, 2015

Dr. Dean Kumpuris Board of Directors Ward 8, City of Little Rock 500 W. Markham St., Rm. 203 Little Rock, AR 72201

SUBJECT: Notice of I-30 and I-40 Public Meeting in Little Rock

AHTD Job No. CA0602

I-530-Hwy. 67 (Widening & Reconst.) (I-30 & I-40)

Interstate 30 Planning and Environmental Linkages Study

Pulaski County

#### Dr. Kumpuris:

The Arkansas State Highway and Transportation Department will hold a public meeting in Little Rock to discuss and present transportation solutions for the Interstate 30 Planning and Environmental Linkages (PEL) study. The study area includes I-30 in Little Rock and North Little Rock from I-40 to I-530, including the Arkansas River Bridge, as well as I-40 from JFK Boulevard to Highway 67.

This meeting will present information on the evaluation and screening of the Reasonable Alternatives (that were presented at the public meeting on January 29, 2015) and the resulting PEL Recommendation(s). The PEL Recommendation(s) will be further refined during the NEPA process. The meeting will be held on Thursday, April 16, 2015 from 4 p.m. – 7 p.m. at the Horace Mann Arts and Science Magnet Middle School (Cafeteria), 1000 East Roosevelt Road, Little Rock.

This "open house" meeting is for the public to view maps and exhibits, ask questions, and provide input on the study. You are invited and encouraged to attend this meeting and offer your views concerning the project. Any publicity you might give this meeting is appreciated.

If you have any questions, please contact Ms. Keli Wyle, P.E., at (501) 569-2247, Keli.Wylie@ahtd.ar.gov or Mr. Earl Mott, P.E., Garver at (501) 537-3258, wemott@garverusa.com.

Sincerely,

Scott E. Bennett, P.E.

Director of Highways and Transportation

#### TRANSPORTATION DEPARTMENT

Scott E. Bennett, P.E.

Director

Telephone: (501) 569-2000

Voice/TTY: 711





P.O. Box 2261 Little Rock, AR 72203-2261 Telefax: (501) 569-2400 www.ArkansasHighways.com

March 19, 2015

Dr. Dean Kumpuris
Board of Directors Ward 8, City of Little Rock
4 Bridgeview Lane
Little Rock, AR 72207

SUBJECT: Notice of I-30 and I-40 Public Meeting in Little Rock

AHTD Job No. CA0602

I-530-Hwy. 67 (Widening & Reconst.) (I-30 & I-40)

Interstate 30 Planning and Environmental Linkages Study

Pulaski County

#### Dr. Kumpuris:

The Arkansas State Highway and Transportation Department will hold a public meeting in Little Rock to discuss and present transportation solutions for the Interstate 30 Planning and Environmental Linkages (PEL) study. The study area includes I-30 in Little Rock and North Little Rock from I-40 to I-530, including the Arkansas River Bridge, as well as I-40 from JFK Boulevard to Highway 67.

This meeting will present information on the evaluation and screening of the Reasonable Alternatives (that were presented at the public meeting on January 29, 2015) and the resulting PEL Recommendation(s). The PEL Recommendation(s) will be further refined during the NEPA process. The meeting will be held on Thursday, April 16, 2015 from 4 p.m. – 7 p.m. at the Horace Mann Arts and Science Magnet Middle School (Cafeteria), 1000 East Roosevelt Road, Little Rock.

This "open house" meeting is for the public to view maps and exhibits, ask questions, and provide input on the study. You are invited and encouraged to attend this meeting and offer your views concerning the project. Any publicity you might give this meeting is appreciated.

If you have any questions, please contact Ms. Keli Wyle, P.E., at (501) 569-2247, Keli.Wylie@ahtd.ar.gov or Mr. Earl Mott, P.E., Garver at (501) 537-3258, wemott@garverusa.com.

Sincerely,

Scott E. Bennett, P.E.

Director of Highways and Transportation

#### TRANSPORTATION DEPARTMENT

Scott E. Bennett, P.E.

Director

Telephone: (501) 569-2000

Voice/TTY: 711





P.O. Box 2261 Little Rock, AR 72203-2261 Telefax: (501) 569-2400 www.ArkansasHighways.com

March 19, 2015

Gene Fortson Board of Directors Ward 9, City of Little Rock 500 W. Markham St., Rm. 203 Little Rock, AR 72201

SUBJECT: Notice of I-30 and I-40 Public Meeting in Little Rock

AHTD Job No. CA0602

I-530-Hwy. 67 (Widening & Reconst.) (I-30 & I-40)

Interstate 30 Planning and Environmental Linkages Study

Pulaski County

Board of Directors Fortson:

The Arkansas State Highway and Transportation Department will hold a public meeting in Little Rock to discuss and present transportation solutions for the Interstate 30 Planning and Environmental Linkages (PEL) study. The study area includes I-30 in Little Rock and North Little Rock from I-40 to I-530, including the Arkansas River Bridge, as well as I-40 from JFK Boulevard to Highway 67.

This meeting will present information on the evaluation and screening of the Reasonable Alternatives (that were presented at the public meeting on January 29, 2015) and the resulting PEL Recommendation(s). The PEL Recommendation(s) will be further refined during the NEPA process. The meeting will be held on Thursday, April 16, 2015 from 4 p.m. – 7 p.m. at the Horace Mann Arts and Science Magnet Middle School (Cafeteria), 1000 East Roosevelt Road, Little Rock.

This "open house" meeting is for the public to view maps and exhibits, ask questions, and provide input on the study. You are invited and encouraged to attend this meeting and offer your views concerning the project. Any publicity you might give this meeting is appreciated.

If you have any questions, please contact Ms. Keli Wyle, P.E., at (501) 569-2247, Keli.Wylie@ahtd.ar.gov or Mr. Earl Mott, P.E., Garver at (501) 537-3258, wemott@garverusa.com.

Sincerely,

Scott E. Bennett, P.E.

Director of Highways and Transportation

#### TRANSPORTATION DEPARTMENT

Scott E. Bennett, P.E.

Director

Telephone: (501) 569-2000

Voice/TTY: 711





P.O. Box 2261 Little Rock, AR 72203-2261 Telefax: (501) 569-2400 www.ArkansasHighways.com

March 19, 2015

Gene Fortson Board of Directors Ward 9, City of Little Rock 133 Hickory Creek Circle Little Rock, AR 72212

SUBJECT: Notice of I-30 and I-40 Public Meeting in Little Rock

AHTD Job No. CA0602

I-530-Hwy. 67 (Widening & Reconst.) (I-30 & I-40)

Interstate 30 Planning and Environmental Linkages Study

Pulaski County

Board of Directors Fortson:

The Arkansas State Highway and Transportation Department will hold a public meeting in Little Rock to discuss and present transportation solutions for the Interstate 30 Planning and Environmental Linkages (PEL) study. The study area includes I-30 in Little Rock and North Little Rock from I-40 to I-530, including the Arkansas River Bridge, as well as I-40 from JFK Boulevard to Highway 67.

This meeting will present information on the evaluation and screening of the Reasonable Alternatives (that were presented at the public meeting on January 29, 2015) and the resulting PEL Recommendation(s). The PEL Recommendation(s) will be further refined during the NEPA process. The meeting will be held on Thursday, April 16, 2015 from 4 p.m. – 7 p.m. at the Horace Mann Arts and Science Magnet Middle School (Cafeteria), 1000 East Roosevelt Road, Little Rock.

This "open house" meeting is for the public to view maps and exhibits, ask questions, and provide input on the study. You are invited and encouraged to attend this meeting and offer your views concerning the project. Any publicity you might give this meeting is appreciated.

If you have any questions, please contact Ms. Keli Wyle, P.E., at (501) 569-2247, Keli.Wylie@ahtd.ar.gov or Mr. Earl Mott, P.E., Garver at (501) 537-3258, wemott@garverusa.com.

Sincerely,

Scott E. Bennett, P.E.

Director of Highways and Transportation

#### TRANSPORTATION DEPARTMENT

Scott E. Bennett, P.E.

Director

Telephone: (501) 569-2000

Voice/TTY: 711





P.O. Box 2261 Little Rock, AR 72203-2261 Telefax: (501) 569-2400 www.ArkansasHighways.com

March 19, 2015

Mr. C. Jason Carter City Attorney, City of North Little Rock P.O. Box 5757 North Little Rock, AR 72119

SUBJECT: Notice of I-30 and I-40 Public Meeting in Little Rock

AHTD Job No. CA0602

I-530-Hwy. 67 (Widening & Reconst.) (I-30 & I-40)
Interstate 30 Planning and Environmental Linkages Study

Pulaski County

Mr. Carter:

The Arkansas State Highway and Transportation Department will hold a public meeting in Little Rock to discuss and present transportation solutions for the Interstate 30 Planning and Environmental Linkages (PEL) study. The study area includes I-30 in Little Rock and North Little Rock from I-40 to I-530, including the Arkansas River Bridge, as well as I-40 from JFK Boulevard to Highway 67.

This meeting will present information on the evaluation and screening of the Reasonable Alternatives (that were presented at the public meeting on January 29, 2015) and the resulting PEL Recommendation(s). The PEL Recommendation(s) will be further refined during the NEPA process. The meeting will be held on Thursday, April 16, 2015 from 4 p.m. – 7 p.m. at the Horace Mann Arts and Science Magnet Middle School (Cafeteria), 1000 East Roosevelt Road, Little Rock.

This "open house" meeting is for the public to view maps and exhibits, ask questions, and provide input on the study. You are invited and encouraged to attend this meeting and offer your views concerning the project. Any publicity you might give this meeting is appreciated.

If you have any questions, please contact Ms. Keli Wyle, P.E., at (501) 569-2247, Keli.Wylie@ahtd.ar.gov or Mr. Earl Mott, P.E., Garver at (501) 537-3258, wemott@garverusa.com.

Sincerely,

Scott E. Bennett, P.E.

Director of Highways and Transportation

#### TRANSPORTATION DEPARTMENT

Scott E. Bennett, P.E.

Director

Telephone: (501) 569-2000

Voice/TTY: 711





P.O. Box 2261 Little Rock, AR 72203-2261 Telefax: (501) 569-2400 www.ArkansasHighways.com

March 19, 2015

Ms. Susan Langley City Clerk, City of Little Rock 500 W. Markham St., Rm. 200 Little Rock, AR 72201

SUBJECT: Notice of I-30 and I-40 Public Meeting in Little Rock

AHTD Job No. CA0602

I-530-Hwy. 67 (Widening & Reconst.) (I-30 & I-40)

Interstate 30 Planning and Environmental Linkages Study

Pulaski County

Ms. Langley:

The Arkansas State Highway and Transportation Department will hold a public meeting in Little Rock to discuss and present transportation solutions for the Interstate 30 Planning and Environmental Linkages (PEL) study. The study area includes I-30 in Little Rock and North Little Rock from I-40 to I-530, including the Arkansas River Bridge, as well as I-40 from JFK Boulevard to Highway 67.

This meeting will present information on the evaluation and screening of the Reasonable Alternatives (that were presented at the public meeting on January 29, 2015) and the resulting PEL Recommendation(s). The PEL Recommendation(s) will be further refined during the NEPA process. The meeting will be held on Thursday, April 16, 2015 from 4 p.m. – 7 p.m. at the Horace Mann Arts and Science Magnet Middle School (Cafeteria), 1000 East Roosevelt Road, Little Rock.

This "open house" meeting is for the public to view maps and exhibits, ask questions, and provide input on the study. You are invited and encouraged to attend this meeting and offer your views concerning the project. Any publicity you might give this meeting is appreciated.

If you have any questions, please contact Ms. Keli Wyle, P.E., at (501) 569-2247, Keli.Wylie@ahtd.ar.gov or Mr. Earl Mott, P.E., Garver at (501) 537-3258, wemott@garverusa.com.

Sincerely,

Scott E. Bennett, P.E.

Director of Highways and Transportation

#### TRANSPORTATION DEPARTMENT

Scott E. Bennett, P.E.

Director

Telephone: (501) 569-2000

Voice/TTY: 711





P.O. Box 2261 Little Rock, AR 72203-2261 Telefax: (501) 569-2400 www.ArkansasHighways.com

March 19, 2015

Ms. Diane Whitbey
City Clerk, City of North Little Rock
300 Main St.
North Little Rock, AR 72119

SUBJECT: Notice of I-30 and I-40 Public Meeting in Little Rock

AHTD Job No. CA0602

I-530-Hwy. 67 (Widening & Reconst.) (I-30 & I-40)
Interstate 30 Planning and Environmental Linkages Study

Pulaski County

Ms. Whitbey:

The Arkansas State Highway and Transportation Department will hold a public meeting in Little Rock to discuss and present transportation solutions for the Interstate 30 Planning and Environmental Linkages (PEL) study. The study area includes I-30 in Little Rock and North Little Rock from I-40 to I-530, including the Arkansas River Bridge, as well as I-40 from JFK Boulevard to Highway 67.

This meeting will present information on the evaluation and screening of the Reasonable Alternatives (that were presented at the public meeting on January 29, 2015) and the resulting PEL Recommendation(s). The PEL Recommendation(s) will be further refined during the NEPA process. The meeting will be held on Thursday, April 16, 2015 from 4 p.m. – 7 p.m. at the Horace Mann Arts and Science Magnet Middle School (Cafeteria), 1000 East Roosevelt Road, Little Rock.

This "open house" meeting is for the public to view maps and exhibits, ask questions, and provide input on the study. You are invited and encouraged to attend this meeting and offer your views concerning the project. Any publicity you might give this meeting is appreciated.

If you have any questions, please contact Ms. Keli Wyle, P.E., at (501) 569-2247, Keli.Wylie@ahtd.ar.gov or Mr. Earl Mott, P.E., Garver at (501) 537-3258, wemott@garverusa.com.

Sincerely,

Scott E. Bennett, P.E.

Director of Highways and Transportation

#### TRANSPORTATION DEPARTMENT

Scott E. Bennett, P.E.

Director

Telephone: (501) 569-2000

Voice/TTY: 711





P.O. Box 2261 Little Rock, AR 72203-2261 Telefax: (501) 569-2400 www.ArkansasHighways.com

March 19, 2015

Mr. Mike Smith
City Engineer, City of North Little Rock
500 West 13th St.
North Little Rock, AR 72114

SUBJECT: Notice of I-30 and I-40 Public Meeting in Little Rock

AHTD Job No. CA0602

I-530-Hwy. 67 (Widening & Reconst.) (I-30 & I-40)
Interstate 30 Planning and Environmental Linkages Study

Pulaski County

Mr. Smith:

The Arkansas State Highway and Transportation Department will hold a public meeting in Little Rock to discuss and present transportation solutions for the Interstate 30 Planning and Environmental Linkages (PEL) study. The study area includes I-30 in Little Rock and North Little Rock from I-40 to I-530, including the Arkansas River Bridge, as well as I-40 from JFK Boulevard to Highway 67.

This meeting will present information on the evaluation and screening of the Reasonable Alternatives (that were presented at the public meeting on January 29, 2015) and the resulting PEL Recommendation(s). The PEL Recommendation(s) will be further refined during the NEPA process. The meeting will be held on Thursday, April 16, 2015 from 4 p.m. – 7 p.m. at the Horace Mann Arts and Science Magnet Middle School (Cafeteria), 1000 East Roosevelt Road, Little Rock.

This "open house" meeting is for the public to view maps and exhibits, ask questions, and provide input on the study. You are invited and encouraged to attend this meeting and offer your views concerning the project. Any publicity you might give this meeting is appreciated.

If you have any questions, please contact Ms. Keli Wyle, P.E., at (501) 569-2247, Keli.Wylie@ahtd.ar.gov or Mr. Earl Mott, P.E., Garver at (501) 537-3258, wemott@garverusa.com.

Sincerely,

Scott E. Bennett, P.E.

Director of Highways and Transportation

#### TRANSPORTATION DEPARTMENT

Scott E. Bennett, P.E.

Director

Telephone: (501) 569-2000

Voice/TTY: 711





P.O. Box 2261 Little Rock, AR 72203-2261 Telefax: (501) 569-2400 www.ArkansasHighways.com

March 19, 2015

Mr. Bruce Moore City Manager, City of Little Rock 500 W. Markham St., Rm. 203 Little Rock, AR 72201

SUBJECT: Notice of I-30 and I-40 Public Meeting in Little Rock

AHTD Job No. CA0602

I-530-Hwy. 67 (Widening & Reconst.) (I-30 & I-40)

Interstate 30 Planning and Environmental Linkages Study

Pulaski County

Mr. Moore:

The Arkansas State Highway and Transportation Department will hold a public meeting in Little Rock to discuss and present transportation solutions for the Interstate 30 Planning and Environmental Linkages (PEL) study. The study area includes I-30 in Little Rock and North Little Rock from I-40 to I-530, including the Arkansas River Bridge, as well as I-40 from JFK Boulevard to Highway 67.

This meeting will present information on the evaluation and screening of the Reasonable Alternatives (that were presented at the public meeting on January 29, 2015) and the resulting PEL Recommendation(s). The PEL Recommendation(s) will be further refined during the NEPA process. The meeting will be held on Thursday, April 16, 2015 from 4 p.m. – 7 p.m. at the Horace Mann Arts and Science Magnet Middle School (Cafeteria), 1000 East Roosevelt Road, Little Rock.

This "open house" meeting is for the public to view maps and exhibits, ask questions, and provide input on the study. You are invited and encouraged to attend this meeting and offer your views concerning the project. Any publicity you might give this meeting is appreciated.

If you have any questions, please contact Ms. Keli Wyle, P.E., at (501) 569-2247, Keli.Wylie@ahtd.ar.gov or Mr. Earl Mott, P.E., Garver at (501) 537-3258, wemott@garverusa.com.

Sincerely,

Scott E. Bennett, P.E.

Director of Highways and Transportation

#### TRANSPORTATION DEPARTMENT

Scott E. Bennett, P.E.

Director

Telephone: (501) 569-2000

Voice/TTY: 711





P.O. Box 2261 Little Rock, AR 72203-2261 Telefax: (501) 569-2400 www.ArkansasHighways.com

March 19, 2015

Mr. Mike Hood Civil Engineering Manager, City of Little Rock 701 W. Markham St. Little Rock, AR 72201

SUBJECT: Notice of I-30 and I-40 Public Meeting in Little Rock

AHTD Job No. CA0602

I-530-Hwy. 67 (Widening & Reconst.) (I-30 & I-40)

Interstate 30 Planning and Environmental Linkages Study

Pulaski County

Mr. Hood:

The Arkansas State Highway and Transportation Department will hold a public meeting in Little Rock to discuss and present transportation solutions for the Interstate 30 Planning and Environmental Linkages (PEL) study. The study area includes I-30 in Little Rock and North Little Rock from I-40 to I-530, including the Arkansas River Bridge, as well as I-40 from JFK Boulevard to Highway 67.

This meeting will present information on the evaluation and screening of the Reasonable Alternatives (that were presented at the public meeting on January 29, 2015) and the resulting PEL Recommendation(s). The PEL Recommendation(s) will be further refined during the NEPA process. The meeting will be held on Thursday, April 16, 2015 from 4 p.m. – 7 p.m. at the Horace Mann Arts and Science Magnet Middle School (Cafeteria), 1000 East Roosevelt Road, Little Rock.

This "open house" meeting is for the public to view maps and exhibits, ask questions, and provide input on the study. You are invited and encouraged to attend this meeting and offer your views concerning the project. Any publicity you might give this meeting is appreciated.

If you have any questions, please contact Ms. Keli Wyle, P.E., at (501) 569-2247, Keli.Wylie@ahtd.ar.gov or Mr. Earl Mott, P.E., Garver at (501) 537-3258, wemott@garverusa.com.

Sincerely,

Scott E. Bennett, P.E.

Director of Highways and Transportation

## TRANSPORTATION DEPARTMENT

Scott E. Bennett, P.E.

Director

Telephone: (501) 569-2000

Voice/TTY: 711





P.O. Box 2261 Little Rock, AR 72203-2261 Telefax: (501) 569-2400 www.ArkansasHighways.com

March 19, 2015

Debi Ross Council Member Ward 1 Position 1, City of North Little Rock 3521 Lakeshore Dr. North Little Rock, AR 72116

SUBJECT: Notice of I-30 and I-40 Public Meeting in Little Rock

AHTD Job No. CA0602

I-530-Hwy. 67 (Widening & Reconst.) (I-30 & I-40)

Interstate 30 Planning and Environmental Linkages Study

Pulaski County

#### Council Member Ross:

The Arkansas State Highway and Transportation Department will hold a public meeting in Little Rock to discuss and present transportation solutions for the Interstate 30 Planning and Environmental Linkages (PEL) study. The study area includes I-30 in Little Rock and North Little Rock from I-40 to I-530, including the Arkansas River Bridge, as well as I-40 from JFK Boulevard to Highway 67.

This meeting will present information on the evaluation and screening of the Reasonable Alternatives (that were presented at the public meeting on January 29, 2015) and the resulting PEL Recommendation(s). The PEL Recommendation(s) will be further refined during the NEPA process. The meeting will be held on Thursday, April 16, 2015 from 4 p.m. – 7 p.m. at the Horace Mann Arts and Science Magnet Middle School (Cafeteria), 1000 East Roosevelt Road, Little Rock.

This "open house" meeting is for the public to view maps and exhibits, ask questions, and provide input on the study. You are invited and encouraged to attend this meeting and offer your views concerning the project. Any publicity you might give this meeting is appreciated.

If you have any questions, please contact Ms. Keli Wyle, P.E., at (501) 569-2247, Keli.Wylie@ahtd.ar.gov or Mr. Earl Mott, P.E., Garver at (501) 537-3258, wemott@garverusa.com.

Sincerely,

Scott E. Bennett, P.E.

Director of Highways and Transportation

## TRANSPORTATION DEPARTMENT

Scott E. Bennett, P.E.

Director

Telephone: (501) 569-2000

Voice/TTY: 711





P.O. Box 2261 Little Rock, AR 72203-2261 Telefax: (501) 569-2400 www.ArkansasHighways.com

March 19, 2015

Beth White Council Member Ward 1 Position 2, City of North Little Rock 4021 Glenmere Rd. North Little Rock, AR 72116

SUBJECT: Notice of I-30 and I-40 Public Meeting in Little Rock

AHTD Job No. CA0602

I-530-Hwy. 67 (Widening & Reconst.) (I-30 & I-40)

Interstate 30 Planning and Environmental Linkages Study

Pulaski County

#### Council Member White:

The Arkansas State Highway and Transportation Department will hold a public meeting in Little Rock to discuss and present transportation solutions for the Interstate 30 Planning and Environmental Linkages (PEL) study. The study area includes I-30 in Little Rock and North Little Rock from I-40 to I-530, including the Arkansas River Bridge, as well as I-40 from JFK Boulevard to Highway 67.

This meeting will present information on the evaluation and screening of the Reasonable Alternatives (that were presented at the public meeting on January 29, 2015) and the resulting PEL Recommendation(s). The PEL Recommendation(s) will be further refined during the NEPA process. The meeting will be held on Thursday, April 16, 2015 from 4 p.m. – 7 p.m. at the Horace Mann Arts and Science Magnet Middle School (Cafeteria), 1000 East Roosevelt Road, Little Rock.

This "open house" meeting is for the public to view maps and exhibits, ask questions, and provide input on the study. You are invited and encouraged to attend this meeting and offer your views concerning the project. Any publicity you might give this meeting is appreciated.

If you have any questions, please contact Ms. Keli Wyle, P.E., at (501) 569-2247, Keli.Wylie@ahtd.ar.gov or Mr. Earl Mott, P.E., Garver at (501) 537-3258, wemott@garverusa.com.

Sincerely,

Scott E. Bennett, P.E.

Director of Highways and Transportation

## TRANSPORTATION DEPARTMENT

Scott E. Bennett, P.E.

Director

Telephone: (501) 569-2000

Voice/TTY: 711





P.O. Box 2261 Little Rock, AR 72203-2261 Telefax: (501) 569-2400 www.ArkansasHighways.com

March 19, 2015

Linda Robinson
Council Member Ward 2 Position 1, City of North Little Rock
5206 S. Woodland Dr.
North Little Rock, AR 72114

SUBJECT: Notice of I-30 and I-40 Public Meeting in Little Rock

AHTD Job No. CA0602

I-530-Hwy. 67 (Widening & Reconst.) (I-30 & I-40)

Interstate 30 Planning and Environmental Linkages Study

Pulaski County

#### Council Member Robinson:

The Arkansas State Highway and Transportation Department will hold a public meeting in Little Rock to discuss and present transportation solutions for the Interstate 30 Planning and Environmental Linkages (PEL) study. The study area includes I-30 in Little Rock and North Little Rock from I-40 to I-530, including the Arkansas River Bridge, as well as I-40 from JFK Boulevard to Highway 67.

This meeting will present information on the evaluation and screening of the Reasonable Alternatives (that were presented at the public meeting on January 29, 2015) and the resulting PEL Recommendation(s). The PEL Recommendation(s) will be further refined during the NEPA process. The meeting will be held on Thursday, April 16, 2015 from 4 p.m. – 7 p.m. at the Horace Mann Arts and Science Magnet Middle School (Cafeteria), 1000 East Roosevelt Road, Little Rock.

This "open house" meeting is for the public to view maps and exhibits, ask questions, and provide input on the study. You are invited and encouraged to attend this meeting and offer your views concerning the project. Any publicity you might give this meeting is appreciated.

If you have any questions, please contact Ms. Keli Wyle, P.E., at (501) 569-2247, Keli.Wylie@ahtd.ar.gov or Mr. Earl Mott, P.E., Garver at (501) 537-3258, wemott@garverusa.com.

Sincerely,

Scott E. Bennett, P.E.

Director of Highways and Transportation

## TRANSPORTATION DEPARTMENT

Scott E. Bennett, P.E.

Director

Telephone: (501) 569-2000

Voice/TTY: 711





P.O. Box 2261 Little Rock, AR 72203-2261 Telefax: (501) 569-2400 www.ArkansasHighways.com

March 19, 2015

Maurice Taylor Council Member Ward 2 Position 2, City of North Little Rock 4101 Rogers St. North Little Rock, AR 72117

SUBJECT: Notice of I-30 and I-40 Public Meeting in Little Rock

AHTD Job No. CA0602

I-530-Hwy. 67 (Widening & Reconst.) (I-30 & I-40)
Interstate 30 Planning and Environmental Linkages Study

Pulaski County

Council Member Taylor:

The Arkansas State Highway and Transportation Department will hold a public meeting in Little Rock to discuss and present transportation solutions for the Interstate 30 Planning and Environmental Linkages (PEL) study. The study area includes I-30 in Little Rock and North Little Rock from I-40 to I-530, including the Arkansas River Bridge, as well as I-40 from JFK Boulevard to Highway 67.

This meeting will present information on the evaluation and screening of the Reasonable Alternatives (that were presented at the public meeting on January 29, 2015) and the resulting PEL Recommendation(s). The PEL Recommendation(s) will be further refined during the NEPA process. The meeting will be held on Thursday, April 16, 2015 from 4 p.m. – 7 p.m. at the Horace Mann Arts and Science Magnet Middle School (Cafeteria), 1000 East Roosevelt Road, Little Rock.

This "open house" meeting is for the public to view maps and exhibits, ask questions, and provide input on the study. You are invited and encouraged to attend this meeting and offer your views concerning the project. Any publicity you might give this meeting is appreciated.

If you have any questions, please contact Ms. Keli Wyle, P.E., at (501) 569-2247, Keli.Wylie@ahtd.ar.gov or Mr. Earl Mott, P.E., Garver at (501) 537-3258, wemott@garverusa.com.

Sincerely,

Scott E. Bennett, P.E.

Director of Highways and Transportation

## TRANSPORTATION DEPARTMENT

Scott E. Bennett, P.E.

Director

Telephone: (501) 569-2000

Voice/TTY: 711





P.O. Box 2261 Little Rock, AR 72203-2261 Telefax: (501) 569-2400 www.ArkansasHighways.com

March 19, 2015

Steve Baxter
Council Member Ward 3 Position 1, City of North Little Rock
5510 Green Valley Ave.
North Little Rock, AR 72118

SUBJECT: Notice of I-30 and I-40 Public Meeting in Little Rock

AHTD Job No. CA0602

I-530-Hwy. 67 (Widening & Reconst.) (I-30 & I-40)

Interstate 30 Planning and Environmental Linkages Study

Pulaski County

#### Council Member Baxter:

The Arkansas State Highway and Transportation Department will hold a public meeting in Little Rock to discuss and present transportation solutions for the Interstate 30 Planning and Environmental Linkages (PEL) study. The study area includes I-30 in Little Rock and North Little Rock from I-40 to I-530, including the Arkansas River Bridge, as well as I-40 from JFK Boulevard to Highway 67.

This meeting will present information on the evaluation and screening of the Reasonable Alternatives (that were presented at the public meeting on January 29, 2015) and the resulting PEL Recommendation(s). The PEL Recommendation(s) will be further refined during the NEPA process. The meeting will be held on Thursday, April 16, 2015 from 4 p.m. – 7 p.m. at the Horace Mann Arts and Science Magnet Middle School (Cafeteria), 1000 East Roosevelt Road, Little Rock.

This "open house" meeting is for the public to view maps and exhibits, ask questions, and provide input on the study. You are invited and encouraged to attend this meeting and offer your views concerning the project. Any publicity you might give this meeting is appreciated.

If you have any questions, please contact Ms. Keli Wyle, P.E., at (501) 569-2247, Keli.Wylie@ahtd.ar.gov or Mr. Earl Mott, P.E., Garver at (501) 537-3258, wemott@garverusa.com.

Sincerely,

Scott E. Bennett, P.E.

Director of Highways and Transportation

## TRANSPORTATION DEPARTMENT

Scott E. Bennett, P.E.

Director

Telephone: (501) 569-2000

Voice/TTY: 711





P.O. Box 2261 Little Rock, AR 72203-2261 Telefax: (501) 569-2400 www.ArkansasHighways.com

March 19, 2015

Bruce Foutch Council Member Ward 3 Position 2, City of North Little Rock 10 Scenic Dr. North Little Rock, AR 72118

SUBJECT: Notice of I-30 and I-40 Public Meeting in Little Rock

AHTD Job No. CA0602

I-530-Hwy. 67 (Widening & Reconst.) (I-30 & I-40)

Interstate 30 Planning and Environmental Linkages Study

Pulaski County

#### Council Member Foutch:

The Arkansas State Highway and Transportation Department will hold a public meeting in Little Rock to discuss and present transportation solutions for the Interstate 30 Planning and Environmental Linkages (PEL) study. The study area includes I-30 in Little Rock and North Little Rock from I-40 to I-530, including the Arkansas River Bridge, as well as I-40 from JFK Boulevard to Highway 67.

This meeting will present information on the evaluation and screening of the Reasonable Alternatives (that were presented at the public meeting on January 29, 2015) and the resulting PEL Recommendation(s). The PEL Recommendation(s) will be further refined during the NEPA process. The meeting will be held on Thursday, April 16, 2015 from 4 p.m. – 7 p.m. at the Horace Mann Arts and Science Magnet Middle School (Cafeteria), 1000 East Roosevelt Road, Little Rock.

This "open house" meeting is for the public to view maps and exhibits, ask questions, and provide input on the study. You are invited and encouraged to attend this meeting and offer your views concerning the project. Any publicity you might give this meeting is appreciated.

If you have any questions, please contact Ms. Keli Wyle, P.E., at (501) 569-2247, Keli.Wylie@ahtd.ar.gov or Mr. Earl Mott, P.E., Garver at (501) 537-3258, wemott@garverusa.com.

Sincerely,

Scott E. Bennett, P.E.

Director of Highways and Transportation

## TRANSPORTATION DEPARTMENT

Scott E. Bennett, P.E.

Director

Telephone: (501) 569-2000

Voice/TTY: 711





P.O. Box 2261 Little Rock, AR 72203-2261 Telefax: (501) 569-2400 www.ArkansasHighways.com

March 19, 2015

Murry Witcher
Council Member Ward 4 Position 1, City of North Little Rock
47 Coronado Cir.
North Little Rock, AR 72116

SUBJECT: Notice of I-30 and I-40 Public Meeting in Little Rock

AHTD Job No. CA0602

I-530-Hwy. 67 (Widening & Reconst.) (I-30 & I-40)

Interstate 30 Planning and Environmental Linkages Study

Pulaski County

#### Council Member Witcher:

The Arkansas State Highway and Transportation Department will hold a public meeting in Little Rock to discuss and present transportation solutions for the Interstate 30 Planning and Environmental Linkages (PEL) study. The study area includes I-30 in Little Rock and North Little Rock from I-40 to I-530, including the Arkansas River Bridge, as well as I-40 from JFK Boulevard to Highway 67.

This meeting will present information on the evaluation and screening of the Reasonable Alternatives (that were presented at the public meeting on January 29, 2015) and the resulting PEL Recommendation(s). The PEL Recommendation(s) will be further refined during the NEPA process. The meeting will be held on Thursday, April 16, 2015 from 4 p.m. – 7 p.m. at the Horace Mann Arts and Science Magnet Middle School (Cafeteria), 1000 East Roosevelt Road, Little Rock.

This "open house" meeting is for the public to view maps and exhibits, ask questions, and provide input on the study. You are invited and encouraged to attend this meeting and offer your views concerning the project. Any publicity you might give this meeting is appreciated.

If you have any questions, please contact Ms. Keli Wyle, P.E., at (501) 569-2247, Keli.Wylie@ahtd.ar.gov or Mr. Earl Mott, P.E., Garver at (501) 537-3258, wemott@garverusa.com.

Sincerely,

Scott E. Bennett, P.E.

Director of Highways and Transportation

#### TRANSPORTATION DEPARTMENT

Scott E. Bennett, P.E.

Director

Telephone: (501) 569-2000

Voice/TTY: 711





P.O. Box 2261 Little Rock, AR 72203-2261 Telefax: (501) 569-2400 www.ArkansasHighways.com

March 19, 2015

Charlie Hight
Council Member Ward 4 Position 2, City of North Little Rock
1808 Mill Creek Cir.
North Little Rock, AR 72116

SUBJECT: Notice of I-30 and I-40 Public Meeting in Little Rock

AHTD Job No. CA0602

I-530-Hwy. 67 (Widening & Reconst.) (I-30 & I-40)

Interstate 30 Planning and Environmental Linkages Study

Pulaski County

#### Council Member Hight:

The Arkansas State Highway and Transportation Department will hold a public meeting in Little Rock to discuss and present transportation solutions for the Interstate 30 Planning and Environmental Linkages (PEL) study. The study area includes I-30 in Little Rock and North Little Rock from I-40 to I-530, including the Arkansas River Bridge, as well as I-40 from JFK Boulevard to Highway 67.

This meeting will present information on the evaluation and screening of the Reasonable Alternatives (that were presented at the public meeting on January 29, 2015) and the resulting PEL Recommendation(s). The PEL Recommendation(s) will be further refined during the NEPA process. The meeting will be held on Thursday, April 16, 2015 from 4 p.m. – 7 p.m. at the Horace Mann Arts and Science Magnet Middle School (Cafeteria), 1000 East Roosevelt Road, Little Rock.

This "open house" meeting is for the public to view maps and exhibits, ask questions, and provide input on the study. You are invited and encouraged to attend this meeting and offer your views concerning the project. Any publicity you might give this meeting is appreciated.

If you have any questions, please contact Ms. Keli Wyle, P.E., at (501) 569-2247, Keli.Wylie@ahtd.ar.gov or Mr. Earl Mott, P.E., Garver at (501) 537-3258, wemott@garverusa.com.

Sincerely,

Scott E. Bennett, P.E.

Director of Highways and Transportation

## TRANSPORTATION DEPARTMENT

Scott E. Bennett, P.E.

Director

Telephone: (501) 569-2000

Voice/TTY: 711





P.O. Box 2261 Little Rock, AR 72203-2261 Telefax: (501) 569-2400 www.ArkansasHighways.com

March 19, 2015

Mrs. Janet Troutman Ward County Assessor, Pulaski County 201 S. Broadway, Suite 310 Little Rock, AR 72201

SUBJECT: Notice of I-30 and I-40 Public Meeting in Little Rock

AHTD Job No. CA0602

I-530-Hwy. 67 (Widening & Reconst.) (I-30 & I-40)
Interstate 30 Planning and Environmental Linkages Study

Pulaski County

Mrs. Troutman Ward:

The Arkansas State Highway and Transportation Department will hold a public meeting in Little Rock to discuss and present transportation solutions for the Interstate 30 Planning and Environmental Linkages (PEL) study. The study area includes I-30 in Little Rock and North Little Rock from I-40 to I-530, including the Arkansas River Bridge, as well as I-40 from JFK Boulevard to Highway 67.

This meeting will present information on the evaluation and screening of the Reasonable Alternatives (that were presented at the public meeting on January 29, 2015) and the resulting PEL Recommendation(s). The PEL Recommendation(s) will be further refined during the NEPA process. The meeting will be held on Thursday, April 16, 2015 from 4 p.m. – 7 p.m. at the Horace Mann Arts and Science Magnet Middle School (Cafeteria), 1000 East Roosevelt Road, Little Rock.

This "open house" meeting is for the public to view maps and exhibits, ask questions, and provide input on the study. You are invited and encouraged to attend this meeting and offer your views concerning the project. Any publicity you might give this meeting is appreciated.

If you have any questions, please contact Ms. Keli Wyle, P.E., at (501) 569-2247, Keli.Wylie@ahtd.ar.gov or Mr. Earl Mott, P.E., Garver at (501) 537-3258, wemott@garverusa.com.

Sincerely,

Scott E. Bennett, P.E.

Director of Highways and Transportation

## TRANSPORTATION DEPARTMENT

Scott E. Bennett, P.E.

Director

Telephone: (501) 569-2000

Voice/TTY: 711





P.O. Box 2261 Little Rock, AR 72203-2261 Telefax: (501) 569-2400 www.ArkansasHighways.com

March 19, 2015

Mr. Larry E. Crane County Clerk, Pulaski County 201 S. Broadway St., Ste. 100 Little Rock, AR 72203

SUBJECT: Notice of I-30 and I-40 Public Meeting in Little Rock

AHTD Job No. CA0602

I-530-Hwy. 67 (Widening & Reconst.) (I-30 & I-40)
Interstate 30 Planning and Environmental Linkages Study

Pulaski County

Mr. Crane:

The Arkansas State Highway and Transportation Department will hold a public meeting in Little Rock to discuss and present transportation solutions for the Interstate 30 Planning and Environmental Linkages (PEL) study. The study area includes I-30 in Little Rock and North Little Rock from I-40 to I-530, including the Arkansas River Bridge, as well as I-40 from JFK Boulevard to Highway 67.

This meeting will present information on the evaluation and screening of the Reasonable Alternatives (that were presented at the public meeting on January 29, 2015) and the resulting PEL Recommendation(s). The PEL Recommendation(s) will be further refined during the NEPA process. The meeting will be held on Thursday, April 16, 2015 from 4 p.m. – 7 p.m. at the Horace Mann Arts and Science Magnet Middle School (Cafeteria), 1000 East Roosevelt Road, Little Rock.

This "open house" meeting is for the public to view maps and exhibits, ask questions, and provide input on the study. You are invited and encouraged to attend this meeting and offer your views concerning the project. Any publicity you might give this meeting is appreciated.

If you have any questions, please contact Ms. Keli Wyle, P.E., at (501) 569-2247, Keli.Wylie@ahtd.ar.gov or Mr. Earl Mott, P.E., Garver at (501) 537-3258, wemott@garverusa.com.

Sincerely,

Scott E. Bennett, P.E.

Director of Highways and Transportation

## TRANSPORTATION DEPARTMENT

Scott E. Bennett, P.E.

Director

Telephone: (501) 569-2000

Voice/TTY: 711





P.O. Box 2261 Little Rock, AR 72203-2261 Telefax: (501) 569-2400 www.ArkansasHighways.com

March 19, 2015

Judge Barry Hyde Pulaski County 201 S. Broadway, Suite 310 Little Rock, AR 72201

SUBJECT: Notice of I-30 and I-40 Public Meeting in Little Rock

AHTD Job No. CA0602

I-530-Hwy. 67 (Widening & Reconst.) (I-30 & I-40)
Interstate 30 Planning and Environmental Linkages Study

Pulaski County

Judge Hyde:

The Arkansas State Highway and Transportation Department will hold a public meeting in Little Rock to discuss and present transportation solutions for the Interstate 30 Planning and Environmental Linkages (PEL) study. The study area includes I-30 in Little Rock and North Little Rock from I-40 to I-530, including the Arkansas River Bridge, as well as I-40 from JFK Boulevard to Highway 67.

This meeting will present information on the evaluation and screening of the Reasonable Alternatives (that were presented at the public meeting on January 29, 2015) and the resulting PEL Recommendation(s). The PEL Recommendation(s) will be further refined during the NEPA process. The meeting will be held on Thursday, April 16, 2015 from 4 p.m. – 7 p.m. at the Horace Mann Arts and Science Magnet Middle School (Cafeteria), 1000 East Roosevelt Road, Little Rock.

This "open house" meeting is for the public to view maps and exhibits, ask questions, and provide input on the study. You are invited and encouraged to attend this meeting and offer your views concerning the project. Any publicity you might give this meeting is appreciated.

If you have any questions, please contact Ms. Keli Wyle, P.E., at (501) 569-2247, Keli.Wylie@ahtd.ar.gov or Mr. Earl Mott, P.E., Garver at (501) 537-3258, wemott@garverusa.com.

Sincerely,

Scott E. Bennett, P.E.

Director of Highways and Transportation

## TRANSPORTATION DEPARTMENT

Scott E. Bennett, P.E.

Director

Telephone: (501) 569-2000

Voice/TTY: 711





P.O. Box 2261 Little Rock, AR 72203-2261 Telefax: (501) 569-2400 www.ArkansasHighways.com

March 19, 2015

Ms. Karen Scott
Director of Finance, City of North Little Rock
120 Main St.
North Little Rock, AR 72114

SUBJECT: Notice of I-30 and I-40 Public Meeting in Little Rock

AHTD Job No. CA0602

I-530-Hwy. 67 (Widening & Reconst.) (I-30 & I-40)
Interstate 30 Planning and Environmental Linkages Study

Pulaski County

Ms. Scott:

The Arkansas State Highway and Transportation Department will hold a public meeting in Little Rock to discuss and present transportation solutions for the Interstate 30 Planning and Environmental Linkages (PEL) study. The study area includes I-30 in Little Rock and North Little Rock from I-40 to I-530, including the Arkansas River Bridge, as well as I-40 from JFK Boulevard to Highway 67.

This meeting will present information on the evaluation and screening of the Reasonable Alternatives (that were presented at the public meeting on January 29, 2015) and the resulting PEL Recommendation(s). The PEL Recommendation(s) will be further refined during the NEPA process. The meeting will be held on Thursday, April 16, 2015 from 4 p.m. – 7 p.m. at the Horace Mann Arts and Science Magnet Middle School (Cafeteria), 1000 East Roosevelt Road, Little Rock.

This "open house" meeting is for the public to view maps and exhibits, ask questions, and provide input on the study. You are invited and encouraged to attend this meeting and offer your views concerning the project. Any publicity you might give this meeting is appreciated.

If you have any questions, please contact Ms. Keli Wyle, P.E., at (501) 569-2247, Keli.Wylie@ahtd.ar.gov or Mr. Earl Mott, P.E., Garver at (501) 537-3258, wemott@garverusa.com.

Sincerely,

Scott E. Bennett, P.E.

Director of Highways and Transportation

## TRANSPORTATION DEPARTMENT

Scott E. Bennett, P.E.

Director

Telephone: (501) 569-2000

Voice/TTY: 711





P.O. Box 2261 Little Rock, AR 72203-2261 Telefax: (501) 569-2400 www.ArkansasHighways.com

March 19, 2015

Chief Robert Mauldin
City of North Little Rock
723 N. Maple Dr.
North Little Rock, AR 72114

SUBJECT: Notice of I-30 and I-40 Public Meeting in Little Rock

AHTD Job No. CA0602

I-530-Hwy. 67 (Widening & Reconst.) (I-30 & I-40)
Interstate 30 Planning and Environmental Linkages Study

Pulaski County

#### Chief Mauldin:

The Arkansas State Highway and Transportation Department will hold a public meeting in Little Rock to discuss and present transportation solutions for the Interstate 30 Planning and Environmental Linkages (PEL) study. The study area includes I-30 in Little Rock and North Little Rock from I-40 to I-530, including the Arkansas River Bridge, as well as I-40 from JFK Boulevard to Highway 67.

This meeting will present information on the evaluation and screening of the Reasonable Alternatives (that were presented at the public meeting on January 29, 2015) and the resulting PEL Recommendation(s). The PEL Recommendation(s) will be further refined during the NEPA process. The meeting will be held on Thursday, April 16, 2015 from 4 p.m. – 7 p.m. at the Horace Mann Arts and Science Magnet Middle School (Cafeteria), 1000 East Roosevelt Road, Little Rock.

This "open house" meeting is for the public to view maps and exhibits, ask questions, and provide input on the study. You are invited and encouraged to attend this meeting and offer your views concerning the project. Any publicity you might give this meeting is appreciated.

If you have any questions, please contact Ms. Keli Wyle, P.E., at (501) 569-2247, Keli.Wylie@ahtd.ar.gov or Mr. Earl Mott, P.E., Garver at (501) 537-3258, wemott@garverusa.com.

Sincerely,

Scott E. Bennett, P.E.

Director of Highways and Transportation

## TRANSPORTATION DEPARTMENT

Scott E. Bennett, P.E.

Director

Telephone: (501) 569-2000

Voice/TTY: 711





P.O. Box 2261 Little Rock, AR 72203-2261 Telefax: (501) 569-2400 www.ArkansasHighways.com

March 19, 2015

Chief Gregory Summers City of Little Rock 624 S. Chester St. Little Rock, AR 72201

SUBJECT: Notice of I-30 and I-40 Public Meeting in Little Rock

AHTD Job No. CA0602

I-530-Hwy. 67 (Widening & Reconst.) (I-30 & I-40)
Interstate 30 Planning and Environmental Linkages Study

Pulaski County

#### Chief Summers:

The Arkansas State Highway and Transportation Department will hold a public meeting in Little Rock to discuss and present transportation solutions for the Interstate 30 Planning and Environmental Linkages (PEL) study. The study area includes I-30 in Little Rock and North Little Rock from I-40 to I-530, including the Arkansas River Bridge, as well as I-40 from JFK Boulevard to Highway 67.

This meeting will present information on the evaluation and screening of the Reasonable Alternatives (that were presented at the public meeting on January 29, 2015) and the resulting PEL Recommendation(s). The PEL Recommendation(s) will be further refined during the NEPA process. The meeting will be held on Thursday, April 16, 2015 from 4 p.m. – 7 p.m. at the Horace Mann Arts and Science Magnet Middle School (Cafeteria), 1000 East Roosevelt Road, Little Rock.

This "open house" meeting is for the public to view maps and exhibits, ask questions, and provide input on the study. You are invited and encouraged to attend this meeting and offer your views concerning the project. Any publicity you might give this meeting is appreciated.

If you have any questions, please contact Ms. Keli Wyle, P.E., at (501) 569-2247, Keli.Wylie@ahtd.ar.gov or Mr. Earl Mott, P.E., Garver at (501) 537-3258, wemott@garverusa.com.

Sincerely,

Scott E. Bennett, P.E.

Director of Highways and Transportation

## TRANSPORTATION DEPARTMENT

Scott E. Bennett, P.E.

Director

Telephone: (501) 569-2000

Voice/TTY: 711





P.O. Box 2261 Little Rock, AR 72203-2261 Telefax: (501) 569-2400 www.ArkansasHighways.com

March 19, 2015

Governor Asa Hutchison State of Arkansas State Capitol, Ste. 250 Little Rock, AR 72201

SUBJECT: Notice of I-30 and I-40 Public Meeting in Little Rock

AHTD Job No. CA0602

I-530-Hwy. 67 (Widening & Reconst.) (I-30 & I-40)

Interstate 30 Planning and Environmental Linkages Study

Pulaski County

#### Governor Hutchison:

The Arkansas State Highway and Transportation Department will hold a public meeting in Little Rock to discuss and present transportation solutions for the Interstate 30 Planning and Environmental Linkages (PEL) study. The study area includes I-30 in Little Rock and North Little Rock from I-40 to I-530, including the Arkansas River Bridge, as well as I-40 from JFK Boulevard to Highway 67.

This meeting will present information on the evaluation and screening of the Reasonable Alternatives (that were presented at the public meeting on January 29, 2015) and the resulting PEL Recommendation(s). The PEL Recommendation(s) will be further refined during the NEPA process. The meeting will be held on Thursday, April 16, 2015 from 4 p.m. – 7 p.m. at the Horace Mann Arts and Science Magnet Middle School (Cafeteria), 1000 East Roosevelt Road, Little Rock.

This "open house" meeting is for the public to view maps and exhibits, ask questions, and provide input on the study. You are invited and encouraged to attend this meeting and offer your views concerning the project. Any publicity you might give this meeting is appreciated.

If you have any questions, please contact Ms. Keli Wyle, P.E., at (501) 569-2247, Keli.Wylie@ahtd.ar.gov or Mr. Earl Mott, P.E., Garver at (501) 537-3258, wemott@garverusa.com.

Sincerely,

Scott E. Bennett, P.E.

Director of Highways and Transportation

## TRANSPORTATION DEPARTMENT

Scott E. Bennett, P.E.

Director

Telephone: (501) 569-2000

Voice/TTY: 711





P.O. Box 2261 Little Rock, AR 72203-2261 Telefax: (501) 569-2400 www.ArkansasHighways.com

March 19, 2015

Mayor Mark Stodola City of Little Rock 500 W. Markham St. Little Rock, AR 72201

SUBJECT: Notice of I-30 and I-40 Public Meeting in Little Rock

AHTD Job No. CA0602

I-530-Hwy. 67 (Widening & Reconst.) (I-30 & I-40)

Interstate 30 Planning and Environmental Linkages Study

Pulaski County

#### Mayor Stodola:

The Arkansas State Highway and Transportation Department will hold a public meeting in Little Rock to discuss and present transportation solutions for the Interstate 30 Planning and Environmental Linkages (PEL) study. The study area includes I-30 in Little Rock and North Little Rock from I-40 to I-530, including the Arkansas River Bridge, as well as I-40 from JFK Boulevard to Highway 67.

This meeting will present information on the evaluation and screening of the Reasonable Alternatives (that were presented at the public meeting on January 29, 2015) and the resulting PEL Recommendation(s). The PEL Recommendation(s) will be further refined during the NEPA process. The meeting will be held on Thursday, April 16, 2015 from 4 p.m. – 7 p.m. at the Horace Mann Arts and Science Magnet Middle School (Cafeteria), 1000 East Roosevelt Road, Little Rock.

This "open house" meeting is for the public to view maps and exhibits, ask questions, and provide input on the study. You are invited and encouraged to attend this meeting and offer your views concerning the project. Any publicity you might give this meeting is appreciated.

If you have any questions, please contact Ms. Keli Wyle, P.E., at (501) 569-2247, Keli.Wylie@ahtd.ar.gov or Mr. Earl Mott, P.E., Garver at (501) 537-3258, wemott@garverusa.com.

Sincerely,

Scott E. Bennett, P.E.

Director of Highways and Transportation

## TRANSPORTATION DEPARTMENT

Scott E. Bennett, P.E.

Director

Telephone: (501) 569-2000

Voice/TTY: 711





P.O. Box 2261 Little Rock, AR 72203-2261 Telefax: (501) 569-2400 www.ArkansasHighways.com

March 19, 2015

Mayor Joe Smith
City of North Little Rock
300 N. Main St.
North Little Rock, AR 72119

SUBJECT: Notice of I-30 and I-40 Public Meeting in Little Rock

AHTD Job No. CA0602

I-530-Hwy. 67 (Widening & Reconst.) (I-30 & I-40)
Interstate 30 Planning and Environmental Linkages Study

Pulaski County

Mayor Smith:

The Arkansas State Highway and Transportation Department will hold a public meeting in Little Rock to discuss and present transportation solutions for the Interstate 30 Planning and Environmental Linkages (PEL) study. The study area includes I-30 in Little Rock and North Little Rock from I-40 to I-530, including the Arkansas River Bridge, as well as I-40 from JFK Boulevard to Highway 67.

This meeting will present information on the evaluation and screening of the Reasonable Alternatives (that were presented at the public meeting on January 29, 2015) and the resulting PEL Recommendation(s). The PEL Recommendation(s) will be further refined during the NEPA process. The meeting will be held on Thursday, April 16, 2015 from 4 p.m. – 7 p.m. at the Horace Mann Arts and Science Magnet Middle School (Cafeteria), 1000 East Roosevelt Road, Little Rock.

This "open house" meeting is for the public to view maps and exhibits, ask questions, and provide input on the study. You are invited and encouraged to attend this meeting and offer your views concerning the project. Any publicity you might give this meeting is appreciated.

If you have any questions, please contact Ms. Keli Wyle, P.E., at (501) 569-2247, Keli.Wylie@ahtd.ar.gov or Mr. Earl Mott, P.E., Garver at (501) 537-3258, wemott@garverusa.com.

Sincerely,

Scott E. Bennett, P.E.

Director of Highways and Transportation

## TRANSPORTATION DEPARTMENT

Scott E. Bennett, P.E.

Director

Telephone: (501) 569-2000

Voice/TTY: 711





P.O. Box 2261 Little Rock, AR 72203-2261 Telefax: (501) 569-2400 www.ArkansasHighways.com

March 19, 2015

Mr. Bob Rhoads
Parks and Recreation Director, City of North Little Rock
2700 Willow St.
North Little Rock, AR 72114

SUBJECT: Notice of I-30 and I-40 Public Meeting in Little Rock

AHTD Job No. CA0602

I-530-Hwy. 67 (Widening & Reconst.) (I-30 & I-40)

Interstate 30 Planning and Environmental Linkages Study

Pulaski County

Mr. Rhoads:

The Arkansas State Highway and Transportation Department will hold a public meeting in Little Rock to discuss and present transportation solutions for the Interstate 30 Planning and Environmental Linkages (PEL) study. The study area includes I-30 in Little Rock and North Little Rock from I-40 to I-530, including the Arkansas River Bridge, as well as I-40 from JFK Boulevard to Highway 67.

This meeting will present information on the evaluation and screening of the Reasonable Alternatives (that were presented at the public meeting on January 29, 2015) and the resulting PEL Recommendation(s). The PEL Recommendation(s) will be further refined during the NEPA process. The meeting will be held on Thursday, April 16, 2015 from 4 p.m. – 7 p.m. at the Horace Mann Arts and Science Magnet Middle School (Cafeteria), 1000 East Roosevelt Road, Little Rock.

This "open house" meeting is for the public to view maps and exhibits, ask questions, and provide input on the study. You are invited and encouraged to attend this meeting and offer your views concerning the project. Any publicity you might give this meeting is appreciated.

If you have any questions, please contact Ms. Keli Wyle, P.E., at (501) 569-2247, Keli.Wylie@ahtd.ar.gov or Mr. Earl Mott, P.E., Garver at (501) 537-3258, wemott@garverusa.com.

Sincerely,

Scott E. Bennett, P.E.

Director of Highways and Transportation

## TRANSPORTATION DEPARTMENT

Scott E. Bennett, P.E.

Director

Telephone: (501) 569-2000

Voice/TTY: 711





P.O. Box 2261 Little Rock, AR 72203-2261 Telefax: (501) 569-2400 www.ArkansasHighways.com

March 19, 2015

Mr. Truman Tolefree
Parks and Recreation Director, City of Little Rock
500 W. Markham St., Rm. 108
Little Rock, AR 72201

SUBJECT: Notice of I-30 and I-40 Public Meeting in Little Rock

AHTD Job No. CA0602

I-530-Hwy. 67 (Widening & Reconst.) (I-30 & I-40)

Interstate 30 Planning and Environmental Linkages Study

Pulaski County

Mr. Tolefree:

The Arkansas State Highway and Transportation Department will hold a public meeting in Little Rock to discuss and present transportation solutions for the Interstate 30 Planning and Environmental Linkages (PEL) study. The study area includes I-30 in Little Rock and North Little Rock from I-40 to I-530, including the Arkansas River Bridge, as well as I-40 from JFK Boulevard to Highway 67.

This meeting will present information on the evaluation and screening of the Reasonable Alternatives (that were presented at the public meeting on January 29, 2015) and the resulting PEL Recommendation(s). The PEL Recommendation(s) will be further refined during the NEPA process. The meeting will be held on Thursday, April 16, 2015 from 4 p.m. – 7 p.m. at the Horace Mann Arts and Science Magnet Middle School (Cafeteria), 1000 East Roosevelt Road, Little Rock.

This "open house" meeting is for the public to view maps and exhibits, ask questions, and provide input on the study. You are invited and encouraged to attend this meeting and offer your views concerning the project. Any publicity you might give this meeting is appreciated.

If you have any questions, please contact Ms. Keli Wyle, P.E., at (501) 569-2247, Keli.Wylie@ahtd.ar.gov or Mr. Earl Mott, P.E., Garver at (501) 537-3258, wemott@garverusa.com.

Sincerely,

Scott E. Bennett, P.E.

Director of Highways and Transportation

## TRANSPORTATION DEPARTMENT

Scott E. Bennett, P.E.

Director

Telephone: (501) 569-2000

Voice/TTY: 711





P.O. Box 2261 Little Rock, AR 72203-2261 Telefax: (501) 569-2400 www.ArkansasHighways.com

March 19, 2015

Chief Mike Davis Bradley
City of North Little Rock
2525 N. Main St.
North Little Rock, AR 72115

SUBJECT: Notice of I-30 and I-40 Public Meeting in Little Rock

AHTD Job No. CA0602

I-530-Hwy. 67 (Widening & Reconst.) (I-30 & I-40)
Interstate 30 Planning and Environmental Linkages Study

Pulaski County

#### Chief Bradley:

The Arkansas State Highway and Transportation Department will hold a public meeting in Little Rock to discuss and present transportation solutions for the Interstate 30 Planning and Environmental Linkages (PEL) study. The study area includes I-30 in Little Rock and North Little Rock from I-40 to I-530, including the Arkansas River Bridge, as well as I-40 from JFK Boulevard to Highway 67.

This meeting will present information on the evaluation and screening of the Reasonable Alternatives (that were presented at the public meeting on January 29, 2015) and the resulting PEL Recommendation(s). The PEL Recommendation(s) will be further refined during the NEPA process. The meeting will be held on Thursday, April 16, 2015 from 4 p.m. – 7 p.m. at the Horace Mann Arts and Science Magnet Middle School (Cafeteria), 1000 East Roosevelt Road, Little Rock.

This "open house" meeting is for the public to view maps and exhibits, ask questions, and provide input on the study. You are invited and encouraged to attend this meeting and offer your views concerning the project. Any publicity you might give this meeting is appreciated.

If you have any questions, please contact Ms. Keli Wyle, P.E., at (501) 569-2247, Keli.Wylie@ahtd.ar.gov or Mr. Earl Mott, P.E., Garver at (501) 537-3258, wemott@garverusa.com.

Sincerely,

Scott E. Bennett, P.E.

Director of Highways and Transportation

## TRANSPORTATION DEPARTMENT

Scott E. Bennett, P.E.

Director

Telephone: (501) 569-2000

Voice/TTY: 711





P.O. Box 2261 Little Rock, AR 72203-2261 Telefax: (501) 569-2400 www.ArkansasHighways.com

March 19, 2015

Chief Kenton Buckner City of Little Rock 700 W. Markham St. Little Rock, AR 72201

SUBJECT: Notice of I-30 and I-40 Public Meeting in Little Rock

AHTD Job No. CA0602

I-530-Hwy. 67 (Widening & Reconst.) (I-30 & I-40)

Interstate 30 Planning and Environmental Linkages Study

Pulaski County

#### Chief Buckner:

The Arkansas State Highway and Transportation Department will hold a public meeting in Little Rock to discuss and present transportation solutions for the Interstate 30 Planning and Environmental Linkages (PEL) study. The study area includes I-30 in Little Rock and North Little Rock from I-40 to I-530, including the Arkansas River Bridge, as well as I-40 from JFK Boulevard to Highway 67.

This meeting will present information on the evaluation and screening of the Reasonable Alternatives (that were presented at the public meeting on January 29, 2015) and the resulting PEL Recommendation(s). The PEL Recommendation(s) will be further refined during the NEPA process. The meeting will be held on Thursday, April 16, 2015 from 4 p.m. – 7 p.m. at the Horace Mann Arts and Science Magnet Middle School (Cafeteria), 1000 East Roosevelt Road, Little Rock.

This "open house" meeting is for the public to view maps and exhibits, ask questions, and provide input on the study. You are invited and encouraged to attend this meeting and offer your views concerning the project. Any publicity you might give this meeting is appreciated.

If you have any questions, please contact Ms. Keli Wyle, P.E., at (501) 569-2247, Keli.Wylie@ahtd.ar.gov or Mr. Earl Mott, P.E., Garver at (501) 537-3258, wemott@garverusa.com.

Sincerely,

Scott E. Bennett, P.E.

Director of Highways and Transportation

## TRANSPORTATION DEPARTMENT

Scott E. Bennett, P.E.

Director

Telephone: (501) 569-2000

Voice/TTY: 711





P.O. Box 2261 Little Rock, AR 72203-2261 Telefax: (501) 569-2400 www.ArkansasHighways.com

March 19, 2015

Mr. Jay Chesshir President, Little Rock Regional Chamber of Commerce One Chamber Plaza Little Rock, AR 72201

SUBJECT: Notice of I-30 and I-40 Public Meeting in Little Rock

AHTD Job No. CA0602

I-530-Hwy. 67 (Widening & Reconst.) (I-30 & I-40)

Interstate 30 Planning and Environmental Linkages Study

Pulaski County

Mr. Chesshir:

The Arkansas State Highway and Transportation Department will hold a public meeting in Little Rock to discuss and present transportation solutions for the Interstate 30 Planning and Environmental Linkages (PEL) study. The study area includes I-30 in Little Rock and North Little Rock from I-40 to I-530, including the Arkansas River Bridge, as well as I-40 from JFK Boulevard to Highway 67.

This meeting will present information on the evaluation and screening of the Reasonable Alternatives (that were presented at the public meeting on January 29, 2015) and the resulting PEL Recommendation(s). The PEL Recommendation(s) will be further refined during the NEPA process. The meeting will be held on Thursday, April 16, 2015 from 4 p.m. – 7 p.m. at the Horace Mann Arts and Science Magnet Middle School (Cafeteria), 1000 East Roosevelt Road, Little Rock.

This "open house" meeting is for the public to view maps and exhibits, ask questions, and provide input on the study. You are invited and encouraged to attend this meeting and offer your views concerning the project. Any publicity you might give this meeting is appreciated.

If you have any questions, please contact Ms. Keli Wyle, P.E., at (501) 569-2247, Keli.Wylie@ahtd.ar.gov or Mr. Earl Mott, P.E., Garver at (501) 537-3258, wemott@garverusa.com.

Sincerely,

Scott E. Bennett, P.E.

Director of Highways and Transportation

## TRANSPORTATION DEPARTMENT

Scott E. Bennett, P.E.

Director

Telephone: (501) 569-2000

Voice/TTY: 711





P.O. Box 2261 Little Rock, AR 72203-2261 Telefax: (501) 569-2400 www.ArkansasHighways.com

March 19, 2015

Mr. Terry Hartwick
President & CEO, North Little Rock Chamber of Commerce
100 Main Street
North Little Rock, AR 72114

SUBJECT: Notice of I-30 and I-40 Public Meeting in Little Rock

AHTD Job No. CA0602

I-530-Hwy. 67 (Widening & Reconst.) (I-30 & I-40)

Interstate 30 Planning and Environmental Linkages Study

Pulaski County

Mr. Hartwick:

The Arkansas State Highway and Transportation Department will hold a public meeting in Little Rock to discuss and present transportation solutions for the Interstate 30 Planning and Environmental Linkages (PEL) study. The study area includes I-30 in Little Rock and North Little Rock from I-40 to I-530, including the Arkansas River Bridge, as well as I-40 from JFK Boulevard to Highway 67.

This meeting will present information on the evaluation and screening of the Reasonable Alternatives (that were presented at the public meeting on January 29, 2015) and the resulting PEL Recommendation(s). The PEL Recommendation(s) will be further refined during the NEPA process. The meeting will be held on Thursday, April 16, 2015 from 4 p.m. – 7 p.m. at the Horace Mann Arts and Science Magnet Middle School (Cafeteria), 1000 East Roosevelt Road, Little Rock.

This "open house" meeting is for the public to view maps and exhibits, ask questions, and provide input on the study. You are invited and encouraged to attend this meeting and offer your views concerning the project. Any publicity you might give this meeting is appreciated.

If you have any questions, please contact Ms. Keli Wyle, P.E., at (501) 569-2247, Keli.Wylie@ahtd.ar.gov or Mr. Earl Mott, P.E., Garver at (501) 537-3258, wemott@garverusa.com.

Sincerely,

Scott E. Bennett, P.E.

Director of Highways and Transportation

## TRANSPORTATION DEPARTMENT

Scott E. Bennett, P.E.

Director

Telephone: (501) 569-2000

Voice/TTY: 711





P.O. Box 2261 Little Rock, AR 72203-2261 Telefax: (501) 569-2400 www.ArkansasHighways.com

March 19, 2015

Mr. Jon Honeywell Public Works Director, City of Little Rock 701 W. Markham St. Little Rock, AR 72201

SUBJECT: Notice of I-30 and I-40 Public Meeting in Little Rock

AHTD Job No. CA0602

I-530-Hwy. 67 (Widening & Reconst.) (I-30 & I-40)
Interstate 30 Planning and Environmental Linkages Study

nterstate 30 Planning and Environmental Linkages Stud

Pulaski County

Mr. Honeywell:

The Arkansas State Highway and Transportation Department will hold a public meeting in Little Rock to discuss and present transportation solutions for the Interstate 30 Planning and Environmental Linkages (PEL) study. The study area includes I-30 in Little Rock and North Little Rock from I-40 to I-530, including the Arkansas River Bridge, as well as I-40 from JFK Boulevard to Highway 67.

This meeting will present information on the evaluation and screening of the Reasonable Alternatives (that were presented at the public meeting on January 29, 2015) and the resulting PEL Recommendation(s). The PEL Recommendation(s) will be further refined during the NEPA process. The meeting will be held on Thursday, April 16, 2015 from 4 p.m. – 7 p.m. at the Horace Mann Arts and Science Magnet Middle School (Cafeteria), 1000 East Roosevelt Road, Little Rock.

This "open house" meeting is for the public to view maps and exhibits, ask questions, and provide input on the study. You are invited and encouraged to attend this meeting and offer your views concerning the project. Any publicity you might give this meeting is appreciated.

If you have any questions, please contact Ms. Keli Wyle, P.E., at (501) 569-2247, Keli.Wylie@ahtd.ar.gov or Mr. Earl Mott, P.E., Garver at (501) 537-3258, wemott@garverusa.com.

Sincerely,

Scott E. Bennett, P.E.

Director of Highways and Transportation

## TRANSPORTATION DEPARTMENT

Scott E. Bennett, P.E.

Director

Telephone: (501) 569-2000

Voice/TTY: 711





P.O. Box 2261 Little Rock, AR 72203-2261 Telefax: (501) 569-2400 www.ArkansasHighways.com

March 19, 2015

Mr. Bob Ward
Public Works Director, City of North Little Rock
500 West 13th St.
North Little Rock, AR 72114

SUBJECT: Notice of I-30 and I-40 Public Meeting in Little Rock

AHTD Job No. CA0602

I-530-Hwy. 67 (Widening & Reconst.) (I-30 & I-40)

Interstate 30 Planning and Environmental Linkages Study

Pulaski County

Mr. Ward:

The Arkansas State Highway and Transportation Department will hold a public meeting in Little Rock to discuss and present transportation solutions for the Interstate 30 Planning and Environmental Linkages (PEL) study. The study area includes I-30 in Little Rock and North Little Rock from I-40 to I-530, including the Arkansas River Bridge, as well as I-40 from JFK Boulevard to Highway 67.

This meeting will present information on the evaluation and screening of the Reasonable Alternatives (that were presented at the public meeting on January 29, 2015) and the resulting PEL Recommendation(s). The PEL Recommendation(s) will be further refined during the NEPA process. The meeting will be held on Thursday, April 16, 2015 from 4 p.m. – 7 p.m. at the Horace Mann Arts and Science Magnet Middle School (Cafeteria), 1000 East Roosevelt Road, Little Rock.

This "open house" meeting is for the public to view maps and exhibits, ask questions, and provide input on the study. You are invited and encouraged to attend this meeting and offer your views concerning the project. Any publicity you might give this meeting is appreciated.

If you have any questions, please contact Ms. Keli Wyle, P.E., at (501) 569-2247, Keli.Wylie@ahtd.ar.gov or Mr. Earl Mott, P.E., Garver at (501) 537-3258, wemott@garverusa.com.

Sincerely,

Scott E. Bennett, P.E.

Director of Highways and Transportation

## TRANSPORTATION DEPARTMENT

Scott E. Bennett, P.E.

Director

Telephone: (501) 569-2000

Voice/TTY: 711





P.O. Box 2261 Little Rock, AR 72203-2261 Telefax: (501) 569-2400 www.ArkansasHighways.com

March 19, 2015

Sheriff Doc Holladay Pulaski County 2900 S. Woodrow St. Little Rock, AR 72204

SUBJECT: Notice of I-30 and I-40 Public Meeting in Little Rock

AHTD Job No. CA0602

I-530-Hwy. 67 (Widening & Reconst.) (I-30 & I-40)

Interstate 30 Planning and Environmental Linkages Study

Pulaski County

Sheriff Holladay:

The Arkansas State Highway and Transportation Department will hold a public meeting in Little Rock to discuss and present transportation solutions for the Interstate 30 Planning and Environmental Linkages (PEL) study. The study area includes I-30 in Little Rock and North Little Rock from I-40 to I-530, including the Arkansas River Bridge, as well as I-40 from JFK Boulevard to Highway 67.

This meeting will present information on the evaluation and screening of the Reasonable Alternatives (that were presented at the public meeting on January 29, 2015) and the resulting PEL Recommendation(s). The PEL Recommendation(s) will be further refined during the NEPA process. The meeting will be held on Thursday, April 16, 2015 from 4 p.m. – 7 p.m. at the Horace Mann Arts and Science Magnet Middle School (Cafeteria), 1000 East Roosevelt Road, Little Rock.

This "open house" meeting is for the public to view maps and exhibits, ask questions, and provide input on the study. You are invited and encouraged to attend this meeting and offer your views concerning the project. Any publicity you might give this meeting is appreciated.

If you have any questions, please contact Ms. Keli Wyle, P.E., at (501) 569-2247, Keli.Wylie@ahtd.ar.gov or Mr. Earl Mott, P.E., Garver at (501) 537-3258, wemott@garverusa.com.

Sincerely,

Scott E. Bennett, P.E.

Director of Highways and Transportation

## TRANSPORTATION DEPARTMENT

Scott E. Bennett, P.E.

Director

Telephone: (501) 569-2000

Voice/TTY: 711





P.O. Box 2261 Little Rock, AR 72203-2261 Telefax: (501) 569-2400 www.ArkansasHighways.com

March 19, 2015

Representative Charles L. Armstrong Arkansas House of Representatives, District 30 9900 W. 36th St. Little Rock, AR 72204

SUBJECT: Notice of I-30 and I-40 Public Meeting in Little Rock

AHTD Job No. CA0602

I-530-Hwy. 67 (Widening & Reconst.) (I-30 & I-40)
Interstate 30 Planning and Environmental Linkages Study

Pulaski County

Representative Armstrong:

The Arkansas State Highway and Transportation Department will hold a public meeting in Little Rock to discuss and present transportation solutions for the Interstate 30 Planning and Environmental Linkages (PEL) study. The study area includes I-30 in Little Rock and North Little Rock from I-40 to I-530, including the Arkansas River Bridge, as well as I-40 from JFK Boulevard to Highway 67.

This meeting will present information on the evaluation and screening of the Reasonable Alternatives (that were presented at the public meeting on January 29, 2015) and the resulting PEL Recommendation(s). The PEL Recommendation(s) will be further refined during the NEPA process. The meeting will be held on Thursday, April 16, 2015 from 4 p.m. – 7 p.m. at the Horace Mann Arts and Science Magnet Middle School (Cafeteria), 1000 East Roosevelt Road, Little Rock.

This "open house" meeting is for the public to view maps and exhibits, ask questions, and provide input on the study. You are invited and encouraged to attend this meeting and offer your views concerning the project. Any publicity you might give this meeting is appreciated.

If you have any questions, please contact Ms. Keli Wyle, P.E., at (501) 569-2247, Keli.Wylie@ahtd.ar.gov or Mr. Earl Mott, P.E., Garver at (501) 537-3258, wemott@garverusa.com.

Sincerely,

Scott E. Bennett, P.E.

Director of Highways and Transportation

## TRANSPORTATION DEPARTMENT

Scott E. Bennett, P.E.

Director

Telephone: (501) 569-2000

Voice/TTY: 711





P.O. Box 2261 Little Rock, AR 72203-2261 Telefax: (501) 569-2400 www.ArkansasHighways.com

March 19, 2015

Representative Eddie L. Armstrong Arkansas House of Representatives, District 37 P.O. Box 5323 North Little Rock, AR 72119

SUBJECT: Notice of I-30 and I-40 Public Meeting in Little Rock

AHTD Job No. CA0602

I-530-Hwy. 67 (Widening & Reconst.) (I-30 & I-40)
Interstate 30 Planning and Environmental Linkages Study

Pulaski County

Representative Armstrong:

The Arkansas State Highway and Transportation Department will hold a public meeting in Little Rock to discuss and present transportation solutions for the Interstate 30 Planning and Environmental Linkages (PEL) study. The study area includes I-30 in Little Rock and North Little Rock from I-40 to I-530, including the Arkansas River Bridge, as well as I-40 from JFK Boulevard to Highway 67.

This meeting will present information on the evaluation and screening of the Reasonable Alternatives (that were presented at the public meeting on January 29, 2015) and the resulting PEL Recommendation(s). The PEL Recommendation(s) will be further refined during the NEPA process. The meeting will be held on Thursday, April 16, 2015 from 4 p.m. – 7 p.m. at the Horace Mann Arts and Science Magnet Middle School (Cafeteria), 1000 East Roosevelt Road, Little Rock.

This "open house" meeting is for the public to view maps and exhibits, ask questions, and provide input on the study. You are invited and encouraged to attend this meeting and offer your views concerning the project. Any publicity you might give this meeting is appreciated.

If you have any questions, please contact Ms. Keli Wyle, P.E., at (501) 569-2247, Keli.Wylie@ahtd.ar.gov or Mr. Earl Mott, P.E., Garver at (501) 537-3258, wemott@garverusa.com.

Sincerely,

Scott E. Bennett, P.E.

Director of Highways and Transportation

## TRANSPORTATION DEPARTMENT

Scott E. Bennett, P.E.

Director

Telephone: (501) 569-2000

Voice/TTY: 711





P.O. Box 2261 Little Rock, AR 72203-2261 Telefax: (501) 569-2400 www.ArkansasHighways.com

March 19, 2015

Representative Camille Bennett Arkansas House of Representatives, District 14 P.O. Box 414 Lonoke, AR 72086

SUBJECT: Notice of I-30 and I-40 Public Meeting in Little Rock

AHTD Job No. CA0602

I-530-Hwy. 67 (Widening & Reconst.) (I-30 & I-40)

Interstate 30 Planning and Environmental Linkages Study

Pulaski County

#### Representative Bennett:

The Arkansas State Highway and Transportation Department will hold a public meeting in Little Rock to discuss and present transportation solutions for the Interstate 30 Planning and Environmental Linkages (PEL) study. The study area includes I-30 in Little Rock and North Little Rock from I-40 to I-530, including the Arkansas River Bridge, as well as I-40 from JFK Boulevard to Highway 67.

This meeting will present information on the evaluation and screening of the Reasonable Alternatives (that were presented at the public meeting on January 29, 2015) and the resulting PEL Recommendation(s). The PEL Recommendation(s) will be further refined during the NEPA process. The meeting will be held on Thursday, April 16, 2015 from 4 p.m. – 7 p.m. at the Horace Mann Arts and Science Magnet Middle School (Cafeteria), 1000 East Roosevelt Road, Little Rock.

This "open house" meeting is for the public to view maps and exhibits, ask questions, and provide input on the study. You are invited and encouraged to attend this meeting and offer your views concerning the project. Any publicity you might give this meeting is appreciated.

If you have any questions, please contact Ms. Keli Wyle, P.E., at (501) 569-2247, Keli.Wylie@ahtd.ar.gov or Mr. Earl Mott, P.E., Garver at (501) 537-3258, wemott@garverusa.com.

Sincerely,

Scott E. Bennett, P.E.

Director of Highways and Transportation

## TRANSPORTATION DEPARTMENT

Scott E. Bennett, P.E.

Director

Telephone: (501) 569-2000

Voice/TTY: 711





P.O. Box 2261 Little Rock, AR 72203-2261 Telefax: (501) 569-2400 www.ArkansasHighways.com

March 19, 2015

Representative Charles Blake Arkansas House of Representatives, District 36 201 W. Broadway St. Suite G1 North Little Rock, AR 72114

SUBJECT: Notice of I-30 and I-40 Public Meeting in Little Rock

AHTD Job No. CA0602

I-530-Hwy. 67 (Widening & Reconst.) (I-30 & I-40)

Interstate 30 Planning and Environmental Linkages Study

Pulaski County

#### Representative Blake:

The Arkansas State Highway and Transportation Department will hold a public meeting in Little Rock to discuss and present transportation solutions for the Interstate 30 Planning and Environmental Linkages (PEL) study. The study area includes I-30 in Little Rock and North Little Rock from I-40 to I-530, including the Arkansas River Bridge, as well as I-40 from JFK Boulevard to Highway 67.

This meeting will present information on the evaluation and screening of the Reasonable Alternatives (that were presented at the public meeting on January 29, 2015) and the resulting PEL Recommendation(s). The PEL Recommendation(s) will be further refined during the NEPA process. The meeting will be held on Thursday, April 16, 2015 from 4 p.m. – 7 p.m. at the Horace Mann Arts and Science Magnet Middle School (Cafeteria), 1000 East Roosevelt Road, Little Rock.

This "open house" meeting is for the public to view maps and exhibits, ask questions, and provide input on the study. You are invited and encouraged to attend this meeting and offer your views concerning the project. Any publicity you might give this meeting is appreciated.

If you have any questions, please contact Ms. Keli Wyle, P.E., at (501) 569-2247, Keli.Wylie@ahtd.ar.gov or Mr. Earl Mott, P.E., Garver at (501) 537-3258, wemott@garverusa.com.

Sincerely,

Scott E. Bennett, P.E.

Director of Highways and Transportation

## TRANSPORTATION DEPARTMENT

Scott E. Bennett, P.E.

Director

Telephone: (501) 569-2000

Voice/TTY: 711





P.O. Box 2261 Little Rock, AR 72203-2261 Telefax: (501) 569-2400 www.ArkansasHighways.com

March 19, 2015

Representative Karilyn Brown Arkansas House of Representatives, District 41 P.O. Box 6677 Sherwood, AR 72124

SUBJECT: Notice of I-30 and I-40 Public Meeting in Little Rock

AHTD Job No. CA0602

I-530-Hwy. 67 (Widening & Reconst.) (I-30 & I-40)
Interstate 30 Planning and Environmental Linkages Study

Pulaski County

#### Representative Brown:

The Arkansas State Highway and Transportation Department will hold a public meeting in Little Rock to discuss and present transportation solutions for the Interstate 30 Planning and Environmental Linkages (PEL) study. The study area includes I-30 in Little Rock and North Little Rock from I-40 to I-530, including the Arkansas River Bridge, as well as I-40 from JFK Boulevard to Highway 67.

This meeting will present information on the evaluation and screening of the Reasonable Alternatives (that were presented at the public meeting on January 29, 2015) and the resulting PEL Recommendation(s). The PEL Recommendation(s) will be further refined during the NEPA process. The meeting will be held on Thursday, April 16, 2015 from 4 p.m. – 7 p.m. at the Horace Mann Arts and Science Magnet Middle School (Cafeteria), 1000 East Roosevelt Road, Little Rock.

This "open house" meeting is for the public to view maps and exhibits, ask questions, and provide input on the study. You are invited and encouraged to attend this meeting and offer your views concerning the project. Any publicity you might give this meeting is appreciated.

If you have any questions, please contact Ms. Keli Wyle, P.E., at (501) 569-2247, Keli.Wylie@ahtd.ar.gov or Mr. Earl Mott, P.E., Garver at (501) 537-3258, wemott@garverusa.com.

Sincerely,

Scott E. Bennett, P.E.

Director of Highways and Transportation

## TRANSPORTATION DEPARTMENT

Scott E. Bennett, P.E.

Director

Telephone: (501) 569-2000

Voice/TTY: 711





P.O. Box 2261 Little Rock, AR 72203-2261 Telefax: (501) 569-2400 www.ArkansasHighways.com

March 19, 2015

Representative Donnie Copeland Arkansas House of Representatives, District 38 P.O. Box 15561 Little Rock, AR 72231

SUBJECT: Notice of I-30 and I-40 Public Meeting in Little Rock

AHTD Job No. CA0602

I-530-Hwy. 67 (Widening & Reconst.) (I-30 & I-40)
Interstate 30 Planning and Environmental Linkages Study

Pulaski County

#### Representative Copeland:

The Arkansas State Highway and Transportation Department will hold a public meeting in Little Rock to discuss and present transportation solutions for the Interstate 30 Planning and Environmental Linkages (PEL) study. The study area includes I-30 in Little Rock and North Little Rock from I-40 to I-530, including the Arkansas River Bridge, as well as I-40 from JFK Boulevard to Highway 67.

This meeting will present information on the evaluation and screening of the Reasonable Alternatives (that were presented at the public meeting on January 29, 2015) and the resulting PEL Recommendation(s). The PEL Recommendation(s) will be further refined during the NEPA process. The meeting will be held on Thursday, April 16, 2015 from 4 p.m. – 7 p.m. at the Horace Mann Arts and Science Magnet Middle School (Cafeteria), 1000 East Roosevelt Road, Little Rock.

This "open house" meeting is for the public to view maps and exhibits, ask questions, and provide input on the study. You are invited and encouraged to attend this meeting and offer your views concerning the project. Any publicity you might give this meeting is appreciated.

If you have any questions, please contact Ms. Keli Wyle, P.E., at (501) 569-2247, Keli.Wylie@ahtd.ar.gov or Mr. Earl Mott, P.E., Garver at (501) 537-3258, wemott@garverusa.com.

Sincerely,

Scott E. Bennett, P.E.

Director of Highways and Transportation

## TRANSPORTATION DEPARTMENT

Scott E. Bennett, P.E.

Director

Telephone: (501) 569-2000

Voice/TTY: 711





P.O. Box 2261 Little Rock, AR 72203-2261 Telefax: (501) 569-2400 www.ArkansasHighways.com

March 19, 2015

Representative Andy Davis Arkansas House of Representatives, District 31 P.O. Box 30248 Little Rock, AR 72260

SUBJECT: Notice of I-30 and I-40 Public Meeting in Little Rock

AHTD Job No. CA0602

I-530-Hwy. 67 (Widening & Reconst.) (I-30 & I-40)

Interstate 30 Planning and Environmental Linkages Study

Pulaski County

#### Representative Davis:

The Arkansas State Highway and Transportation Department will hold a public meeting in Little Rock to discuss and present transportation solutions for the Interstate 30 Planning and Environmental Linkages (PEL) study. The study area includes I-30 in Little Rock and North Little Rock from I-40 to I-530, including the Arkansas River Bridge, as well as I-40 from JFK Boulevard to Highway 67.

This meeting will present information on the evaluation and screening of the Reasonable Alternatives (that were presented at the public meeting on January 29, 2015) and the resulting PEL Recommendation(s). The PEL Recommendation(s) will be further refined during the NEPA process. The meeting will be held on Thursday, April 16, 2015 from 4 p.m. – 7 p.m. at the Horace Mann Arts and Science Magnet Middle School (Cafeteria), 1000 East Roosevelt Road, Little Rock.

This "open house" meeting is for the public to view maps and exhibits, ask questions, and provide input on the study. You are invited and encouraged to attend this meeting and offer your views concerning the project. Any publicity you might give this meeting is appreciated.

If you have any questions, please contact Ms. Keli Wyle, P.E., at (501) 569-2247, Keli.Wylie@ahtd.ar.gov or Mr. Earl Mott, P.E., Garver at (501) 537-3258, wemott@garverusa.com.

Sincerely,

Scott E. Bennett, P.E.

Director of Highways and Transportation

## TRANSPORTATION DEPARTMENT

Scott E. Bennett, P.E.

Director

Telephone: (501) 569-2000

Voice/TTY: 711





P.O. Box 2261 Little Rock, AR 72203-2261 Telefax: (501) 569-2400 www.ArkansasHighways.com

March 19, 2015

Representative Douglas House Arkansas House of Representatives, District 40 8923 Bridge Creek Road North Little Rock, AR 72120

SUBJECT: Notice of I-30 and I-40 Public Meeting in Little Rock

AHTD Job No. CA0602

I-530-Hwy. 67 (Widening & Reconst.) (I-30 & I-40)
Interstate 30 Planning and Environmental Linkages Study

Pulaski County

#### Representative House:

The Arkansas State Highway and Transportation Department will hold a public meeting in Little Rock to discuss and present transportation solutions for the Interstate 30 Planning and Environmental Linkages (PEL) study. The study area includes I-30 in Little Rock and North Little Rock from I-40 to I-530, including the Arkansas River Bridge, as well as I-40 from JFK Boulevard to Highway 67.

This meeting will present information on the evaluation and screening of the Reasonable Alternatives (that were presented at the public meeting on January 29, 2015) and the resulting PEL Recommendation(s). The PEL Recommendation(s) will be further refined during the NEPA process. The meeting will be held on Thursday, April 16, 2015 from 4 p.m. – 7 p.m. at the Horace Mann Arts and Science Magnet Middle School (Cafeteria), 1000 East Roosevelt Road, Little Rock.

This "open house" meeting is for the public to view maps and exhibits, ask questions, and provide input on the study. You are invited and encouraged to attend this meeting and offer your views concerning the project. Any publicity you might give this meeting is appreciated.

If you have any questions, please contact Ms. Keli Wyle, P.E., at (501) 569-2247, Keli.Wylie@ahtd.ar.gov or Mr. Earl Mott, P.E., Garver at (501) 537-3258, wemott@garverusa.com.

Sincerely,

Scott E. Bennett, P.E.

Director of Highways and Transportation

## TRANSPORTATION DEPARTMENT

Scott E. Bennett, P.E.

Director

Telephone: (501) 569-2000

Voice/TTY: 711





P.O. Box 2261 Little Rock, AR 72203-2261 Telefax: (501) 569-2400 www.ArkansasHighways.com

March 19, 2015

Representative Bob Johnson Arkansas House of Representatives, District 42 511 North First, Suite 8 Jacksonville, AR 72076

SUBJECT: Notice of I-30 and I-40 Public Meeting in Little Rock

AHTD Job No. CA0602

I-530-Hwy. 67 (Widening & Reconst.) (I-30 & I-40)

Interstate 30 Planning and Environmental Linkages Study

Pulaski County

#### Representative Johnson:

The Arkansas State Highway and Transportation Department will hold a public meeting in Little Rock to discuss and present transportation solutions for the Interstate 30 Planning and Environmental Linkages (PEL) study. The study area includes I-30 in Little Rock and North Little Rock from I-40 to I-530, including the Arkansas River Bridge, as well as I-40 from JFK Boulevard to Highway 67.

This meeting will present information on the evaluation and screening of the Reasonable Alternatives (that were presented at the public meeting on January 29, 2015) and the resulting PEL Recommendation(s). The PEL Recommendation(s) will be further refined during the NEPA process. The meeting will be held on Thursday, April 16, 2015 from 4 p.m. – 7 p.m. at the Horace Mann Arts and Science Magnet Middle School (Cafeteria), 1000 East Roosevelt Road, Little Rock.

This "open house" meeting is for the public to view maps and exhibits, ask questions, and provide input on the study. You are invited and encouraged to attend this meeting and offer your views concerning the project. Any publicity you might give this meeting is appreciated.

If you have any questions, please contact Ms. Keli Wyle, P.E., at (501) 569-2247, Keli.Wylie@ahtd.ar.gov or Mr. Earl Mott, P.E., Garver at (501) 537-3258, wemott@garverusa.com.

Sincerely,

Scott E. Bennett, P.E.

Director of Highways and Transportation

### TRANSPORTATION DEPARTMENT

Scott E. Bennett, P.E.

Director

Telephone: (501) 569-2000

Voice/TTY: 711





P.O. Box 2261 Little Rock, AR 72203-2261 Telefax: (501) 569-2400 www.ArkansasHighways.com

March 19, 2015

Representative Fred Love Arkansas House of Representatives, District 29 P.O. Box 4963 Little Rock, AR 72214

SUBJECT: Notice of I-30 and I-40 Public Meeting in Little Rock

AHTD Job No. CA0602

I-530-Hwy. 67 (Widening & Reconst.) (I-30 & I-40)
Interstate 30 Planning and Environmental Linkages Study

Pulaski County

#### Representative Love:

The Arkansas State Highway and Transportation Department will hold a public meeting in Little Rock to discuss and present transportation solutions for the Interstate 30 Planning and Environmental Linkages (PEL) study. The study area includes I-30 in Little Rock and North Little Rock from I-40 to I-530, including the Arkansas River Bridge, as well as I-40 from JFK Boulevard to Highway 67.

This meeting will present information on the evaluation and screening of the Reasonable Alternatives (that were presented at the public meeting on January 29, 2015) and the resulting PEL Recommendation(s). The PEL Recommendation(s) will be further refined during the NEPA process. The meeting will be held on Thursday, April 16, 2015 from 4 p.m. – 7 p.m. at the Horace Mann Arts and Science Magnet Middle School (Cafeteria), 1000 East Roosevelt Road, Little Rock.

This "open house" meeting is for the public to view maps and exhibits, ask questions, and provide input on the study. You are invited and encouraged to attend this meeting and offer your views concerning the project. Any publicity you might give this meeting is appreciated.

If you have any questions, please contact Ms. Keli Wyle, P.E., at (501) 569-2247, Keli.Wylie@ahtd.ar.gov or Mr. Earl Mott, P.E., Garver at (501) 537-3258, wemott@garverusa.com.

Sincerely,

Scott E. Bennett, P.E.

Director of Highways and Transportation

### TRANSPORTATION DEPARTMENT

Scott E. Bennett, P.E.

Director

Telephone: (501) 569-2000

Voice/TTY: 711





P.O. Box 2261 Little Rock, AR 72203-2261 Telefax: (501) 569-2400 www.ArkansasHighways.com

March 19, 2015

Representative Mark Lowery Arkansas House of Representatives, District 39 229 Summit Valley Cir. Maumelle, AR 72113

SUBJECT: Notice of I-30 and I-40 Public Meeting in Little Rock

AHTD Job No. CA0602

I-530-Hwy. 67 (Widening & Reconst.) (I-30 & I-40)

Interstate 30 Planning and Environmental Linkages Study

Pulaski County

#### Representative Lowery:

The Arkansas State Highway and Transportation Department will hold a public meeting in Little Rock to discuss and present transportation solutions for the Interstate 30 Planning and Environmental Linkages (PEL) study. The study area includes I-30 in Little Rock and North Little Rock from I-40 to I-530, including the Arkansas River Bridge, as well as I-40 from JFK Boulevard to Highway 67.

This meeting will present information on the evaluation and screening of the Reasonable Alternatives (that were presented at the public meeting on January 29, 2015) and the resulting PEL Recommendation(s). The PEL Recommendation(s) will be further refined during the NEPA process. The meeting will be held on Thursday, April 16, 2015 from 4 p.m. – 7 p.m. at the Horace Mann Arts and Science Magnet Middle School (Cafeteria), 1000 East Roosevelt Road, Little Rock.

This "open house" meeting is for the public to view maps and exhibits, ask questions, and provide input on the study. You are invited and encouraged to attend this meeting and offer your views concerning the project. Any publicity you might give this meeting is appreciated.

If you have any questions, please contact Ms. Keli Wyle, P.E., at (501) 569-2247, Keli.Wylie@ahtd.ar.gov or Mr. Earl Mott, P.E., Garver at (501) 537-3258, wemott@garverusa.com.

Sincerely,

Scott E. Bennett, P.E.

Director of Highways and Transportation

### TRANSPORTATION DEPARTMENT

Scott E. Bennett, P.E.

Director

Telephone: (501) 569-2000

Voice/TTY: 711





P.O. Box 2261 Little Rock, AR 72203-2261 Telefax: (501) 569-2400 www.ArkansasHighways.com

March 19, 2015

Representative Julie Mayberry Arkansas House of Representatives, District 27 3022 East Woodson Lateral Road Hensley, AR 72065

SUBJECT: Notice of I-30 and I-40 Public Meeting in Little Rock

AHTD Job No. CA0602

I-530-Hwy. 67 (Widening & Reconst.) (I-30 & I-40)
Interstate 30 Planning and Environmental Linkages Study

Pulaski County

Representative Mayberry:

The Arkansas State Highway and Transportation Department will hold a public meeting in Little Rock to discuss and present transportation solutions for the Interstate 30 Planning and Environmental Linkages (PEL) study. The study area includes I-30 in Little Rock and North Little Rock from I-40 to I-530, including the Arkansas River Bridge, as well as I-40 from JFK Boulevard to Highway 67.

This meeting will present information on the evaluation and screening of the Reasonable Alternatives (that were presented at the public meeting on January 29, 2015) and the resulting PEL Recommendation(s). The PEL Recommendation(s) will be further refined during the NEPA process. The meeting will be held on Thursday, April 16, 2015 from 4 p.m. – 7 p.m. at the Horace Mann Arts and Science Magnet Middle School (Cafeteria), 1000 East Roosevelt Road, Little Rock.

This "open house" meeting is for the public to view maps and exhibits, ask questions, and provide input on the study. You are invited and encouraged to attend this meeting and offer your views concerning the project. Any publicity you might give this meeting is appreciated.

If you have any questions, please contact Ms. Keli Wyle, P.E., at (501) 569-2247, Keli.Wylie@ahtd.ar.gov or Mr. Earl Mott, P.E., Garver at (501) 537-3258, wemott@garverusa.com.

Sincerely,

Scott E. Bennett, P.E.

Director of Highways and Transportation

### TRANSPORTATION DEPARTMENT

Scott E. Bennett, P.E.

Director

Telephone: (501) 569-2000

Voice/TTY: 711





P.O. Box 2261 Little Rock, AR 72203-2261 Telefax: (501) 569-2400 www.ArkansasHighways.com

March 19, 2015

Representative James Sorvillo Arkansas House of Representatives, District 32 1925 Rainwood Cove Drive Little Rock, AR 72212

SUBJECT: Notice of I-30 and I-40 Public Meeting in Little Rock

AHTD Job No. CA0602

I-530-Hwy. 67 (Widening & Reconst.) (I-30 & I-40)
Interstate 30 Planning and Environmental Linkages Study

Pulaski County

Representative Sorvillo:

The Arkansas State Highway and Transportation Department will hold a public meeting in Little Rock to discuss and present transportation solutions for the Interstate 30 Planning and Environmental Linkages (PEL) study. The study area includes I-30 in Little Rock and North Little Rock from I-40 to I-530, including the Arkansas River Bridge, as well as I-40 from JFK Boulevard to Highway 67.

This meeting will present information on the evaluation and screening of the Reasonable Alternatives (that were presented at the public meeting on January 29, 2015) and the resulting PEL Recommendation(s). The PEL Recommendation(s) will be further refined during the NEPA process. The meeting will be held on Thursday, April 16, 2015 from 4 p.m. – 7 p.m. at the Horace Mann Arts and Science Magnet Middle School (Cafeteria), 1000 East Roosevelt Road, Little Rock.

This "open house" meeting is for the public to view maps and exhibits, ask questions, and provide input on the study. You are invited and encouraged to attend this meeting and offer your views concerning the project. Any publicity you might give this meeting is appreciated.

If you have any questions, please contact Ms. Keli Wyle, P.E., at (501) 569-2247, Keli.Wylie@ahtd.ar.gov or Mr. Earl Mott, P.E., Garver at (501) 537-3258, wemott@garverusa.com.

Sincerely,

Scott E. Bennett, P.E.

Director of Highways and Transportation

### TRANSPORTATION DEPARTMENT

Scott E. Bennett, P.E.

Director

Telephone: (501) 569-2000

Voice/TTY: 711





P.O. Box 2261 Little Rock, AR 72203-2261 Telefax: (501) 569-2400 www.ArkansasHighways.com

March 19, 2015

Representative Clarke Tucker Arkansas House of Representatives, District 35 111 Center Street, Suite 1900 Little Rock, AR 72201

SUBJECT: Notice of I-30 and I-40 Public Meeting in Little Rock

AHTD Job No. CA0602

I-530-Hwy. 67 (Widening & Reconst.) (I-30 & I-40)
Interstate 30 Planning and Environmental Linkages Study

Pulaski County

#### Representative Tucker:

The Arkansas State Highway and Transportation Department will hold a public meeting in Little Rock to discuss and present transportation solutions for the Interstate 30 Planning and Environmental Linkages (PEL) study. The study area includes I-30 in Little Rock and North Little Rock from I-40 to I-530, including the Arkansas River Bridge, as well as I-40 from JFK Boulevard to Highway 67.

This meeting will present information on the evaluation and screening of the Reasonable Alternatives (that were presented at the public meeting on January 29, 2015) and the resulting PEL Recommendation(s). The PEL Recommendation(s) will be further refined during the NEPA process. The meeting will be held on Thursday, April 16, 2015 from 4 p.m. – 7 p.m. at the Horace Mann Arts and Science Magnet Middle School (Cafeteria), 1000 East Roosevelt Road, Little Rock.

This "open house" meeting is for the public to view maps and exhibits, ask questions, and provide input on the study. You are invited and encouraged to attend this meeting and offer your views concerning the project. Any publicity you might give this meeting is appreciated.

If you have any questions, please contact Ms. Keli Wyle, P.E., at (501) 569-2247, Keli.Wylie@ahtd.ar.gov or Mr. Earl Mott, P.E., Garver at (501) 537-3258, wemott@garverusa.com.

Sincerely,

Scott E. Bennett, P.E.

Director of Highways and Transportation

### TRANSPORTATION DEPARTMENT

Scott E. Bennett, P.E.

Director

Telephone: (501) 569-2000

Voice/TTY: 711





P.O. Box 2261 Little Rock, AR 72203-2261 Telefax: (501) 569-2400 www.ArkansasHighways.com

March 19, 2015

Representative John W. Walker Arkansas House of Representatives, District 34 1723 Broadway St. Little Rock, AR 72206

SUBJECT: Notice of I-30 and I-40 Public Meeting in Little Rock

AHTD Job No. CA0602

I-530-Hwy. 67 (Widening & Reconst.) (I-30 & I-40)
Interstate 30 Planning and Environmental Linkages Study

Pulaski County

#### Representative Walker:

The Arkansas State Highway and Transportation Department will hold a public meeting in Little Rock to discuss and present transportation solutions for the Interstate 30 Planning and Environmental Linkages (PEL) study. The study area includes I-30 in Little Rock and North Little Rock from I-40 to I-530, including the Arkansas River Bridge, as well as I-40 from JFK Boulevard to Highway 67.

This meeting will present information on the evaluation and screening of the Reasonable Alternatives (that were presented at the public meeting on January 29, 2015) and the resulting PEL Recommendation(s). The PEL Recommendation(s) will be further refined during the NEPA process. The meeting will be held on Thursday, April 16, 2015 from 4 p.m. – 7 p.m. at the Horace Mann Arts and Science Magnet Middle School (Cafeteria), 1000 East Roosevelt Road, Little Rock.

This "open house" meeting is for the public to view maps and exhibits, ask questions, and provide input on the study. You are invited and encouraged to attend this meeting and offer your views concerning the project. Any publicity you might give this meeting is appreciated.

If you have any questions, please contact Ms. Keli Wyle, P.E., at (501) 569-2247, Keli.Wylie@ahtd.ar.gov or Mr. Earl Mott, P.E., Garver at (501) 537-3258, wemott@garverusa.com.

Sincerely,

Scott E. Bennett, P.E.

Director of Highways and Transportation

### TRANSPORTATION DEPARTMENT

Scott E. Bennett, P.E.

Director

Telephone: (501) 569-2000

Voice/TTY: 711





P.O. Box 2261 Little Rock, AR 72203-2261 Telefax: (501) 569-2400 www.ArkansasHighways.com

March 19, 2015

Representative Sabin Warwick Arkansas House of Representatives, District 33 P.O. Box 250508 Little Rock, AR 72225

SUBJECT: Notice of I-30 and I-40 Public Meeting in Little Rock

AHTD Job No. CA0602

I-530-Hwy. 67 (Widening & Reconst.) (I-30 & I-40)

Interstate 30 Planning and Environmental Linkages Study

Pulaski County

#### Representative Warwick:

The Arkansas State Highway and Transportation Department will hold a public meeting in Little Rock to discuss and present transportation solutions for the Interstate 30 Planning and Environmental Linkages (PEL) study. The study area includes I-30 in Little Rock and North Little Rock from I-40 to I-530, including the Arkansas River Bridge, as well as I-40 from JFK Boulevard to Highway 67.

This meeting will present information on the evaluation and screening of the Reasonable Alternatives (that were presented at the public meeting on January 29, 2015) and the resulting PEL Recommendation(s). The PEL Recommendation(s) will be further refined during the NEPA process. The meeting will be held on Thursday, April 16, 2015 from 4 p.m. – 7 p.m. at the Horace Mann Arts and Science Magnet Middle School (Cafeteria), 1000 East Roosevelt Road, Little Rock.

This "open house" meeting is for the public to view maps and exhibits, ask questions, and provide input on the study. You are invited and encouraged to attend this meeting and offer your views concerning the project. Any publicity you might give this meeting is appreciated.

If you have any questions, please contact Ms. Keli Wyle, P.E., at (501) 569-2247, Keli.Wylie@ahtd.ar.gov or Mr. Earl Mott, P.E., Garver at (501) 537-3258, wemott@garverusa.com.

Sincerely,

Scott E. Bennett, P.E.

Director of Highways and Transportation

### TRANSPORTATION DEPARTMENT

Scott E. Bennett, P.E.

Director

Telephone: (501) 569-2000

Voice/TTY: 711





P.O. Box 2261 Little Rock, AR 72203-2261 Telefax: (501) 569-2400 www.ArkansasHighways.com

March 19, 2015

Senator Linda Chesterfield Arkansas State Senate, District 30 12 Keo Dr. Little Rock, AR 72206

SUBJECT: Notice of I-30 and I-40 Public Meeting in Little Rock

AHTD Job No. CA0602

I-530-Hwy. 67 (Widening & Reconst.) (I-30 & I-40)
Interstate 30 Planning and Environmental Linkages Study

Pulaski County

#### Senator Chesterfield:

The Arkansas State Highway and Transportation Department will hold a public meeting in Little Rock to discuss and present transportation solutions for the Interstate 30 Planning and Environmental Linkages (PEL) study. The study area includes I-30 in Little Rock and North Little Rock from I-40 to I-530, including the Arkansas River Bridge, as well as I-40 from JFK Boulevard to Highway 67.

This meeting will present information on the evaluation and screening of the Reasonable Alternatives (that were presented at the public meeting on January 29, 2015) and the resulting PEL Recommendation(s). The PEL Recommendation(s) will be further refined during the NEPA process. The meeting will be held on Thursday, April 16, 2015 from 4 p.m. – 7 p.m. at the Horace Mann Arts and Science Magnet Middle School (Cafeteria), 1000 East Roosevelt Road, Little Rock.

This "open house" meeting is for the public to view maps and exhibits, ask questions, and provide input on the study. You are invited and encouraged to attend this meeting and offer your views concerning the project. Any publicity you might give this meeting is appreciated.

If you have any questions, please contact Ms. Keli Wyle, P.E., at (501) 569-2247, Keli.Wylie@ahtd.ar.gov or Mr. Earl Mott, P.E., Garver at (501) 537-3258, wemott@garverusa.com.

Sincerely,

Scott E. Bennett, P.E.

Director of Highways and Transportation

### TRANSPORTATION DEPARTMENT

Scott E. Bennett, P.E.

Director

Telephone: (501) 569-2000

Voice/TTY: 711





P.O. Box 2261 Little Rock, AR 72203-2261 Telefax: (501) 569-2400 www.ArkansasHighways.com

March 19, 2015

Senator Joyce Elliot Arkansas State Senate, District 31 P.O. Box 4248 Little Rock, AR 72214

SUBJECT: Notice of I-30 and I-40 Public Meeting in Little Rock

AHTD Job No. CA0602

I-530-Hwy. 67 (Widening & Reconst.) (I-30 & I-40) Interstate 30 Planning and Environmental Linkages Study

Pulaski County

#### Senator Elliot:

The Arkansas State Highway and Transportation Department will hold a public meeting in Little Rock to discuss and present transportation solutions for the Interstate 30 Planning and Environmental Linkages (PEL) study. The study area includes I-30 in Little Rock and North Little Rock from I-40 to I-530, including the Arkansas River Bridge, as well as I-40 from JFK Boulevard to Highway 67.

This meeting will present information on the evaluation and screening of the Reasonable Alternatives (that were presented at the public meeting on January 29, 2015) and the resulting PEL Recommendation(s). The PEL Recommendation(s) will be further refined during the NEPA process. The meeting will be held on Thursday, April 16, 2015 from 4 p.m. – 7 p.m. at the Horace Mann Arts and Science Magnet Middle School (Cafeteria), 1000 East Roosevelt Road, Little Rock.

This "open house" meeting is for the public to view maps and exhibits, ask questions, and provide input on the study. You are invited and encouraged to attend this meeting and offer your views concerning the project. Any publicity you might give this meeting is appreciated.

If you have any questions, please contact Ms. Keli Wyle, P.E., at (501) 569-2247, Keli.Wylie@ahtd.ar.gov or Mr. Earl Mott, P.E., Garver at (501) 537-3258, wemott@garverusa.com.

Sincerely,

Scott E. Bennett, P.E.

Director of Highways and Transportation

### TRANSPORTATION DEPARTMENT

Scott E. Bennett, P.E.

Director

Telephone: (501) 569-2000

Voice/TTY: 711





P.O. Box 2261 Little Rock, AR 72203-2261 Telefax: (501) 569-2400 www.ArkansasHighways.com

March 19, 2015

Senator Jane English Arkansas State Senate, District 34 2401 Lakeview Rd., L-2 North Little Rock, AR 72116

SUBJECT: Notice of I-30 and I-40 Public Meeting in Little Rock

AHTD Job No. CA0602

I-530-Hwy. 67 (Widening & Reconst.) (I-30 & I-40)
Interstate 30 Planning and Environmental Linkages Study

Pulaski County

#### Senator English:

The Arkansas State Highway and Transportation Department will hold a public meeting in Little Rock to discuss and present transportation solutions for the Interstate 30 Planning and Environmental Linkages (PEL) study. The study area includes I-30 in Little Rock and North Little Rock from I-40 to I-530, including the Arkansas River Bridge, as well as I-40 from JFK Boulevard to Highway 67.

This meeting will present information on the evaluation and screening of the Reasonable Alternatives (that were presented at the public meeting on January 29, 2015) and the resulting PEL Recommendation(s). The PEL Recommendation(s) will be further refined during the NEPA process. The meeting will be held on Thursday, April 16, 2015 from 4 p.m. – 7 p.m. at the Horace Mann Arts and Science Magnet Middle School (Cafeteria), 1000 East Roosevelt Road, Little Rock.

This "open house" meeting is for the public to view maps and exhibits, ask questions, and provide input on the study. You are invited and encouraged to attend this meeting and offer your views concerning the project. Any publicity you might give this meeting is appreciated.

If you have any questions, please contact Ms. Keli Wyle, P.E., at (501) 569-2247, Keli.Wylie@ahtd.ar.gov or Mr. Earl Mott, P.E., Garver at (501) 537-3258, wemott@garverusa.com.

Sincerely,

Scott E. Bennett, P.E.

Director of Highways and Transportation

### TRANSPORTATION DEPARTMENT

Scott E. Bennett, P.E.

Director

Telephone: (501) 569-2000

Voice/TTY: 711





P.O. Box 2261 Little Rock, AR 72203-2261 Telefax: (501) 569-2400 www.ArkansasHighways.com

March 19, 2015

Senator Jeremy Hutchinson Arkansas State Senate, District 33 201 East North Street Benton, AR 72015

SUBJECT: Notice of I-30 and I-40 Public Meeting in Little Rock

AHTD Job No. CA0602

I-530-Hwy. 67 (Widening & Reconst.) (I-30 & I-40)

Interstate 30 Planning and Environmental Linkages Study

Pulaski County

#### Senator Hutchinson:

The Arkansas State Highway and Transportation Department will hold a public meeting in Little Rock to discuss and present transportation solutions for the Interstate 30 Planning and Environmental Linkages (PEL) study. The study area includes I-30 in Little Rock and North Little Rock from I-40 to I-530, including the Arkansas River Bridge, as well as I-40 from JFK Boulevard to Highway 67.

This meeting will present information on the evaluation and screening of the Reasonable Alternatives (that were presented at the public meeting on January 29, 2015) and the resulting PEL Recommendation(s). The PEL Recommendation(s) will be further refined during the NEPA process. The meeting will be held on Thursday, April 16, 2015 from 4 p.m. – 7 p.m. at the Horace Mann Arts and Science Magnet Middle School (Cafeteria), 1000 East Roosevelt Road, Little Rock.

This "open house" meeting is for the public to view maps and exhibits, ask questions, and provide input on the study. You are invited and encouraged to attend this meeting and offer your views concerning the project. Any publicity you might give this meeting is appreciated.

If you have any questions, please contact Ms. Keli Wyle, P.E., at (501) 569-2247, Keli.Wylie@ahtd.ar.gov or Mr. Earl Mott, P.E., Garver at (501) 537-3258, wemott@garverusa.com.

Sincerely,

Scott E. Bennett, P.E.

Director of Highways and Transportation

### TRANSPORTATION DEPARTMENT

Scott E. Bennett, P.E.

Director

Telephone: (501) 569-2000

Voice/TTY: 711





P.O. Box 2261 Little Rock, AR 72203-2261 Telefax: (501) 569-2400 www.ArkansasHighways.com

March 19, 2015

Senator David Edward Johnson Arkansas State Senate, District 32 Room 320, State Capitol Little Rock, AR 72201

SUBJECT: Notice of I-30 and I-40 Public Meeting in Little Rock

AHTD Job No. CA0602

I-530-Hwy. 67 (Widening & Reconst.) (I-30 & I-40)

Interstate 30 Planning and Environmental Linkages Study

Pulaski County

#### Senator Johnson:

The Arkansas State Highway and Transportation Department will hold a public meeting in Little Rock to discuss and present transportation solutions for the Interstate 30 Planning and Environmental Linkages (PEL) study. The study area includes I-30 in Little Rock and North Little Rock from I-40 to I-530, including the Arkansas River Bridge, as well as I-40 from JFK Boulevard to Highway 67.

This meeting will present information on the evaluation and screening of the Reasonable Alternatives (that were presented at the public meeting on January 29, 2015) and the resulting PEL Recommendation(s). The PEL Recommendation(s) will be further refined during the NEPA process. The meeting will be held on Thursday, April 16, 2015 from 4 p.m. – 7 p.m. at the Horace Mann Arts and Science Magnet Middle School (Cafeteria), 1000 East Roosevelt Road, Little Rock.

This "open house" meeting is for the public to view maps and exhibits, ask questions, and provide input on the study. You are invited and encouraged to attend this meeting and offer your views concerning the project. Any publicity you might give this meeting is appreciated.

If you have any questions, please contact Ms. Keli Wyle, P.E., at (501) 569-2247, Keli.Wylie@ahtd.ar.gov or Mr. Earl Mott, P.E., Garver at (501) 537-3258, wemott@garverusa.com.

Sincerely,

Scott E. Bennett, P.E.

Director of Highways and Transportation

### TRANSPORTATION DEPARTMENT

Scott E. Bennett, P.E.

Director

Telephone: (501) 569-2000

Voice/TTY: 711





P.O. Box 2261 Little Rock, AR 72203-2261 Telefax: (501) 569-2400 www.ArkansasHighways.com

March 19, 2015

Senator David Sanders Arkansas State Senate, District 15 Room 320 State Capitol Little Rock, AR 72201

SUBJECT: Notice of I-30 and I-40 Public Meeting in Little Rock

AHTD Job No. CA0602

I-530-Hwy. 67 (Widening & Reconst.) (I-30 & I-40)

Interstate 30 Planning and Environmental Linkages Study

Pulaski County

#### Senator Sanders:

The Arkansas State Highway and Transportation Department will hold a public meeting in Little Rock to discuss and present transportation solutions for the Interstate 30 Planning and Environmental Linkages (PEL) study. The study area includes I-30 in Little Rock and North Little Rock from I-40 to I-530, including the Arkansas River Bridge, as well as I-40 from JFK Boulevard to Highway 67.

This meeting will present information on the evaluation and screening of the Reasonable Alternatives (that were presented at the public meeting on January 29, 2015) and the resulting PEL Recommendation(s). The PEL Recommendation(s) will be further refined during the NEPA process. The meeting will be held on Thursday, April 16, 2015 from 4 p.m. – 7 p.m. at the Horace Mann Arts and Science Magnet Middle School (Cafeteria), 1000 East Roosevelt Road, Little Rock.

This "open house" meeting is for the public to view maps and exhibits, ask questions, and provide input on the study. You are invited and encouraged to attend this meeting and offer your views concerning the project. Any publicity you might give this meeting is appreciated.

If you have any questions, please contact Ms. Keli Wyle, P.E., at (501) 569-2247, Keli.Wylie@ahtd.ar.gov or Mr. Earl Mott, P.E., Garver at (501) 537-3258, wemott@garverusa.com.

Sincerely,

Scott E. Bennett, P.E.

Director of Highways and Transportation

### TRANSPORTATION DEPARTMENT

Scott E. Bennett, P.E.

Director

Telephone: (501) 569-2000

Voice/TTY: 711





P.O. Box 2261 Little Rock, AR 72203-2261 Telefax: (501) 569-2400 www.ArkansasHighways.com

March 19, 2015

Senator Eddie Joe Williams Arkansas State Senate, District 29 401 Cobblestone Drive Cabot, AR 72023

SUBJECT: Notice of I-30 and I-40 Public Meeting in Little Rock

AHTD Job No. CA0602

I-530-Hwy. 67 (Widening & Reconst.) (I-30 & I-40)

Interstate 30 Planning and Environmental Linkages Study

Pulaski County

#### Senator Williams:

The Arkansas State Highway and Transportation Department will hold a public meeting in Little Rock to discuss and present transportation solutions for the Interstate 30 Planning and Environmental Linkages (PEL) study. The study area includes I-30 in Little Rock and North Little Rock from I-40 to I-530, including the Arkansas River Bridge, as well as I-40 from JFK Boulevard to Highway 67.

This meeting will present information on the evaluation and screening of the Reasonable Alternatives (that were presented at the public meeting on January 29, 2015) and the resulting PEL Recommendation(s). The PEL Recommendation(s) will be further refined during the NEPA process. The meeting will be held on Thursday, April 16, 2015 from 4 p.m. – 7 p.m. at the Horace Mann Arts and Science Magnet Middle School (Cafeteria), 1000 East Roosevelt Road, Little Rock.

This "open house" meeting is for the public to view maps and exhibits, ask questions, and provide input on the study. You are invited and encouraged to attend this meeting and offer your views concerning the project. Any publicity you might give this meeting is appreciated.

If you have any questions, please contact Ms. Keli Wyle, P.E., at (501) 569-2247, Keli.Wylie@ahtd.ar.gov or Mr. Earl Mott, P.E., Garver at (501) 537-3258, wemott@garverusa.com.

Sincerely,

Scott E. Bennett, P.E.

Director of Highways and Transportation

### TRANSPORTATION DEPARTMENT

Scott E. Bennett, P.E.

Director

Telephone: (501) 569-2000

Voice/TTY: 711





P.O. Box 2261 Little Rock, AR 72203-2261 Telefax: (501) 569-2400 www.ArkansasHighways.com

March 19, 2015

Mr. Bill Henry Traffic Engineering Manager, City of Little Rock 621 S. Broadway St. Little Rock, AR 72201

SUBJECT: Notice of I-30 and I-40 Public Meeting in Little Rock

AHTD Job No. CA0602

I-530-Hwy. 67 (Widening & Reconst.) (I-30 & I-40)
Interstate 30 Planning and Environmental Linkages Study

Pulaski County

Mr. Henry:

The Arkansas State Highway and Transportation Department will hold a public meeting in Little Rock to discuss and present transportation solutions for the Interstate 30 Planning and Environmental Linkages (PEL) study. The study area includes I-30 in Little Rock and North Little Rock from I-40 to I-530, including the Arkansas River Bridge, as well as I-40 from JFK Boulevard to Highway 67.

This meeting will present information on the evaluation and screening of the Reasonable Alternatives (that were presented at the public meeting on January 29, 2015) and the resulting PEL Recommendation(s). The PEL Recommendation(s) will be further refined during the NEPA process. The meeting will be held on Thursday, April 16, 2015 from 4 p.m. – 7 p.m. at the Horace Mann Arts and Science Magnet Middle School (Cafeteria), 1000 East Roosevelt Road, Little Rock.

This "open house" meeting is for the public to view maps and exhibits, ask questions, and provide input on the study. You are invited and encouraged to attend this meeting and offer your views concerning the project. Any publicity you might give this meeting is appreciated.

If you have any questions, please contact Ms. Keli Wyle, P.E., at (501) 569-2247, Keli.Wylie@ahtd.ar.gov or Mr. Earl Mott, P.E., Garver at (501) 537-3258, wemott@garverusa.com.

Sincerely,

Scott E. Bennett, P.E.

Director of Highways and Transportation

### TRANSPORTATION DEPARTMENT

Scott E. Bennett, P.E.

Director

Telephone: (501) 569-2000

Voice/TTY: 711





P.O. Box 2261 Little Rock, AR 72203-2261 Telefax: (501) 569-2400 www.ArkansasHighways.com

March 19, 2015

Mr. Chris Wilbourn
Traffic Services, City of North Little Rock
1112 Sycamore
North Little Rock, AR 72114

SUBJECT: Notice of I-30 and I-40 Public Meeting in Little Rock

AHTD Job No. CA0602

I-530-Hwy. 67 (Widening & Reconst.) (I-30 & I-40)

Interstate 30 Planning and Environmental Linkages Study

Pulaski County

Mr. Wilbourn:

The Arkansas State Highway and Transportation Department will hold a public meeting in Little Rock to discuss and present transportation solutions for the Interstate 30 Planning and Environmental Linkages (PEL) study. The study area includes I-30 in Little Rock and North Little Rock from I-40 to I-530, including the Arkansas River Bridge, as well as I-40 from JFK Boulevard to Highway 67.

This meeting will present information on the evaluation and screening of the Reasonable Alternatives (that were presented at the public meeting on January 29, 2015) and the resulting PEL Recommendation(s). The PEL Recommendation(s) will be further refined during the NEPA process. The meeting will be held on Thursday, April 16, 2015 from 4 p.m. – 7 p.m. at the Horace Mann Arts and Science Magnet Middle School (Cafeteria), 1000 East Roosevelt Road, Little Rock.

This "open house" meeting is for the public to view maps and exhibits, ask questions, and provide input on the study. You are invited and encouraged to attend this meeting and offer your views concerning the project. Any publicity you might give this meeting is appreciated.

If you have any questions, please contact Ms. Keli Wyle, P.E., at (501) 569-2247, Keli.Wylie@ahtd.ar.gov or Mr. Earl Mott, P.E., Garver at (501) 537-3258, wemott@garverusa.com.

Sincerely,

Scott E. Bennett, P.E.

Director of Highways and Transportation

### TRANSPORTATION DEPARTMENT

Scott E. Bennett, P.E.

Director

Telephone: (501) 569-2000

Voice/TTY: 711





P.O. Box 2261 Little Rock, AR 72203-2261 Telefax: (501) 569-2400 www.ArkansasHighways.com

March 19, 2015

Representative French Hill U.S. Representative, District 2 P.O. Box 7841 Little Rock, AR 72217

SUBJECT: Notice of I-30 and I-40 Public Meeting in Little Rock

AHTD Job No. CA0602

I-530-Hwy. 67 (Widening & Reconst.) (I-30 & I-40)
Interstate 30 Planning and Environmental Linkages Study

Pulaski County

#### Representative Hill:

The Arkansas State Highway and Transportation Department will hold a public meeting in Little Rock to discuss and present transportation solutions for the Interstate 30 Planning and Environmental Linkages (PEL) study. The study area includes I-30 in Little Rock and North Little Rock from I-40 to I-530, including the Arkansas River Bridge, as well as I-40 from JFK Boulevard to Highway 67.

This meeting will present information on the evaluation and screening of the Reasonable Alternatives (that were presented at the public meeting on January 29, 2015) and the resulting PEL Recommendation(s). The PEL Recommendation(s) will be further refined during the NEPA process. The meeting will be held on Thursday, April 16, 2015 from 4 p.m. – 7 p.m. at the Horace Mann Arts and Science Magnet Middle School (Cafeteria), 1000 East Roosevelt Road, Little Rock.

This "open house" meeting is for the public to view maps and exhibits, ask questions, and provide input on the study. You are invited and encouraged to attend this meeting and offer your views concerning the project. Any publicity you might give this meeting is appreciated.

If you have any questions, please contact Ms. Keli Wyle, P.E., at (501) 569-2247, Keli.Wylie@ahtd.ar.gov or Mr. Earl Mott, P.E., Garver at (501) 537-3258, wemott@garverusa.com.

Sincerely,

Scott E. Bennett, P.E.

Director of Highways and Transportation

### TRANSPORTATION DEPARTMENT

Scott E. Bennett, P.E.

Director

Telephone: (501) 569-2000

Voice/TTY: 711





P.O. Box 2261 Little Rock, AR 72203-2261 Telefax: (501) 569-2400 www.ArkansasHighways.com

March 19, 2015

Senator John Boozman United States Senate 1401 W. Capitol Plaza F Little Rock, AR 72201

SUBJECT: Notice of I-30 and I-40 Public Meeting in Little Rock

AHTD Job No. CA0602

I-530-Hwy. 67 (Widening & Reconst.) (I-30 & I-40)

Interstate 30 Planning and Environmental Linkages Study

Pulaski County

#### Senator Boozman:

The Arkansas State Highway and Transportation Department will hold a public meeting in Little Rock to discuss and present transportation solutions for the Interstate 30 Planning and Environmental Linkages (PEL) study. The study area includes I-30 in Little Rock and North Little Rock from I-40 to I-530, including the Arkansas River Bridge, as well as I-40 from JFK Boulevard to Highway 67.

This meeting will present information on the evaluation and screening of the Reasonable Alternatives (that were presented at the public meeting on January 29, 2015) and the resulting PEL Recommendation(s). The PEL Recommendation(s) will be further refined during the NEPA process. The meeting will be held on Thursday, April 16, 2015 from 4 p.m. – 7 p.m. at the Horace Mann Arts and Science Magnet Middle School (Cafeteria), 1000 East Roosevelt Road, Little Rock.

This "open house" meeting is for the public to view maps and exhibits, ask questions, and provide input on the study. You are invited and encouraged to attend this meeting and offer your views concerning the project. Any publicity you might give this meeting is appreciated.

If you have any questions, please contact Ms. Keli Wyle, P.E., at (501) 569-2247, Keli.Wylie@ahtd.ar.gov or Mr. Earl Mott, P.E., Garver at (501) 537-3258, wemott@garverusa.com.

Sincerely,

Scott E. Bennett, P.E.

Director of Highways and Transportation

### TRANSPORTATION DEPARTMENT

Scott E. Bennett, P.E.

Director

Telephone: (501) 569-2000

Voice/TTY: 711





P.O. Box 2261 Little Rock, AR 72203-2261 Telefax: (501) 569-2400 www.ArkansasHighways.com

March 19, 2015

Senator Tom Cotton United States Senate PO Box 7839 Little Rock, AR 72217

SUBJECT: Notice of I-30 and I-40 Public Meeting in Little Rock

AHTD Job No. CA0602

I-530-Hwy. 67 (Widening & Reconst.) (I-30 & I-40)
Interstate 30 Planning and Environmental Linkages Study

Pulaski County

#### Senator Cotton:

The Arkansas State Highway and Transportation Department will hold a public meeting in Little Rock to discuss and present transportation solutions for the Interstate 30 Planning and Environmental Linkages (PEL) study. The study area includes I-30 in Little Rock and North Little Rock from I-40 to I-530, including the Arkansas River Bridge, as well as I-40 from JFK Boulevard to Highway 67.

This meeting will present information on the evaluation and screening of the Reasonable Alternatives (that were presented at the public meeting on January 29, 2015) and the resulting PEL Recommendation(s). The PEL Recommendation(s) will be further refined during the NEPA process. The meeting will be held on Thursday, April 16, 2015 from 4 p.m. – 7 p.m. at the Horace Mann Arts and Science Magnet Middle School (Cafeteria), 1000 East Roosevelt Road, Little Rock.

This "open house" meeting is for the public to view maps and exhibits, ask questions, and provide input on the study. You are invited and encouraged to attend this meeting and offer your views concerning the project. Any publicity you might give this meeting is appreciated.

If you have any questions, please contact Ms. Keli Wyle, P.E., at (501) 569-2247, Keli.Wylie@ahtd.ar.gov or Mr. Earl Mott, P.E., Garver at (501) 537-3258, wemott@garverusa.com.

Sincerely,

Scott E. Bennett, P.E.

Director of Highways and Transportation

### TRANSPORTATION DEPARTMENT

Scott E. Bennett, P.E.

Director

Telephone: (501) 569-2000

Voice/TTY: 711





P.O. Box 2261 Little Rock, AR 72203-2261 Telefax: (501) 569-2400 www.ArkansasHighways.com

March 19, 2015

Josh Mesker Office of Congressman French Hill 1501 N. University, Suite 150 Little Rock, AR 72207

SUBJECT: Notice of I-30 and I-40 Public Meeting in Little Rock

AHTD Job No. CA0602

I-530-Hwy. 67 (Widening & Reconst.) (I-30 & I-40)

Interstate 30 Planning and Environmental Linkages Study

Pulaski County

Mr. Mesker:

The Arkansas State Highway and Transportation Department will hold a public meeting in Little Rock to discuss and present transportation solutions for the Interstate 30 Planning and Environmental Linkages (PEL) study. The study area includes I-30 in Little Rock and North Little Rock from I-40 to I-530, including the Arkansas River Bridge, as well as I-40 from JFK Boulevard to Highway 67.

This meeting will present information on the evaluation and screening of the Reasonable Alternatives (that were presented at the public meeting on January 29, 2015) and the resulting PEL Recommendation(s). The PEL Recommendation(s) will be further refined during the NEPA process. The meeting will be held on Thursday, April 16, 2015 from 4 p.m. – 7 p.m. at the Horace Mann Arts and Science Magnet Middle School (Cafeteria), 1000 East Roosevelt Road, Little Rock.

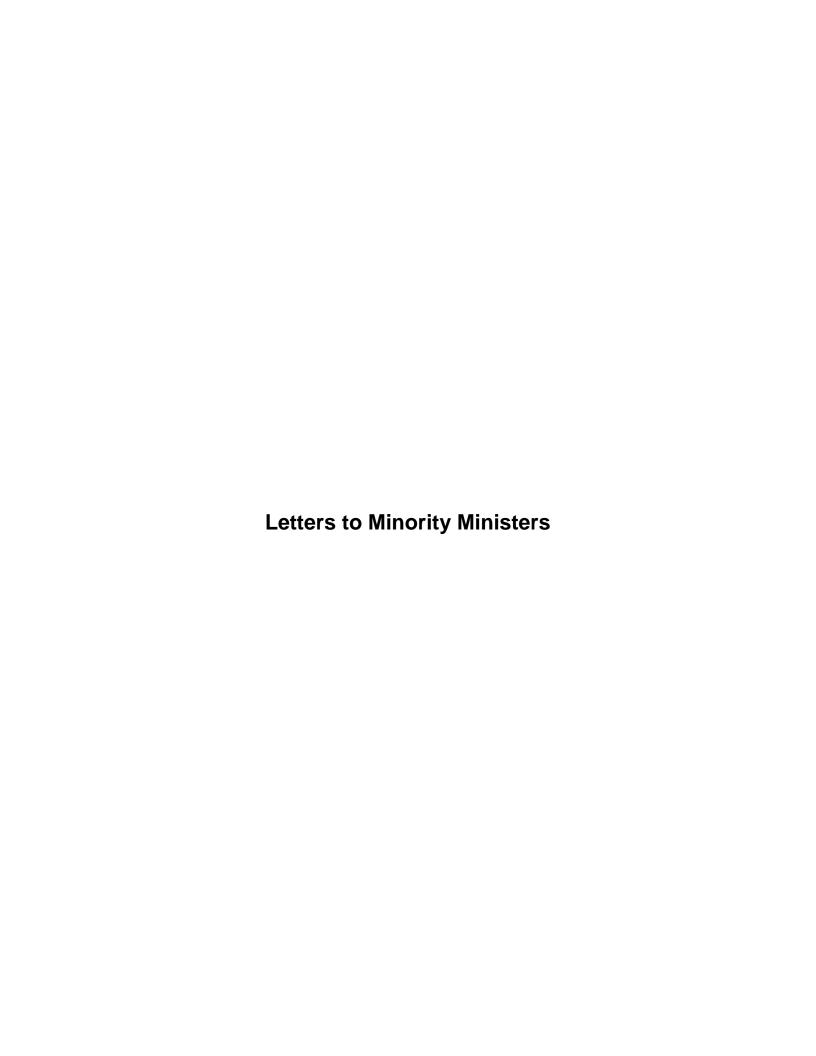
This "open house" meeting is for the public to view maps and exhibits, ask questions, and provide input on the study. You are invited and encouraged to attend this meeting and offer your views concerning the project. Any publicity you might give this meeting is appreciated.

If you have any questions, please contact Ms. Keli Wyle, P.E., at (501) 569-2247, Keli.Wylie@ahtd.ar.gov or Mr. Earl Mott, P.E., Garver at (501) 537-3258, wemott@garverusa.com.

Sincerely,

Scott E. Bennett, P.E.

Director of Highways and Transportation



## TRANSPORTATION DEPARTMENT

Scott E. Bennett, P.E.

Director

Telephone: (501) 569-2000

Voice/TTY: 711





P.O. Box 2261 Little Rock, AR 72203-2261 Telefax: (501) 569-2400 www.ArkansasHighways.com

March 30, 2015

Samaritan Hill Baptist Church 1001 E 13th St North Little Rock, AR 72114

SUBJECT: Notice of I-30 and I-40 Public Meeting in Little Rock

AHTD Job No. CA0602

I-530-Hwy.67 (Widening & Reconst.) (I-30 & I-40)
I-30 Planning and Environmental Linkages Study

Pulaski County

Greetings:

The Arkansas State Highway and Transportation Department will hold a public meeting in North Little Rock to discuss and present transportation solutions for the Interstate 30 Planning and Environmental Linkages (PEL) study. The study area includes I-30 in Little Rock and North Little Rock from I-40 to I-530, including the Arkansas River Bridge, as well as I-40 from JFK Boulevard to Highway 67.

This meeting will present information on the evaluation and screening of the Reasonable Alternatives (that were presented at the public meeting on January 29, 2015) and the resulting PEL Recommendation(s). The PEL Recommendation(s) will be further refined during the NEPA process. The meeting will be held on Thursday, April 16, 2015 from 4 p.m. – 7 p.m. at the Horace Mann Arts and Science Magnet Middle School (Cafeteria), 1000 East Roosevelt Road, Little Rock.

This "open house" meeting is for the public to view maps and exhibits, ask questions, and provide input on the study. This information may be of interest to the members of your congregation, especially those whom may be affected by this project, and your announcement will increase interest in highway development in general. Thank you for your consideration. If you have any questions, please contact info@ConnectingArkansasProgram.com or call 501-255-1519.

Sincerely,

Scott E. Bennett, P.E.

Director of Highways and Transportation

## TRANSPORTATION DEPARTMENT

Scott E. Bennett, P.E.

Director

Telephone: (501) 569-2000

Voice/TTY: 711





P.O. Box 2261 Little Rock, AR 72203-2261 Telefax: (501) 569-2400 www.ArkansasHighways.com

March 30, 2015

River City Ministry 1021 E Washington Ave North Little Rock, AR 72114

SUBJECT: Notice of I-30 and I-40 Public Meeting in Little Rock

AHTD Job No. CA0602

I-530-Hwy.67 (Widening & Reconst.) (I-30 & I-40) I-30 Planning and Environmental Linkages Study

Pulaski County

Greetings:

The Arkansas State Highway and Transportation Department will hold a public meeting in North Little Rock to discuss and present transportation solutions for the Interstate 30 Planning and Environmental Linkages (PEL) study. The study area includes I-30 in Little Rock and North Little Rock from I-40 to I-530, including the Arkansas River Bridge, as well as I-40 from JFK Boulevard to Highway 67.

This meeting will present information on the evaluation and screening of the Reasonable Alternatives (that were presented at the public meeting on January 29, 2015) and the resulting PEL Recommendation(s). The PEL Recommendation(s) will be further refined during the NEPA process. The meeting will be held on Thursday, April 16, 2015 from 4 p.m. – 7 p.m. at the Horace Mann Arts and Science Magnet Middle School (Cafeteria), 1000 East Roosevelt Road, Little Rock.

This "open house" meeting is for the public to view maps and exhibits, ask questions, and provide input on the study. This information may be of interest to the members of your congregation, especially those whom may be affected by this project, and your announcement will increase interest in highway development in general. Thank you for your consideration. If you have any questions, please contact info@ConnectingArkansasProgram.com or call 501-255-1519.

Sincerely,

Scott E. Bennett. P.E.

Director of Highways and Transportation

## TRANSPORTATION DEPARTMENT

Scott E. Bennett, P.E.

Director

Telephone: (501) 569-2000

Voice/TTY: 711





P.O. Box 2261 Little Rock, AR 72203-2261 Telefax: (501) 569-2400 www.ArkansasHighways.com

March 30, 2015

Morning Star Baptist Church 105 N. Smothers St North Little Rock, AR 72114

SUBJECT: Notice of I-30 and I-40 Public Meeting in Little Rock

AHTD Job No. CA0602

I-530-Hwy.67 (Widening & Reconst.) (I-30 & I-40) I-30 Planning and Environmental Linkages Study

Pulaski County

Greetings:

The Arkansas State Highway and Transportation Department will hold a public meeting in North Little Rock to discuss and present transportation solutions for the Interstate 30 Planning and Environmental Linkages (PEL) study. The study area includes I-30 in Little Rock and North Little Rock from I-40 to I-530, including the Arkansas River Bridge, as well as I-40 from JFK Boulevard to Highway 67.

This meeting will present information on the evaluation and screening of the Reasonable Alternatives (that were presented at the public meeting on January 29, 2015) and the resulting PEL Recommendation(s). The PEL Recommendation(s) will be further refined during the NEPA process. The meeting will be held on Thursday, April 16, 2015 from 4 p.m. – 7 p.m. at the Horace Mann Arts and Science Magnet Middle School (Cafeteria), 1000 East Roosevelt Road, Little Rock.

This "open house" meeting is for the public to view maps and exhibits, ask questions, and provide input on the study. This information may be of interest to the members of your congregation, especially those whom may be affected by this project, and your announcement will increase interest in highway development in general. Thank you for your consideration. If you have any questions, please contact info@ConnectingArkansasProgram.com or call 501-255-1519.

Sincerely,

Scott E. Bennett, P.E.

Director of Highways and Transportation

## TRANSPORTATION DEPARTMENT

Scott E. Bennett, P.E.

Director

Telephone: (501) 569-2000

Voice/TTY: 711





P.O. Box 2261 Little Rock, AR 72203-2261 Telefax: (501) 569-2400 www.ArkansasHighways.com

March 30, 2015

New Calvary Temple Church of God in Christ 1120 Bishop Lindsey Ave North Little Rock, AR 72114

SUBJECT: Notice of I-30 and I-40 Public Meeting in Little Rock

AHTD Job No. CA0602

I-530-Hwy.67 (Widening & Reconst.) (I-30 & I-40) I-30 Planning and Environmental Linkages Study

Pulaski County

Greetings:

The Arkansas State Highway and Transportation Department will hold a public meeting in North Little Rock to discuss and present transportation solutions for the Interstate 30 Planning and Environmental Linkages (PEL) study. The study area includes I-30 in Little Rock and North Little Rock from I-40 to I-530, including the Arkansas River Bridge, as well as I-40 from JFK Boulevard to Highway 67.

This meeting will present information on the evaluation and screening of the Reasonable Alternatives (that were presented at the public meeting on January 29, 2015) and the resulting PEL Recommendation(s). The PEL Recommendation(s) will be further refined during the NEPA process. The meeting will be held on Thursday, April 16, 2015 from 4 p.m. – 7 p.m. at the Horace Mann Arts and Science Magnet Middle School (Cafeteria), 1000 East Roosevelt Road, Little Rock.

This "open house" meeting is for the public to view maps and exhibits, ask questions, and provide input on the study. This information may be of interest to the members of your congregation, especially those whom may be affected by this project, and your announcement will increase interest in highway development in general. Thank you for your consideration. If you have any questions, please contact info@ConnectingArkansasProgram.com or call 501-255-1519.

Sincerely,

Scott E. Bennett, P.E.

Director of Highways and Transportation

lot of bennet

## TRANSPORTATION DEPARTMENT

Scott E. Bennett, P.E.

Director

Telephone: (501) 569-2000

Voice/TTY: 711





P.O. Box 2261 Little Rock, AR 72203-2261 Telefax: (501) 569-2400 www.ArkansasHighways.com

March 30, 2015

Immanuel Outreach Church Ministries 1123 Welch St Little Rock, AR 72202

SUBJECT: Notice of I-30 and I-40 Public Meeting in Little Rock

AHTD Job No. CA0602

I-530-Hwy.67 (Widening & Reconst.) (I-30 & I-40) I-30 Planning and Environmental Linkages Study

Pulaski County

Greetings:

The Arkansas State Highway and Transportation Department will hold a public meeting in North Little Rock to discuss and present transportation solutions for the Interstate 30 Planning and Environmental Linkages (PEL) study. The study area includes I-30 in Little Rock and North Little Rock from I-40 to I-530, including the Arkansas River Bridge, as well as I-40 from JFK Boulevard to Highway 67.

This meeting will present information on the evaluation and screening of the Reasonable Alternatives (that were presented at the public meeting on January 29, 2015) and the resulting PEL Recommendation(s). The PEL Recommendation(s) will be further refined during the NEPA process. The meeting will be held on Thursday, April 16, 2015 from 4 p.m. – 7 p.m. at the Horace Mann Arts and Science Magnet Middle School (Cafeteria), 1000 East Roosevelt Road, Little Rock.

This "open house" meeting is for the public to view maps and exhibits, ask questions, and provide input on the study. This information may be of interest to the members of your congregation, especially those whom may be affected by this project, and your announcement will increase interest in highway development in general. Thank you for your consideration. If you have any questions, please contact info@ConnectingArkansasProgram.com or call 501-255-1519.

Sincerely,

Scott E. Bennett. P.E.

Director of Highways and Transportation

## TRANSPORTATION DEPARTMENT

Scott E. Bennett, P.E.

Director

Telephone: (501) 569-2000

Voice/TTY: 711





P.O. Box 2261 Little Rock, AR 72203-2261 Telefax: (501) 569-2400 www.ArkansasHighways.com

March 30, 2015

Friendly Chapel Church of The Nazarene 116 S Pine St North Little Rock, AR 72114

SUBJECT: Notice of I-30 and I-40 Public Meeting in Little Rock

AHTD Job No. CA0602

I-530-Hwy.67 (Widening & Reconst.) (I-30 & I-40) I-30 Planning and Environmental Linkages Study

Pulaski County

Greetings:

The Arkansas State Highway and Transportation Department will hold a public meeting in North Little Rock to discuss and present transportation solutions for the Interstate 30 Planning and Environmental Linkages (PEL) study. The study area includes I-30 in Little Rock and North Little Rock from I-40 to I-530, including the Arkansas River Bridge, as well as I-40 from JFK Boulevard to Highway 67.

This meeting will present information on the evaluation and screening of the Reasonable Alternatives (that were presented at the public meeting on January 29, 2015) and the resulting PEL Recommendation(s). The PEL Recommendation(s) will be further refined during the NEPA process. The meeting will be held on Thursday, April 16, 2015 from 4 p.m. – 7 p.m. at the Horace Mann Arts and Science Magnet Middle School (Cafeteria), 1000 East Roosevelt Road, Little Rock.

This "open house" meeting is for the public to view maps and exhibits, ask questions, and provide input on the study. This information may be of interest to the members of your congregation, especially those whom may be affected by this project, and your announcement will increase interest in highway development in general. Thank you for your consideration. If you have any questions, please contact info@ConnectingArkansasProgram.com or call 501-255-1519.

Sincerely,

Scott E. Bennett, P.E.

Director of Highways and Transportation

## TRANSPORTATION DEPARTMENT

Scott E. Bennett, P.E.

Director

Telephone: (501) 569-2000

Voice/TTY: 711





P.O. Box 2261 Little Rock, AR 72203-2261 Telefax: (501) 569-2400 www.ArkansasHighways.com

March 30, 2015

Shiloh Baptist Church 1200 Hanger St Little Rock, AR 72202

SUBJECT: Notice of I-30 and I-40 Public Meeting in Little Rock

AHTD Job No. CA0602

I-530-Hwy.67 (Widening & Reconst.) (I-30 & I-40) I-30 Planning and Environmental Linkages Study

Pulaski County

Greetings:

The Arkansas State Highway and Transportation Department will hold a public meeting in North Little Rock to discuss and present transportation solutions for the Interstate 30 Planning and Environmental Linkages (PEL) study. The study area includes I-30 in Little Rock and North Little Rock from I-40 to I-530, including the Arkansas River Bridge, as well as I-40 from JFK Boulevard to Highway 67.

This meeting will present information on the evaluation and screening of the Reasonable Alternatives (that were presented at the public meeting on January 29, 2015) and the resulting PEL Recommendation(s). The PEL Recommendation(s) will be further refined during the NEPA process. The meeting will be held on Thursday, April 16, 2015 from 4 p.m. – 7 p.m. at the Horace Mann Arts and Science Magnet Middle School (Cafeteria), 1000 East Roosevelt Road, Little Rock.

This "open house" meeting is for the public to view maps and exhibits, ask questions, and provide input on the study. This information may be of interest to the members of your congregation, especially those whom may be affected by this project, and your announcement will increase interest in highway development in general. Thank you for your consideration. If you have any questions, please contact info@ConnectingArkansasProgram.com or call 501-255-1519.

Sincerely,

Scott E. Bennett, P.E.

Director of Highways and Transportation

## TRANSPORTATION DEPARTMENT

Scott E. Bennett, P.E.

Director

Telephone: (501) 569-2000

Voice/TTY: 711





P.O. Box 2261 Little Rock, AR 72203-2261 Telefax: (501) 569-2400 www.ArkansasHighways.com

March 30, 2015

Ward Chapel A.M.E. Church 1301 Hanger St Little Rock, AR 72202

SUBJECT: Notice of I-30 and I-40 Public Meeting in Little Rock

AHTD Job No. CA0602

I-530-Hwy.67 (Widening & Reconst.) (I-30 & I-40) I-30 Planning and Environmental Linkages Study

Pulaski County

Greetings:

The Arkansas State Highway and Transportation Department will hold a public meeting in North Little Rock to discuss and present transportation solutions for the Interstate 30 Planning and Environmental Linkages (PEL) study. The study area includes I-30 in Little Rock and North Little Rock from I-40 to I-530, including the Arkansas River Bridge, as well as I-40 from JFK Boulevard to Highway 67.

This meeting will present information on the evaluation and screening of the Reasonable Alternatives (that were presented at the public meeting on January 29, 2015) and the resulting PEL Recommendation(s). The PEL Recommendation(s) will be further refined during the NEPA process. The meeting will be held on Thursday, April 16, 2015 from 4 p.m. – 7 p.m. at the Horace Mann Arts and Science Magnet Middle School (Cafeteria), 1000 East Roosevelt Road, Little Rock.

This "open house" meeting is for the public to view maps and exhibits, ask questions, and provide input on the study. This information may be of interest to the members of your congregation, especially those whom may be affected by this project, and your announcement will increase interest in highway development in general. Thank you for your consideration. If you have any questions, please contact info@ConnectingArkansasProgram.com or call 501-255-1519.

Sincerely,

Scott E. Bennett, P.E.

Director of Highways and Transportation

## TRANSPORTATION DEPARTMENT

Scott E. Bennett, P.E.

Director

Telephone: (501) 569-2000

Voice/TTY: 711





P.O. Box 2261 Little Rock, AR 72203-2261 Telefax: (501) 569-2400 www.ArkansasHighways.com

March 30, 2015

Pilgrim Progress Baptist Church 1301 N Magnolia St North Little Rock, AR 72114

SUBJECT: Notice of I-30 and I-40 Public Meeting in Little Rock

AHTD Job No. CA0602

I-530-Hwy.67 (Widening & Reconst.) (I-30 & I-40) I-30 Planning and Environmental Linkages Study

Pulaski County

Greetings:

The Arkansas State Highway and Transportation Department will hold a public meeting in North Little Rock to discuss and present transportation solutions for the Interstate 30 Planning and Environmental Linkages (PEL) study. The study area includes I-30 in Little Rock and North Little Rock from I-40 to I-530, including the Arkansas River Bridge, as well as I-40 from JFK Boulevard to Highway 67.

This meeting will present information on the evaluation and screening of the Reasonable Alternatives (that were presented at the public meeting on January 29, 2015) and the resulting PEL Recommendation(s). The PEL Recommendation(s) will be further refined during the NEPA process. The meeting will be held on Thursday, April 16, 2015 from 4 p.m. – 7 p.m. at the Horace Mann Arts and Science Magnet Middle School (Cafeteria), 1000 East Roosevelt Road, Little Rock.

This "open house" meeting is for the public to view maps and exhibits, ask questions, and provide input on the study. This information may be of interest to the members of your congregation, especially those whom may be affected by this project, and your announcement will increase interest in highway development in general. Thank you for your consideration. If you have any questions, please contact info@ConnectingArkansasProgram.com or call 501-255-1519.

Sincerely,

Scott E. Bennett, P.E.

Director of Highways and Transportation

## TRANSPORTATION DEPARTMENT

Scott E. Bennett, P.E.

Director

Telephone: (501) 569-2000

Voice/TTY: 711





P.O. Box 2261 Little Rock, AR 72203-2261 Telefax: (501) 569-2400 www.ArkansasHighways.com

March 30, 2015

King Solomon Baptist Church 1304 Pine St North Little Rock, AR 72114

SUBJECT: Notice of I-30 and I-40 Public Meeting in Little Rock

AHTD Job No. CA0602

I-530-Hwy.67 (Widening & Reconst.) (I-30 & I-40)
I-30 Planning and Environmental Linkages Study

Pulaski County

Greetings:

The Arkansas State Highway and Transportation Department will hold a public meeting in North Little Rock to discuss and present transportation solutions for the Interstate 30 Planning and Environmental Linkages (PEL) study. The study area includes I-30 in Little Rock and North Little Rock from I-40 to I-530, including the Arkansas River Bridge, as well as I-40 from JFK Boulevard to Highway 67.

This meeting will present information on the evaluation and screening of the Reasonable Alternatives (that were presented at the public meeting on January 29, 2015) and the resulting PEL Recommendation(s). The PEL Recommendation(s) will be further refined during the NEPA process. The meeting will be held on Thursday, April 16, 2015 from 4 p.m. – 7 p.m. at the Horace Mann Arts and Science Magnet Middle School (Cafeteria), 1000 East Roosevelt Road, Little Rock.

This "open house" meeting is for the public to view maps and exhibits, ask questions, and provide input on the study. This information may be of interest to the members of your congregation, especially those whom may be affected by this project, and your announcement will increase interest in highway development in general. Thank you for your consideration. If you have any questions, please contact info@ConnectingArkansasProgram.com or call 501-255-1519.

Sincerely,

Scott E. Bennett, P.E.

Director of Highways and Transportation

## TRANSPORTATION DEPARTMENT

Scott E. Bennett, P.E.

Director

Telephone: (501) 569-2000

Voice/TTY: 711





P.O. Box 2261 Little Rock, AR 72203-2261 Telefax: (501) 569-2400 www.ArkansasHighways.com

March 30, 2015

House of Prayer Pentecostal Church 1400 E 10th St Little Rock, AR 72202

SUBJECT: Notice of I-30 and I-40 Public Meeting in Little Rock

AHTD Job No. CA0602

I-530-Hwy.67 (Widening & Reconst.) (I-30 & I-40) I-30 Planning and Environmental Linkages Study

Pulaski County

Greetings:

The Arkansas State Highway and Transportation Department will hold a public meeting in North Little Rock to discuss and present transportation solutions for the Interstate 30 Planning and Environmental Linkages (PEL) study. The study area includes I-30 in Little Rock and North Little Rock from I-40 to I-530, including the Arkansas River Bridge, as well as I-40 from JFK Boulevard to Highway 67.

This meeting will present information on the evaluation and screening of the Reasonable Alternatives (that were presented at the public meeting on January 29, 2015) and the resulting PEL Recommendation(s). The PEL Recommendation(s) will be further refined during the NEPA process. The meeting will be held on Thursday, April 16, 2015 from 4 p.m. – 7 p.m. at the Horace Mann Arts and Science Magnet Middle School (Cafeteria), 1000 East Roosevelt Road, Little Rock.

This "open house" meeting is for the public to view maps and exhibits, ask questions, and provide input on the study. This information may be of interest to the members of your congregation, especially those whom may be affected by this project, and your announcement will increase interest in highway development in general. Thank you for your consideration. If you have any questions, please contact info@ConnectingArkansasProgram.com or call 501-255-1519.

Sincerely,

Scott E. Bennett, P.E.

Director of Highways and Transportation

## TRANSPORTATION DEPARTMENT

Scott E. Bennett, P.E.

Director

Telephone: (501) 569-2000

Voice/TTY: 711





P.O. Box 2261 Little Rock, AR 72203-2261 Telefax: (501) 569-2400 www.ArkansasHighways.com

March 30, 2015

First Pentecostal Church 1401 Calvary Rd North Little Rock, AR 72116

SUBJECT: Notice of I-30 and I-40 Public Meeting in Little Rock

AHTD Job No. CA0602

I-530-Hwy.67 (Widening & Reconst.) (I-30 & I-40) I-30 Planning and Environmental Linkages Study

Pulaski County

Greetings:

The Arkansas State Highway and Transportation Department will hold a public meeting in North Little Rock to discuss and present transportation solutions for the Interstate 30 Planning and Environmental Linkages (PEL) study. The study area includes I-30 in Little Rock and North Little Rock from I-40 to I-530, including the Arkansas River Bridge, as well as I-40 from JFK Boulevard to Highway 67.

This meeting will present information on the evaluation and screening of the Reasonable Alternatives (that were presented at the public meeting on January 29, 2015) and the resulting PEL Recommendation(s). The PEL Recommendation(s) will be further refined during the NEPA process. The meeting will be held on Thursday, April 16, 2015 from 4 p.m. – 7 p.m. at the Horace Mann Arts and Science Magnet Middle School (Cafeteria), 1000 East Roosevelt Road, Little Rock.

This "open house" meeting is for the public to view maps and exhibits, ask questions, and provide input on the study. This information may be of interest to the members of your congregation, especially those whom may be affected by this project, and your announcement will increase interest in highway development in general. Thank you for your consideration. If you have any questions, please contact info@ConnectingArkansasProgram.com or call 501-255-1519.

Sincerely,

Scott E. Bennett. P.E.

Director of Highways and Transportation

## TRANSPORTATION DEPARTMENT

Scott E. Bennett, P.E.

Director

Telephone: (501) 569-2000

Voice/TTY: 711





P.O. Box 2261 Little Rock, AR 72203-2261 Telefax: (501) 569-2400 www.ArkansasHighways.com

March 30, 2015

McCabe Chapel United Methodist Church 1523 Pine St North Little Rock, AR 72114

SUBJECT: Notice of I-30 and I-40 Public Meeting in Little Rock

AHTD Job No. CA0602

I-530-Hwy.67 (Widening & Reconst.) (I-30 & I-40) I-30 Planning and Environmental Linkages Study

Pulaski County

Greetings:

The Arkansas State Highway and Transportation Department will hold a public meeting in North Little Rock to discuss and present transportation solutions for the Interstate 30 Planning and Environmental Linkages (PEL) study. The study area includes I-30 in Little Rock and North Little Rock from I-40 to I-530, including the Arkansas River Bridge, as well as I-40 from JFK Boulevard to Highway 67.

This meeting will present information on the evaluation and screening of the Reasonable Alternatives (that were presented at the public meeting on January 29, 2015) and the resulting PEL Recommendation(s). The PEL Recommendation(s) will be further refined during the NEPA process. The meeting will be held on Thursday, April 16, 2015 from 4 p.m. – 7 p.m. at the Horace Mann Arts and Science Magnet Middle School (Cafeteria), 1000 East Roosevelt Road, Little Rock.

This "open house" meeting is for the public to view maps and exhibits, ask questions, and provide input on the study. This information may be of interest to the members of your congregation, especially those whom may be affected by this project, and your announcement will increase interest in highway development in general. Thank you for your consideration. If you have any questions, please contact info@ConnectingArkansasProgram.com or call 501-255-1519.

Sincerely,

Scott E. Bennett. P.E.

Director of Highways and Transportation

## TRANSPORTATION DEPARTMENT

Scott E. Bennett, P.E.

Director

Telephone: (501) 569-2000

Voice/TTY: 711





P.O. Box 2261 Little Rock, AR 72203-2261 Telefax: (501) 569-2400 www.ArkansasHighways.com

March 30, 2015

Payne Chapel Ame Zion Church 1710 Rock St Little Rock, AR 72206

SUBJECT: Notice of I-30 and I-40 Public Meeting in Little Rock

AHTD Job No. CA0602

I-530-Hwy.67 (Widening & Reconst.) (I-30 & I-40) I-30 Planning and Environmental Linkages Study

Pulaski County

Greetings:

The Arkansas State Highway and Transportation Department will hold a public meeting in North Little Rock to discuss and present transportation solutions for the Interstate 30 Planning and Environmental Linkages (PEL) study. The study area includes I-30 in Little Rock and North Little Rock from I-40 to I-530, including the Arkansas River Bridge, as well as I-40 from JFK Boulevard to Highway 67.

This meeting will present information on the evaluation and screening of the Reasonable Alternatives (that were presented at the public meeting on January 29, 2015) and the resulting PEL Recommendation(s). The PEL Recommendation(s) will be further refined during the NEPA process. The meeting will be held on Thursday, April 16, 2015 from 4 p.m. – 7 p.m. at the Horace Mann Arts and Science Magnet Middle School (Cafeteria), 1000 East Roosevelt Road, Little Rock.

This "open house" meeting is for the public to view maps and exhibits, ask questions, and provide input on the study. This information may be of interest to the members of your congregation, especially those whom may be affected by this project, and your announcement will increase interest in highway development in general. Thank you for your consideration. If you have any questions, please contact info@ConnectingArkansasProgram.com or call 501-255-1519.

Sincerely,

Scott E. Bennett, P.E.

Director of Highways and Transportation

## TRANSPORTATION DEPARTMENT

Scott E. Bennett, P.E.

Director

Telephone: (501) 569-2000

Voice/TTY: 711





P.O. Box 2261 Little Rock, AR 72203-2261 Telefax: (501) 569-2400

www.ArkansasHighways.com

\_

March 30, 2015

Williams Temple Church of God in Christ 1723 Commerce St Little Rock, AR 72206

SUBJECT: Notice of I-30 and I-40 Public Meeting in Little Rock

AHTD Job No. CA0602

I-530-Hwy.67 (Widening & Reconst.) (I-30 & I-40) I-30 Planning and Environmental Linkages Study

Pulaski County

Greetings:

The Arkansas State Highway and Transportation Department will hold a public meeting in North Little Rock to discuss and present transportation solutions for the Interstate 30 Planning and Environmental Linkages (PEL) study. The study area includes I-30 in Little Rock and North Little Rock from I-40 to I-530, including the Arkansas River Bridge, as well as I-40 from JFK Boulevard to Highway 67.

This meeting will present information on the evaluation and screening of the Reasonable Alternatives (that were presented at the public meeting on January 29, 2015) and the resulting PEL Recommendation(s). The PEL Recommendation(s) will be further refined during the NEPA process. The meeting will be held on Thursday, April 16, 2015 from 4 p.m. – 7 p.m. at the Horace Mann Arts and Science Magnet Middle School (Cafeteria), 1000 East Roosevelt Road, Little Rock.

This "open house" meeting is for the public to view maps and exhibits, ask questions, and provide input on the study. This information may be of interest to the members of your congregation, especially those whom may be affected by this project, and your announcement will increase interest in highway development in general. Thank you for your consideration. If you have any questions, please contact info@ConnectingArkansasProgram.com or call 501-255-1519.

Sincerely,

Scott E. Bennett, P.E.

Director of Highways and Transportation

### TRANSPORTATION DEPARTMENT

Scott E. Bennett, P.E.

Director

Telephone: (501) 569-2000

Voice/TTY: 711





P.O. Box 2261 Little Rock, AR 72203-2261 Telefax: (501) 569-2400 www.ArkansasHighways.com

March 30, 2015

Metropolitan Baptist Church 1923 Commerce St Little Rock, AR 72206

SUBJECT: Notice of I-30 and I-40 Public Meeting in Little Rock

AHTD Job No. CA0602

I-530-Hwy.67 (Widening & Reconst.) (I-30 & I-40) I-30 Planning and Environmental Linkages Study

Pulaski County

Greetings:

The Arkansas State Highway and Transportation Department will hold a public meeting in North Little Rock to discuss and present transportation solutions for the Interstate 30 Planning and Environmental Linkages (PEL) study. The study area includes I-30 in Little Rock and North Little Rock from I-40 to I-530, including the Arkansas River Bridge, as well as I-40 from JFK Boulevard to Highway 67.

This meeting will present information on the evaluation and screening of the Reasonable Alternatives (that were presented at the public meeting on January 29, 2015) and the resulting PEL Recommendation(s). The PEL Recommendation(s) will be further refined during the NEPA process. The meeting will be held on Thursday, April 16, 2015 from 4 p.m. – 7 p.m. at the Horace Mann Arts and Science Magnet Middle School (Cafeteria), 1000 East Roosevelt Road, Little Rock.

This "open house" meeting is for the public to view maps and exhibits, ask questions, and provide input on the study. This information may be of interest to the members of your congregation, especially those whom may be affected by this project, and your announcement will increase interest in highway development in general. Thank you for your consideration. If you have any questions, please contact info@ConnectingArkansasProgram.com or call 501-255-1519.

Sincerely,

Scott E. Bennett, P.E.

Director of Highways and Transportation

### TRANSPORTATION DEPARTMENT

Scott E. Bennett, P.E.

Director

Telephone: (501) 569-2000

Voice/TTY: 711





P.O. Box 2261 Little Rock, AR 72203-2261 Telefax: (501) 569-2400 www.ArkansasHighways.com

March 30, 2015

First Presbyterian Church of North Little Rock 201 W 4th St North Little Rock, AR 72114

SUBJECT: Notice of I-30 and I-40 Public Meeting in Little Rock

AHTD Job No. CA0602

I-530-Hwy.67 (Widening & Reconst.) (I-30 & I-40) I-30 Planning and Environmental Linkages Study

Pulaski County

Greetings:

The Arkansas State Highway and Transportation Department will hold a public meeting in North Little Rock to discuss and present transportation solutions for the Interstate 30 Planning and Environmental Linkages (PEL) study. The study area includes I-30 in Little Rock and North Little Rock from I-40 to I-530, including the Arkansas River Bridge, as well as I-40 from JFK Boulevard to Highway 67.

This meeting will present information on the evaluation and screening of the Reasonable Alternatives (that were presented at the public meeting on January 29, 2015) and the resulting PEL Recommendation(s). The PEL Recommendation(s) will be further refined during the NEPA process. The meeting will be held on Thursday, April 16, 2015 from 4 p.m. – 7 p.m. at the Horace Mann Arts and Science Magnet Middle School (Cafeteria), 1000 East Roosevelt Road, Little Rock.

This "open house" meeting is for the public to view maps and exhibits, ask questions, and provide input on the study. This information may be of interest to the members of your congregation, especially those whom may be affected by this project, and your announcement will increase interest in highway development in general. Thank you for your consideration. If you have any questions, please contact info@ConnectingArkansasProgram.com or call 501-255-1519.

Sincerely,

Scott E. Bennett, P.E.

Director of Highways and Transportation

### TRANSPORTATION DEPARTMENT

Scott E. Bennett, P.E.

Director

Telephone: (501) 569-2000

Voice/TTY: 711





P.O. Box 2261 Little Rock, AR 72203-2261 Telefax: (501) 569-2400 www.ArkansasHighways.com

March 30, 2015

First Baptist Church 2015 Main Street North Little Rock, AR 72114

SUBJECT: Notice of I-30 and I-40 Public Meeting in Little Rock

AHTD Job No. CA0602

I-530-Hwy.67 (Widening & Reconst.) (I-30 & I-40) I-30 Planning and Environmental Linkages Study

Pulaski County

Greetings:

The Arkansas State Highway and Transportation Department will hold a public meeting in North Little Rock to discuss and present transportation solutions for the Interstate 30 Planning and Environmental Linkages (PEL) study. The study area includes I-30 in Little Rock and North Little Rock from I-40 to I-530, including the Arkansas River Bridge, as well as I-40 from JFK Boulevard to Highway 67.

This meeting will present information on the evaluation and screening of the Reasonable Alternatives (that were presented at the public meeting on January 29, 2015) and the resulting PEL Recommendation(s). The PEL Recommendation(s) will be further refined during the NEPA process. The meeting will be held on Thursday, April 16, 2015 from 4 p.m. – 7 p.m. at the Horace Mann Arts and Science Magnet Middle School (Cafeteria), 1000 East Roosevelt Road, Little Rock.

This "open house" meeting is for the public to view maps and exhibits, ask questions, and provide input on the study. This information may be of interest to the members of your congregation, especially those whom may be affected by this project, and your announcement will increase interest in highway development in general. Thank you for your consideration. If you have any questions, please contact info@ConnectingArkansasProgram.com or call 501-255-1519.

Sincerely,

Scott E. Bennett, P.E.

Director of Highways and Transportation

### TRANSPORTATION DEPARTMENT

Scott E. Bennett, P.E.

Director

Telephone: (501) 569-2000

Voice/TTY: 711





P.O. Box 2261 Little Rock, AR 72203-2261 Telefax: (501) 569-2400

www.ArkansasHighways.com

March 30, 2015

Metro Worship Center 212 Center Street, Suite 100 Little Rock, AR 72201

SUBJECT: Notice of I-30 and I-40 Public Meeting in Little Rock

AHTD Job No. CA0602

I-530-Hwy.67 (Widening & Reconst.) (I-30 & I-40) I-30 Planning and Environmental Linkages Study

Pulaski County

Greetings:

The Arkansas State Highway and Transportation Department will hold a public meeting in North Little Rock to discuss and present transportation solutions for the Interstate 30 Planning and Environmental Linkages (PEL) study. The study area includes I-30 in Little Rock and North Little Rock from I-40 to I-530, including the Arkansas River Bridge, as well as I-40 from JFK Boulevard to Highway 67.

This meeting will present information on the evaluation and screening of the Reasonable Alternatives (that were presented at the public meeting on January 29, 2015) and the resulting PEL Recommendation(s). The PEL Recommendation(s) will be further refined during the NEPA process. The meeting will be held on Thursday, April 16, 2015 from 4 p.m. – 7 p.m. at the Horace Mann Arts and Science Magnet Middle School (Cafeteria), 1000 East Roosevelt Road, Little Rock.

This "open house" meeting is for the public to view maps and exhibits, ask questions, and provide input on the study. This information may be of interest to the members of your congregation, especially those whom may be affected by this project, and your announcement will increase interest in highway development in general. Thank you for your consideration. If you have any questions, please contact info@ConnectingArkansasProgram.com or call 501-255-1519.

Sincerely,

Scott E. Bennett. P.E.

Director of Highways and Transportation

## TRANSPORTATION DEPARTMENT

Scott E. Bennett, P.E.

Director

Telephone: (501) 569-2000

Voice/TTY: 711





P.O. Box 2261 Little Rock, AR 72203-2261 Telefax: (501) 569-2400 www.ArkansasHighways.com

March 30, 2015

Greater Shiloh Missionary Baptist Church 217 N Hazel St North Little Rock, AR 72114

SUBJECT: Notice of I-30 and I-40 Public Meeting in Little Rock

AHTD Job No. CA0602

I-530-Hwy.67 (Widening & Reconst.) (I-30 & I-40) I-30 Planning and Environmental Linkages Study

Pulaski County

Greetings:

The Arkansas State Highway and Transportation Department will hold a public meeting in North Little Rock to discuss and present transportation solutions for the Interstate 30 Planning and Environmental Linkages (PEL) study. The study area includes I-30 in Little Rock and North Little Rock from I-40 to I-530, including the Arkansas River Bridge, as well as I-40 from JFK Boulevard to Highway 67.

This meeting will present information on the evaluation and screening of the Reasonable Alternatives (that were presented at the public meeting on January 29, 2015) and the resulting PEL Recommendation(s). The PEL Recommendation(s) will be further refined during the NEPA process. The meeting will be held on Thursday, April 16, 2015 from 4 p.m. – 7 p.m. at the Horace Mann Arts and Science Magnet Middle School (Cafeteria), 1000 East Roosevelt Road, Little Rock.

This "open house" meeting is for the public to view maps and exhibits, ask questions, and provide input on the study. This information may be of interest to the members of your congregation, especially those whom may be affected by this project, and your announcement will increase interest in highway development in general. Thank you for your consideration. If you have any questions, please contact info@ConnectingArkansasProgram.com or call 501-255-1519.

Sincerely,

Scott E. Bennett, P.E.

Director of Highways and Transportation

lot of bennet

### TRANSPORTATION DEPARTMENT

Scott E. Bennett, P.E.

Director

Telephone: (501) 569-2000

Voice/TTY: 711





P.O. Box 2261 Little Rock, AR 72203-2261 Telefax: (501) 569-2400 www.ArkansasHighways.com

March 30, 2015

Mt. Pleasant Baptist Church 2200 Willow Street North Little Rock, AR 72114

SUBJECT: Notice of I-30 and I-40 Public Meeting in Little Rock

AHTD Job No. CA0602

I-530-Hwy.67 (Widening & Reconst.) (I-30 & I-40) I-30 Planning and Environmental Linkages Study

Pulaski County

Greetings:

The Arkansas State Highway and Transportation Department will hold a public meeting in North Little Rock to discuss and present transportation solutions for the Interstate 30 Planning and Environmental Linkages (PEL) study. The study area includes I-30 in Little Rock and North Little Rock from I-40 to I-530, including the Arkansas River Bridge, as well as I-40 from JFK Boulevard to Highway 67.

This meeting will present information on the evaluation and screening of the Reasonable Alternatives (that were presented at the public meeting on January 29, 2015) and the resulting PEL Recommendation(s). The PEL Recommendation(s) will be further refined during the NEPA process. The meeting will be held on Thursday, April 16, 2015 from 4 p.m. – 7 p.m. at the Horace Mann Arts and Science Magnet Middle School (Cafeteria), 1000 East Roosevelt Road, Little Rock.

This "open house" meeting is for the public to view maps and exhibits, ask questions, and provide input on the study. This information may be of interest to the members of your congregation, especially those whom may be affected by this project, and your announcement will increase interest in highway development in general. Thank you for your consideration. If you have any questions, please contact info@ConnectingArkansasProgram.com or call 501-255-1519.

Sincerely,

Scott E. Bennett, P.E.

Director of Highways and Transportation

### TRANSPORTATION DEPARTMENT

Scott E. Bennett, P.E.

Director

Telephone: (501) 569-2000

Voice/TTY: 711





P.O. Box 2261 Little Rock, AR 72203-2261 Telefax: (501) 569-2400 www.ArkansasHighways.com

March 30, 2015

Mt. Pleasant Baptist Church 2200 Willow Street North Little Rock, AR 72114

SUBJECT: Notice of I-30 and I-40 Public Meeting in Little Rock

AHTD Job No. CA0602

I-530-Hwy.67 (Widening & Reconst.) (I-30 & I-40) I-30 Planning and Environmental Linkages Study

Pulaski County

Greetings:

The Arkansas State Highway and Transportation Department will hold a public meeting in North Little Rock to discuss and present transportation solutions for the Interstate 30 Planning and Environmental Linkages (PEL) study. The study area includes I-30 in Little Rock and North Little Rock from I-40 to I-530, including the Arkansas River Bridge, as well as I-40 from JFK Boulevard to Highway 67.

This meeting will present information on the evaluation and screening of the Reasonable Alternatives (that were presented at the public meeting on January 29, 2015) and the resulting PEL Recommendation(s). The PEL Recommendation(s) will be further refined during the NEPA process. The meeting will be held on Thursday, April 16, 2015 from 4 p.m. – 7 p.m. at the Horace Mann Arts and Science Magnet Middle School (Cafeteria), 1000 East Roosevelt Road, Little Rock.

This "open house" meeting is for the public to view maps and exhibits, ask questions, and provide input on the study. This information may be of interest to the members of your congregation, especially those whom may be affected by this project, and your announcement will increase interest in highway development in general. Thank you for your consideration. If you have any questions, please contact info@ConnectingArkansasProgram.com or call 501-255-1519.

Sincerely,

Scott E. Bennett, P.E.

Director of Highways and Transportation

### TRANSPORTATION DEPARTMENT

Scott E. Bennett, P.E.

Director

Telephone: (501) 569-2000

Voice/TTY: 711





P.O. Box 2261 Little Rock, AR 72203-2261 Telefax: (501) 569-2400 www.ArkansasHighways.com

March 30, 2015

Second Baptist Church 222 E 8th St Little Rock, AR 72202

SUBJECT: Notice of I-30 and I-40 Public Meeting in Little Rock

AHTD Job No. CA0602

I-530-Hwy.67 (Widening & Reconst.) (I-30 & I-40) I-30 Planning and Environmental Linkages Study

Pulaski County

Greetings:

The Arkansas State Highway and Transportation Department will hold a public meeting in North Little Rock to discuss and present transportation solutions for the Interstate 30 Planning and Environmental Linkages (PEL) study. The study area includes I-30 in Little Rock and North Little Rock from I-40 to I-530, including the Arkansas River Bridge, as well as I-40 from JFK Boulevard to Highway 67.

This meeting will present information on the evaluation and screening of the Reasonable Alternatives (that were presented at the public meeting on January 29, 2015) and the resulting PEL Recommendation(s). The PEL Recommendation(s) will be further refined during the NEPA process. The meeting will be held on Thursday, April 16, 2015 from 4 p.m. – 7 p.m. at the Horace Mann Arts and Science Magnet Middle School (Cafeteria), 1000 East Roosevelt Road, Little Rock.

This "open house" meeting is for the public to view maps and exhibits, ask questions, and provide input on the study. This information may be of interest to the members of your congregation, especially those whom may be affected by this project, and your announcement will increase interest in highway development in general. Thank you for your consideration. If you have any questions, please contact info@ConnectingArkansasProgram.com or call 501-255-1519.

Sincerely,

Scott E. Bennett, P.E.

Director of Highways and Transportation

## TRANSPORTATION DEPARTMENT

Scott E. Bennett, P.E.

Director

Telephone: (501) 569-2000

Voice/TTY: 711





P.O. Box 2261 Little Rock, AR 72203-2261 Telefax: (501) 569-2400 www.ArkansasHighways.com

March 30, 2015

Rufus K Young Christian Church 2223 Main St Little Rock, AR 72206

SUBJECT: Notice of I-30 and I-40 Public Meeting in Little Rock

AHTD Job No. CA0602

I-530-Hwy.67 (Widening & Reconst.) (I-30 & I-40) I-30 Planning and Environmental Linkages Study

Pulaski County

Greetings:

The Arkansas State Highway and Transportation Department will hold a public meeting in North Little Rock to discuss and present transportation solutions for the Interstate 30 Planning and Environmental Linkages (PEL) study. The study area includes I-30 in Little Rock and North Little Rock from I-40 to I-530, including the Arkansas River Bridge, as well as I-40 from JFK Boulevard to Highway 67.

This meeting will present information on the evaluation and screening of the Reasonable Alternatives (that were presented at the public meeting on January 29, 2015) and the resulting PEL Recommendation(s). The PEL Recommendation(s) will be further refined during the NEPA process. The meeting will be held on Thursday, April 16, 2015 from 4 p.m. – 7 p.m. at the Horace Mann Arts and Science Magnet Middle School (Cafeteria), 1000 East Roosevelt Road, Little Rock.

This "open house" meeting is for the public to view maps and exhibits, ask questions, and provide input on the study. This information may be of interest to the members of your congregation, especially those whom may be affected by this project, and your announcement will increase interest in highway development in general. Thank you for your consideration. If you have any questions, please contact info@ConnectingArkansasProgram.com or call 501-255-1519.

Sincerely,

Scott E. Bennett, P.E.

Director of Highways and Transportation

## TRANSPORTATION DEPARTMENT

Scott E. Bennett, P.E.

Director

Telephone: (501) 569-2000

Voice/TTY: 711





P.O. Box 2261 Little Rock, AR 72203-2261 Telefax: (501) 569-2400 www.ArkansasHighways.com

March 30, 2015

St. John Baptist Church 2501 Main St Little Rock, AR 72206

SUBJECT: Notice of I-30 and I-40 Public Meeting in Little Rock

AHTD Job No. CA0602

I-530-Hwy.67 (Widening & Reconst.) (I-30 & I-40) I-30 Planning and Environmental Linkages Study

Pulaski County

Greetings:

The Arkansas State Highway and Transportation Department will hold a public meeting in North Little Rock to discuss and present transportation solutions for the Interstate 30 Planning and Environmental Linkages (PEL) study. The study area includes I-30 in Little Rock and North Little Rock from I-40 to I-530, including the Arkansas River Bridge, as well as I-40 from JFK Boulevard to Highway 67.

This meeting will present information on the evaluation and screening of the Reasonable Alternatives (that were presented at the public meeting on January 29, 2015) and the resulting PEL Recommendation(s). The PEL Recommendation(s) will be further refined during the NEPA process. The meeting will be held on Thursday, April 16, 2015 from 4 p.m. – 7 p.m. at the Horace Mann Arts and Science Magnet Middle School (Cafeteria), 1000 East Roosevelt Road, Little Rock.

This "open house" meeting is for the public to view maps and exhibits, ask questions, and provide input on the study. This information may be of interest to the members of your congregation, especially those whom may be affected by this project, and your announcement will increase interest in highway development in general. Thank you for your consideration. If you have any questions, please contact info@ConnectingArkansasProgram.com or call 501-255-1519.

Sincerely,

Scott E. Bennett, P.E.

Director of Highways and Transportation

## TRANSPORTATION DEPARTMENT

Scott E. Bennett, P.E.

Director

Telephone: (501) 569-2000

Voice/TTY: 711





P.O. Box 2261 Little Rock, AR 72203-2261 Telefax: (501) 569-2400 www.ArkansasHighways.com

March 30, 2015

Living Water Baptist Church 2601 Welch St Little Rock, AR 72206

SUBJECT: Notice of I-30 and I-40 Public Meeting in Little Rock

AHTD Job No. CA0602

I-530-Hwy.67 (Widening & Reconst.) (I-30 & I-40) I-30 Planning and Environmental Linkages Study

Pulaski County

Greetings:

The Arkansas State Highway and Transportation Department will hold a public meeting in North Little Rock to discuss and present transportation solutions for the Interstate 30 Planning and Environmental Linkages (PEL) study. The study area includes I-30 in Little Rock and North Little Rock from I-40 to I-530, including the Arkansas River Bridge, as well as I-40 from JFK Boulevard to Highway 67.

This meeting will present information on the evaluation and screening of the Reasonable Alternatives (that were presented at the public meeting on January 29, 2015) and the resulting PEL Recommendation(s). The PEL Recommendation(s) will be further refined during the NEPA process. The meeting will be held on Thursday, April 16, 2015 from 4 p.m. – 7 p.m. at the Horace Mann Arts and Science Magnet Middle School (Cafeteria), 1000 East Roosevelt Road, Little Rock.

This "open house" meeting is for the public to view maps and exhibits, ask questions, and provide input on the study. This information may be of interest to the members of your congregation, especially those whom may be affected by this project, and your announcement will increase interest in highway development in general. Thank you for your consideration. If you have any questions, please contact info@ConnectingArkansasProgram.com or call 501-255-1519.

Sincerely,

Scott E. Bennett, P.E.

Director of Highways and Transportation

## TRANSPORTATION DEPARTMENT

Scott E. Bennett, P.E.

Director

Telephone: (501) 569-2000

Voice/TTY: 711





P.O. Box 2261 Little Rock, AR 72203-2261 Telefax: (501) 569-2400 www.ArkansasHighways.com

March 30, 2015

St. Paul Baptist Church 2603 Commerce St Little Rock, AR 72206

SUBJECT: Notice of I-30 and I-40 Public Meeting in Little Rock

AHTD Job No. CA0602

I-530-Hwy.67 (Widening & Reconst.) (I-30 & I-40) I-30 Planning and Environmental Linkages Study

Pulaski County

Greetings:

The Arkansas State Highway and Transportation Department will hold a public meeting in North Little Rock to discuss and present transportation solutions for the Interstate 30 Planning and Environmental Linkages (PEL) study. The study area includes I-30 in Little Rock and North Little Rock from I-40 to I-530, including the Arkansas River Bridge, as well as I-40 from JFK Boulevard to Highway 67.

This meeting will present information on the evaluation and screening of the Reasonable Alternatives (that were presented at the public meeting on January 29, 2015) and the resulting PEL Recommendation(s). The PEL Recommendation(s) will be further refined during the NEPA process. The meeting will be held on Thursday, April 16, 2015 from 4 p.m. – 7 p.m. at the Horace Mann Arts and Science Magnet Middle School (Cafeteria), 1000 East Roosevelt Road, Little Rock.

This "open house" meeting is for the public to view maps and exhibits, ask questions, and provide input on the study. This information may be of interest to the members of your congregation, especially those whom may be affected by this project, and your announcement will increase interest in highway development in general. Thank you for your consideration. If you have any questions, please contact info@ConnectingArkansasProgram.com or call 501-255-1519.

Sincerely,

Scott E. Bennett, P.E.

Director of Highways and Transportation

## TRANSPORTATION DEPARTMENT

Scott E. Bennett, P.E.

Director

Telephone: (501) 569-2000

Voice/TTY: 711





P.O. Box 2261 Little Rock, AR 72203-2261 Telefax: (501) 569-2400 www.ArkansasHighways.com

March 30, 2015

Waters Temple Church of God in Christ 2615 Cumberland Street Little Rock, AR 72206

SUBJECT: Notice of I-30 and I-40 Public Meeting in Little Rock

AHTD Job No. CA0602

I-530-Hwy.67 (Widening & Reconst.) (I-30 & I-40) I-30 Planning and Environmental Linkages Study

Pulaski County

Greetings:

The Arkansas State Highway and Transportation Department will hold a public meeting in North Little Rock to discuss and present transportation solutions for the Interstate 30 Planning and Environmental Linkages (PEL) study. The study area includes I-30 in Little Rock and North Little Rock from I-40 to I-530, including the Arkansas River Bridge, as well as I-40 from JFK Boulevard to Highway 67.

This meeting will present information on the evaluation and screening of the Reasonable Alternatives (that were presented at the public meeting on January 29, 2015) and the resulting PEL Recommendation(s). The PEL Recommendation(s) will be further refined during the NEPA process. The meeting will be held on Thursday, April 16, 2015 from 4 p.m. – 7 p.m. at the Horace Mann Arts and Science Magnet Middle School (Cafeteria), 1000 East Roosevelt Road, Little Rock.

This "open house" meeting is for the public to view maps and exhibits, ask questions, and provide input on the study. This information may be of interest to the members of your congregation, especially those whom may be affected by this project, and your announcement will increase interest in highway development in general. Thank you for your consideration. If you have any questions, please contact info@ConnectingArkansasProgram.com or call 501-255-1519.

Sincerely,

Scott E. Bennett, P.E.

Director of Highways and Transportation

## TRANSPORTATION DEPARTMENT

Scott E. Bennett, P.E.

Director

Telephone: (501) 569-2000

Voice/TTY: 711





P.O. Box 2261 Little Rock, AR 72203-2261 Telefax: (501) 569-2400 www.ArkansasHighways.com

March 30, 2015

Greater South Temple 2623 S Arch St Little Rock, AR 72206

SUBJECT: Notice of I-30 and I-40 Public Meeting in Little Rock

AHTD Job No. CA0602

I-530-Hwy.67 (Widening & Reconst.) (I-30 & I-40) I-30 Planning and Environmental Linkages Study

Pulaski County

Greetings:

The Arkansas State Highway and Transportation Department will hold a public meeting in North Little Rock to discuss and present transportation solutions for the Interstate 30 Planning and Environmental Linkages (PEL) study. The study area includes I-30 in Little Rock and North Little Rock from I-40 to I-530, including the Arkansas River Bridge, as well as I-40 from JFK Boulevard to Highway 67.

This meeting will present information on the evaluation and screening of the Reasonable Alternatives (that were presented at the public meeting on January 29, 2015) and the resulting PEL Recommendation(s). The PEL Recommendation(s) will be further refined during the NEPA process. The meeting will be held on Thursday, April 16, 2015 from 4 p.m. – 7 p.m. at the Horace Mann Arts and Science Magnet Middle School (Cafeteria), 1000 East Roosevelt Road, Little Rock.

This "open house" meeting is for the public to view maps and exhibits, ask questions, and provide input on the study. This information may be of interest to the members of your congregation, especially those whom may be affected by this project, and your announcement will increase interest in highway development in general. Thank you for your consideration. If you have any questions, please contact info@ConnectingArkansasProgram.com or call 501-255-1519.

Sincerely,

Scott E. Bennett, P.E.

Director of Highways and Transportation

## TRANSPORTATION DEPARTMENT

Scott E. Bennett, P.E.

Director

Telephone: (501) 569-2000

Voice/TTY: 711





P.O. Box 2261 Little Rock, AR 72203-2261 Telefax: (501) 569-2400 www.ArkansasHighways.com

March 30, 2015

Duncan United Methodist Church 2624 Rock St Little Rock, AR 72206

SUBJECT: Notice of I-30 and I-40 Public Meeting in Little Rock

AHTD Job No. CA0602

I-530-Hwy.67 (Widening & Reconst.) (I-30 & I-40) I-30 Planning and Environmental Linkages Study

Pulaski County

Greetings:

The Arkansas State Highway and Transportation Department will hold a public meeting in North Little Rock to discuss and present transportation solutions for the Interstate 30 Planning and Environmental Linkages (PEL) study. The study area includes I-30 in Little Rock and North Little Rock from I-40 to I-530, including the Arkansas River Bridge, as well as I-40 from JFK Boulevard to Highway 67.

This meeting will present information on the evaluation and screening of the Reasonable Alternatives (that were presented at the public meeting on January 29, 2015) and the resulting PEL Recommendation(s). The PEL Recommendation(s) will be further refined during the NEPA process. The meeting will be held on Thursday, April 16, 2015 from 4 p.m. – 7 p.m. at the Horace Mann Arts and Science Magnet Middle School (Cafeteria), 1000 East Roosevelt Road, Little Rock.

This "open house" meeting is for the public to view maps and exhibits, ask questions, and provide input on the study. This information may be of interest to the members of your congregation, especially those whom may be affected by this project, and your announcement will increase interest in highway development in general. Thank you for your consideration. If you have any questions, please contact info@ConnectingArkansasProgram.com or call 501-255-1519.

Sincerely,

Scott E. Bennett. P.E.

Director of Highways and Transportation

## TRANSPORTATION DEPARTMENT

Scott E. Bennett, P.E.

Director

Telephone: (501) 569-2000

Voice/TTY: 711





P.O. Box 2261 Little Rock, AR 72203-2261 Telefax: (501) 569-2400 www.ArkansasHighways.com

March 30, 2015

Trustees of 1st Liberty Hill Baptist Church 2801 S Spring St Little Rock, AR 72206

SUBJECT: Notice of I-30 and I-40 Public Meeting in Little Rock

AHTD Job No. CA0602

I-530-Hwy.67 (Widening & Reconst.) (I-30 & I-40) I-30 Planning and Environmental Linkages Study

Pulaski County

Greetings:

The Arkansas State Highway and Transportation Department will hold a public meeting in North Little Rock to discuss and present transportation solutions for the Interstate 30 Planning and Environmental Linkages (PEL) study. The study area includes I-30 in Little Rock and North Little Rock from I-40 to I-530, including the Arkansas River Bridge, as well as I-40 from JFK Boulevard to Highway 67.

This meeting will present information on the evaluation and screening of the Reasonable Alternatives (that were presented at the public meeting on January 29, 2015) and the resulting PEL Recommendation(s). The PEL Recommendation(s) will be further refined during the NEPA process. The meeting will be held on Thursday, April 16, 2015 from 4 p.m. – 7 p.m. at the Horace Mann Arts and Science Magnet Middle School (Cafeteria), 1000 East Roosevelt Road, Little Rock.

This "open house" meeting is for the public to view maps and exhibits, ask questions, and provide input on the study. This information may be of interest to the members of your congregation, especially those whom may be affected by this project, and your announcement will increase interest in highway development in general. Thank you for your consideration. If you have any questions, please contact info@ConnectingArkansasProgram.com or call 501-255-1519.

Sincerely,

Scott E. Bennett. P.E.

Director of Highways and Transportation

lot of bennet

## TRANSPORTATION DEPARTMENT

Scott E. Bennett, P.E.

Director

Telephone: (501) 569-2000

Voice/TTY: 711





P.O. Box 2261 Little Rock, AR 72203-2261 Telefax: (501) 569-2400 www.ArkansasHighways.com

March 30, 2015

Waters Temple Church Study 300 E 27th St Little Rock, AR 72206

SUBJECT: Notice of I-30 and I-40 Public Meeting in Little Rock

AHTD Job No. CA0602

I-530-Hwy.67 (Widening & Reconst.) (I-30 & I-40) I-30 Planning and Environmental Linkages Study

Pulaski County

Greetings:

The Arkansas State Highway and Transportation Department will hold a public meeting in North Little Rock to discuss and present transportation solutions for the Interstate 30 Planning and Environmental Linkages (PEL) study. The study area includes I-30 in Little Rock and North Little Rock from I-40 to I-530, including the Arkansas River Bridge, as well as I-40 from JFK Boulevard to Highway 67.

This meeting will present information on the evaluation and screening of the Reasonable Alternatives (that were presented at the public meeting on January 29, 2015) and the resulting PEL Recommendation(s). The PEL Recommendation(s) will be further refined during the NEPA process. The meeting will be held on Thursday, April 16, 2015 from 4 p.m. – 7 p.m. at the Horace Mann Arts and Science Magnet Middle School (Cafeteria), 1000 East Roosevelt Road, Little Rock.

This "open house" meeting is for the public to view maps and exhibits, ask questions, and provide input on the study. This information may be of interest to the members of your congregation, especially those whom may be affected by this project, and your announcement will increase interest in highway development in general. Thank you for your consideration. If you have any questions, please contact info@ConnectingArkansasProgram.com or call 501-255-1519.

Sincerely,

Scott E. Bennett. P.E.

Director of Highways and Transportation

## TRANSPORTATION DEPARTMENT

Scott E. Bennett, P.E.

Director

Telephone: (501) 569-2000

Voice/TTY: 711





P.O. Box 2261 Little Rock, AR 72203-2261 Telefax: (501) 569-2400 www.ArkansasHighways.com

March 30, 2015

Leach Chapel CME Church 307 North Palm Street North Little Rock, AR 72114

SUBJECT: Notice of I-30 and I-40 Public Meeting in Little Rock

AHTD Job No. CA0602

I-530-Hwy.67 (Widening & Reconst.) (I-30 & I-40) I-30 Planning and Environmental Linkages Study

Pulaski County

Greetings:

The Arkansas State Highway and Transportation Department will hold a public meeting in North Little Rock to discuss and present transportation solutions for the Interstate 30 Planning and Environmental Linkages (PEL) study. The study area includes I-30 in Little Rock and North Little Rock from I-40 to I-530, including the Arkansas River Bridge, as well as I-40 from JFK Boulevard to Highway 67.

This meeting will present information on the evaluation and screening of the Reasonable Alternatives (that were presented at the public meeting on January 29, 2015) and the resulting PEL Recommendation(s). The PEL Recommendation(s) will be further refined during the NEPA process. The meeting will be held on Thursday, April 16, 2015 from 4 p.m. – 7 p.m. at the Horace Mann Arts and Science Magnet Middle School (Cafeteria), 1000 East Roosevelt Road, Little Rock.

This "open house" meeting is for the public to view maps and exhibits, ask questions, and provide input on the study. This information may be of interest to the members of your congregation, especially those whom may be affected by this project, and your announcement will increase interest in highway development in general. Thank you for your consideration. If you have any questions, please contact info@ConnectingArkansasProgram.com or call 501-255-1519.

Sincerely,

Scott E. Bennett, P.E.

Director of Highways and Transportation

## TRANSPORTATION DEPARTMENT

Scott E. Bennett, P.E.

Director

Telephone: (501) 569-2000

Voice/TTY: 711





P.O. Box 2261 Little Rock, AR 72203-2261 Telefax: (501) 569-2400 www.ArkansasHighways.com

March 30, 2015

Leach Chapel CME Church 307 North Palm Street North Little Rock, AR 72114

SUBJECT: Notice of I-30 and I-40 Public Meeting in Little Rock

AHTD Job No. CA0602

I-530-Hwy.67 (Widening & Reconst.) (I-30 & I-40) I-30 Planning and Environmental Linkages Study

Pulaski County

Greetings:

The Arkansas State Highway and Transportation Department will hold a public meeting in North Little Rock to discuss and present transportation solutions for the Interstate 30 Planning and Environmental Linkages (PEL) study. The study area includes I-30 in Little Rock and North Little Rock from I-40 to I-530, including the Arkansas River Bridge, as well as I-40 from JFK Boulevard to Highway 67.

This meeting will present information on the evaluation and screening of the Reasonable Alternatives (that were presented at the public meeting on January 29, 2015) and the resulting PEL Recommendation(s). The PEL Recommendation(s) will be further refined during the NEPA process. The meeting will be held on Thursday, April 16, 2015 from 4 p.m. – 7 p.m. at the Horace Mann Arts and Science Magnet Middle School (Cafeteria), 1000 East Roosevelt Road, Little Rock.

This "open house" meeting is for the public to view maps and exhibits, ask questions, and provide input on the study. This information may be of interest to the members of your congregation, especially those whom may be affected by this project, and your announcement will increase interest in highway development in general. Thank you for your consideration. If you have any questions, please contact info@ConnectingArkansasProgram.com or call 501-255-1519.

Sincerely,

Scott E. Bennett, P.E.

Director of Highways and Transportation

## TRANSPORTATION DEPARTMENT

Scott E. Bennett, P.E.

Director

Telephone: (501) 569-2000

Voice/TTY: 711





P.O. Box 2261 Little Rock, AR 72203-2261 Telefax: (501) 569-2400 www.ArkansasHighways.com

March 30, 2015

Trinity Episcopal Cathedral 310 W 17th St Little Rock, AR 72206

SUBJECT: Notice of I-30 and I-40 Public Meeting in Little Rock

AHTD Job No. CA0602

I-530-Hwy.67 (Widening & Reconst.) (I-30 & I-40)
I-30 Planning and Environmental Linkages Study

Pulaski County

Greetings:

The Arkansas State Highway and Transportation Department will hold a public meeting in North Little Rock to discuss and present transportation solutions for the Interstate 30 Planning and Environmental Linkages (PEL) study. The study area includes I-30 in Little Rock and North Little Rock from I-40 to I-530, including the Arkansas River Bridge, as well as I-40 from JFK Boulevard to Highway 67.

This meeting will present information on the evaluation and screening of the Reasonable Alternatives (that were presented at the public meeting on January 29, 2015) and the resulting PEL Recommendation(s). The PEL Recommendation(s) will be further refined during the NEPA process. The meeting will be held on Thursday, April 16, 2015 from 4 p.m. – 7 p.m. at the Horace Mann Arts and Science Magnet Middle School (Cafeteria), 1000 East Roosevelt Road, Little Rock.

This "open house" meeting is for the public to view maps and exhibits, ask questions, and provide input on the study. This information may be of interest to the members of your congregation, especially those whom may be affected by this project, and your announcement will increase interest in highway development in general. Thank you for your consideration. If you have any questions, please contact info@ConnectingArkansasProgram.com or call 501-255-1519.

Sincerely,

Scott E. Bennett, P.E.

Director of Highways and Transportation

## TRANSPORTATION DEPARTMENT

Scott E. Bennett, P.E.

Director

Telephone: (501) 569-2000

Voice/TTY: 711





P.O. Box 2261 Little Rock, AR 72203-2261 Telefax: (501) 569-2400 www.ArkansasHighways.com

March 30, 2015

First Lutheran Church 314 E 8th St Little Rock, AR 72202

SUBJECT: Notice of I-30 and I-40 Public Meeting in Little Rock

AHTD Job No. CA0602

I-530-Hwy.67 (Widening & Reconst.) (I-30 & I-40) I-30 Planning and Environmental Linkages Study

Pulaski County

Greetings:

The Arkansas State Highway and Transportation Department will hold a public meeting in North Little Rock to discuss and present transportation solutions for the Interstate 30 Planning and Environmental Linkages (PEL) study. The study area includes I-30 in Little Rock and North Little Rock from I-40 to I-530, including the Arkansas River Bridge, as well as I-40 from JFK Boulevard to Highway 67.

This meeting will present information on the evaluation and screening of the Reasonable Alternatives (that were presented at the public meeting on January 29, 2015) and the resulting PEL Recommendation(s). The PEL Recommendation(s) will be further refined during the NEPA process. The meeting will be held on Thursday, April 16, 2015 from 4 p.m. – 7 p.m. at the Horace Mann Arts and Science Magnet Middle School (Cafeteria), 1000 East Roosevelt Road, Little Rock.

This "open house" meeting is for the public to view maps and exhibits, ask questions, and provide input on the study. This information may be of interest to the members of your congregation, especially those whom may be affected by this project, and your announcement will increase interest in highway development in general. Thank you for your consideration. If you have any questions, please contact info@ConnectingArkansasProgram.com or call 501-255-1519.

Sincerely,

Scott E. Bennett, P.E.

Director of Highways and Transportation

## TRANSPORTATION DEPARTMENT

Scott E. Bennett, P.E.

Director

Telephone: (501) 569-2000

Voice/TTY: 711





P.O. Box 2261 Little Rock, AR 72203-2261 Telefax: (501) 569-2400

www.ArkansasHighways.com

March 30, 2015

First United Methodist Church Child Development Center 324 W 8th St Little Rock, AR 72201

SUBJECT: Notice of I-30 and I-40 Public Meeting in Little Rock

AHTD Job No. CA0602

I-530-Hwy.67 (Widening & Reconst.) (I-30 & I-40) I-30 Planning and Environmental Linkages Study

Pulaski County

Greetings:

The Arkansas State Highway and Transportation Department will hold a public meeting in North Little Rock to discuss and present transportation solutions for the Interstate 30 Planning and Environmental Linkages (PEL) study. The study area includes I-30 in Little Rock and North Little Rock from I-40 to I-530, including the Arkansas River Bridge, as well as I-40 from JFK Boulevard to Highway 67.

This meeting will present information on the evaluation and screening of the Reasonable Alternatives (that were presented at the public meeting on January 29, 2015) and the resulting PEL Recommendation(s). The PEL Recommendation(s) will be further refined during the NEPA process. The meeting will be held on Thursday, April 16, 2015 from 4 p.m. – 7 p.m. at the Horace Mann Arts and Science Magnet Middle School (Cafeteria), 1000 East Roosevelt Road, Little Rock.

This "open house" meeting is for the public to view maps and exhibits, ask questions, and provide input on the study. This information may be of interest to the members of your congregation, especially those whom may be affected by this project, and your announcement will increase interest in highway development in general. Thank you for your consideration. If you have any questions, please contact <a href="mailto:info@ConnectingArkansasProgram.com">info@ConnectingArkansasProgram.com</a> or call 501-255-1519.

Sincerely,

Scott E. Bennett, P.E.

Director of Highways and Transportation

### TRANSPORTATION DEPARTMENT

Scott E. Bennett, P.E.

Director

Telephone: (501) 569-2000

Voice/TTY: 711





P.O. Box 2261 Little Rock, AR 72203-2261 Telefax: (501) 569-2400 www.ArkansasHighways.com

March 30, 2015

Pilgrim Rest Baptist Church 3801 Springer Blvd Little Rock, AR 72206

SUBJECT: Notice of I-30 and I-40 Public Meeting in Little Rock

AHTD Job No. CA0602

I-530-Hwy.67 (Widening & Reconst.) (I-30 & I-40)
I-30 Planning and Environmental Linkages Study

Pulaski County

Greetings:

The Arkansas State Highway and Transportation Department will hold a public meeting in North Little Rock to discuss and present transportation solutions for the Interstate 30 Planning and Environmental Linkages (PEL) study. The study area includes I-30 in Little Rock and North Little Rock from I-40 to I-530, including the Arkansas River Bridge, as well as I-40 from JFK Boulevard to Highway 67.

This meeting will present information on the evaluation and screening of the Reasonable Alternatives (that were presented at the public meeting on January 29, 2015) and the resulting PEL Recommendation(s). The PEL Recommendation(s) will be further refined during the NEPA process. The meeting will be held on Thursday, April 16, 2015 from 4 p.m. – 7 p.m. at the Horace Mann Arts and Science Magnet Middle School (Cafeteria), 1000 East Roosevelt Road, Little Rock.

This "open house" meeting is for the public to view maps and exhibits, ask questions, and provide input on the study. This information may be of interest to the members of your congregation, especially those whom may be affected by this project, and your announcement will increase interest in highway development in general. Thank you for your consideration. If you have any questions, please contact info@ConnectingArkansasProgram.com or call 501-255-1519.

Sincerely,

Scott E. Bennett, P.E.

Director of Highways and Transportation

## TRANSPORTATION DEPARTMENT

Scott E. Bennett, P.E.

Director

Telephone: (501) 569-2000

Voice/TTY: 711





P.O. Box 2261 Little Rock, AR 72203-2261 Telefax: (501) 569-2400 www.ArkansasHighways.com

March 30, 2015

New Covenant Christian Church 400 E 17th St North Little Rock, AR 72114

SUBJECT: Notice of I-30 and I-40 Public Meeting in Little Rock

AHTD Job No. CA0602

I-530-Hwy.67 (Widening & Reconst.) (I-30 & I-40) I-30 Planning and Environmental Linkages Study

Pulaski County

Greetings:

The Arkansas State Highway and Transportation Department will hold a public meeting in North Little Rock to discuss and present transportation solutions for the Interstate 30 Planning and Environmental Linkages (PEL) study. The study area includes I-30 in Little Rock and North Little Rock from I-40 to I-530, including the Arkansas River Bridge, as well as I-40 from JFK Boulevard to Highway 67.

This meeting will present information on the evaluation and screening of the Reasonable Alternatives (that were presented at the public meeting on January 29, 2015) and the resulting PEL Recommendation(s). The PEL Recommendation(s) will be further refined during the NEPA process. The meeting will be held on Thursday, April 16, 2015 from 4 p.m. – 7 p.m. at the Horace Mann Arts and Science Magnet Middle School (Cafeteria), 1000 East Roosevelt Road, Little Rock.

This "open house" meeting is for the public to view maps and exhibits, ask questions, and provide input on the study. This information may be of interest to the members of your congregation, especially those whom may be affected by this project, and your announcement will increase interest in highway development in general. Thank you for your consideration. If you have any questions, please contact info@ConnectingArkansasProgram.com or call 501-255-1519.

Sincerely,

Scott E. Bennett, P.E.

Director of Highways and Transportation

## TRANSPORTATION DEPARTMENT

Scott E. Bennett, P.E.

Director

Telephone: (501) 569-2000

Voice/TTY: 711





P.O. Box 2261 Little Rock, AR 72203-2261 Telefax: (501) 569-2400 www.ArkansasHighways.com

March 30, 2015

New Grace Baptist Church 400 E 17th St North Little Rock, AR 72114

SUBJECT: Notice of I-30 and I-40 Public Meeting in Little Rock

AHTD Job No. CA0602

I-530-Hwy.67 (Widening & Reconst.) (I-30 & I-40) I-30 Planning and Environmental Linkages Study

Pulaski County

Greetings:

The Arkansas State Highway and Transportation Department will hold a public meeting in North Little Rock to discuss and present transportation solutions for the Interstate 30 Planning and Environmental Linkages (PEL) study. The study area includes I-30 in Little Rock and North Little Rock from I-40 to I-530, including the Arkansas River Bridge, as well as I-40 from JFK Boulevard to Highway 67.

This meeting will present information on the evaluation and screening of the Reasonable Alternatives (that were presented at the public meeting on January 29, 2015) and the resulting PEL Recommendation(s). The PEL Recommendation(s) will be further refined during the NEPA process. The meeting will be held on Thursday, April 16, 2015 from 4 p.m. – 7 p.m. at the Horace Mann Arts and Science Magnet Middle School (Cafeteria), 1000 East Roosevelt Road, Little Rock.

This "open house" meeting is for the public to view maps and exhibits, ask questions, and provide input on the study. This information may be of interest to the members of your congregation, especially those whom may be affected by this project, and your announcement will increase interest in highway development in general. Thank you for your consideration. If you have any questions, please contact info@ConnectingArkansasProgram.com or call 501-255-1519.

Sincerely,

Scott E. Bennett, P.E.

Director of Highways and Transportation

## TRANSPORTATION DEPARTMENT

Scott E. Bennett, P.E.

Director

Telephone: (501) 569-2000

Voice/TTY: 711





P.O. Box 2261 Little Rock, AR 72203-2261 Telefax: (501) 569-2400 www.ArkansasHighways.com

March 30, 2015

Gospel Lighthouse Pentecostal Church 501 E 16th St Little Rock, AR 72202

SUBJECT: Notice of I-30 and I-40 Public Meeting in Little Rock

AHTD Job No. CA0602

I-530-Hwy.67 (Widening & Reconst.) (I-30 & I-40) I-30 Planning and Environmental Linkages Study

Pulaski County

Greetings:

The Arkansas State Highway and Transportation Department will hold a public meeting in North Little Rock to discuss and present transportation solutions for the Interstate 30 Planning and Environmental Linkages (PEL) study. The study area includes I-30 in Little Rock and North Little Rock from I-40 to I-530, including the Arkansas River Bridge, as well as I-40 from JFK Boulevard to Highway 67.

This meeting will present information on the evaluation and screening of the Reasonable Alternatives (that were presented at the public meeting on January 29, 2015) and the resulting PEL Recommendation(s). The PEL Recommendation(s) will be further refined during the NEPA process. The meeting will be held on Thursday, April 16, 2015 from 4 p.m. – 7 p.m. at the Horace Mann Arts and Science Magnet Middle School (Cafeteria), 1000 East Roosevelt Road, Little Rock.

This "open house" meeting is for the public to view maps and exhibits, ask questions, and provide input on the study. This information may be of interest to the members of your congregation, especially those whom may be affected by this project, and your announcement will increase interest in highway development in general. Thank you for your consideration. If you have any questions, please contact info@ConnectingArkansasProgram.com or call 501-255-1519.

Sincerely,

Scott E. Bennett. P.E.

Director of Highways and Transportation

## TRANSPORTATION DEPARTMENT

Scott E. Bennett, P.E.

Director

Telephone: (501) 569-2000

Voice/TTY: 711





P.O. Box 2261 Little Rock, AR 72203-2261 Telefax: (501) 569-2400 www.ArkansasHighways.com

March 30, 2015

Christ Episcopal Church 509 Scott St Little Rock, AR 72201

SUBJECT: Notice of I-30 and I-40 Public Meeting in Little Rock

AHTD Job No. CA0602

I-530-Hwy.67 (Widening & Reconst.) (I-30 & I-40) I-30 Planning and Environmental Linkages Study

Pulaski County

Greetings:

The Arkansas State Highway and Transportation Department will hold a public meeting in North Little Rock to discuss and present transportation solutions for the Interstate 30 Planning and Environmental Linkages (PEL) study. The study area includes I-30 in Little Rock and North Little Rock from I-40 to I-530, including the Arkansas River Bridge, as well as I-40 from JFK Boulevard to Highway 67.

This meeting will present information on the evaluation and screening of the Reasonable Alternatives (that were presented at the public meeting on January 29, 2015) and the resulting PEL Recommendation(s). The PEL Recommendation(s) will be further refined during the NEPA process. The meeting will be held on Thursday, April 16, 2015 from 4 p.m. – 7 p.m. at the Horace Mann Arts and Science Magnet Middle School (Cafeteria), 1000 East Roosevelt Road, Little Rock.

This "open house" meeting is for the public to view maps and exhibits, ask questions, and provide input on the study. This information may be of interest to the members of your congregation, especially those whom may be affected by this project, and your announcement will increase interest in highway development in general. Thank you for your consideration. If you have any questions, please contact info@ConnectingArkansasProgram.com or call 501-255-1519.

Sincerely,

Scott E. Bennett. P.E.

Director of Highways and Transportation

## TRANSPORTATION DEPARTMENT

Scott E. Bennett, P.E.

Director

Telephone: (501) 569-2000

Voice/TTY: 711





P.O. Box 2261 Little Rock, AR 72203-2261 Telefax: (501) 569-2400 www.ArkansasHighways.com

March 30, 2015

Mt Sinai Christian Church 522 N Hickory St North Little Rock, AR 72114

SUBJECT: Notice of I-30 and I-40 Public Meeting in Little Rock

AHTD Job No. CA0602

I-530-Hwy.67 (Widening & Reconst.) (I-30 & I-40)
I-30 Planning and Environmental Linkages Study

Pulaski County

Greetings:

The Arkansas State Highway and Transportation Department will hold a public meeting in North Little Rock to discuss and present transportation solutions for the Interstate 30 Planning and Environmental Linkages (PEL) study. The study area includes I-30 in Little Rock and North Little Rock from I-40 to I-530, including the Arkansas River Bridge, as well as I-40 from JFK Boulevard to Highway 67.

This meeting will present information on the evaluation and screening of the Reasonable Alternatives (that were presented at the public meeting on January 29, 2015) and the resulting PEL Recommendation(s). The PEL Recommendation(s) will be further refined during the NEPA process. The meeting will be held on Thursday, April 16, 2015 from 4 p.m. – 7 p.m. at the Horace Mann Arts and Science Magnet Middle School (Cafeteria), 1000 East Roosevelt Road, Little Rock.

This "open house" meeting is for the public to view maps and exhibits, ask questions, and provide input on the study. This information may be of interest to the members of your congregation, especially those whom may be affected by this project, and your announcement will increase interest in highway development in general. Thank you for your consideration. If you have any questions, please contact info@ConnectingArkansasProgram.com or call 501-255-1519.

Sincerely,

Scott E. Bennett, P.E.

Director of Highways and Transportation

## TRANSPORTATION DEPARTMENT

Scott E. Bennett, P.E.

Director

Telephone: (501) 569-2000

Voice/TTY: 711





P.O. Box 2261 Little Rock, AR 72203-2261 Telefax: (501) 569-2400 www.ArkansasHighways.com

March 30, 2015

East Side Church of Christ 523 E 16th St Little Rock, AR 72202

SUBJECT: Notice of I-30 and I-40 Public Meeting in Little Rock

AHTD Job No. CA0602

I-530-Hwy.67 (Widening & Reconst.) (I-30 & I-40) I-30 Planning and Environmental Linkages Study

Pulaski County

Greetings:

The Arkansas State Highway and Transportation Department will hold a public meeting in North Little Rock to discuss and present transportation solutions for the Interstate 30 Planning and Environmental Linkages (PEL) study. The study area includes I-30 in Little Rock and North Little Rock from I-40 to I-530, including the Arkansas River Bridge, as well as I-40 from JFK Boulevard to Highway 67.

This meeting will present information on the evaluation and screening of the Reasonable Alternatives (that were presented at the public meeting on January 29, 2015) and the resulting PEL Recommendation(s). The PEL Recommendation(s) will be further refined during the NEPA process. The meeting will be held on Thursday, April 16, 2015 from 4 p.m. – 7 p.m. at the Horace Mann Arts and Science Magnet Middle School (Cafeteria), 1000 East Roosevelt Road, Little Rock.

This "open house" meeting is for the public to view maps and exhibits, ask questions, and provide input on the study. This information may be of interest to the members of your congregation, especially those whom may be affected by this project, and your announcement will increase interest in highway development in general. Thank you for your consideration. If you have any questions, please contact info@ConnectingArkansasProgram.com or call 501-255-1519.

Sincerely,

Scott E. Bennett, P.E.

Director of Highways and Transportation

## TRANSPORTATION DEPARTMENT

Scott E. Bennett, P.E.

Director

Telephone: (501) 569-2000

Voice/TTY: 711





P.O. Box 2261 Little Rock, AR 72203-2261 Telefax: (501) 569-2400 www.ArkansasHighways.com

March 30, 2015

Greater Macedonia Baptist Church 600 E. 24th St Little Rock, AR 72206

SUBJECT: Notice of I-30 and I-40 Public Meeting in Little Rock

AHTD Job No. CA0602

I-530-Hwy.67 (Widening & Reconst.) (I-30 & I-40) I-30 Planning and Environmental Linkages Study

Pulaski County

Greetings:

The Arkansas State Highway and Transportation Department will hold a public meeting in North Little Rock to discuss and present transportation solutions for the Interstate 30 Planning and Environmental Linkages (PEL) study. The study area includes I-30 in Little Rock and North Little Rock from I-40 to I-530, including the Arkansas River Bridge, as well as I-40 from JFK Boulevard to Highway 67.

This meeting will present information on the evaluation and screening of the Reasonable Alternatives (that were presented at the public meeting on January 29, 2015) and the resulting PEL Recommendation(s). The PEL Recommendation(s) will be further refined during the NEPA process. The meeting will be held on Thursday, April 16, 2015 from 4 p.m. – 7 p.m. at the Horace Mann Arts and Science Magnet Middle School (Cafeteria), 1000 East Roosevelt Road, Little Rock.

This "open house" meeting is for the public to view maps and exhibits, ask questions, and provide input on the study. This information may be of interest to the members of your congregation, especially those whom may be affected by this project, and your announcement will increase interest in highway development in general. Thank you for your consideration. If you have any questions, please contact info@ConnectingArkansasProgram.com or call 501-255-1519.

Sincerely,

Scott E. Bennett. P.E.

Director of Highways and Transportation

## TRANSPORTATION DEPARTMENT

Scott E. Bennett, P.E.

Director

Telephone: (501) 569-2000

Voice/TTY: 711





P.O. Box 2261 Little Rock, AR 72203-2261 Telefax: (501) 569-2400 www.ArkansasHighways.com

March 30, 2015

Bethel AME Church 600 N Cedar St North Little Rock, AR 72114

SUBJECT: Notice of I-30 and I-40 Public Meeting in Little Rock

AHTD Job No. CA0602

I-530-Hwy.67 (Widening & Reconst.) (I-30 & I-40) I-30 Planning and Environmental Linkages Study

Pulaski County

Greetings:

The Arkansas State Highway and Transportation Department will hold a public meeting in North Little Rock to discuss and present transportation solutions for the Interstate 30 Planning and Environmental Linkages (PEL) study. The study area includes I-30 in Little Rock and North Little Rock from I-40 to I-530, including the Arkansas River Bridge, as well as I-40 from JFK Boulevard to Highway 67.

This meeting will present information on the evaluation and screening of the Reasonable Alternatives (that were presented at the public meeting on January 29, 2015) and the resulting PEL Recommendation(s). The PEL Recommendation(s) will be further refined during the NEPA process. The meeting will be held on Thursday, April 16, 2015 from 4 p.m. – 7 p.m. at the Horace Mann Arts and Science Magnet Middle School (Cafeteria), 1000 East Roosevelt Road, Little Rock.

This "open house" meeting is for the public to view maps and exhibits, ask questions, and provide input on the study. This information may be of interest to the members of your congregation, especially those whom may be affected by this project, and your announcement will increase interest in highway development in general. Thank you for your consideration. If you have any questions, please contact info@ConnectingArkansasProgram.com or call 501-255-1519.

Sincerely,

Scott E. Bennett. P.E.

Director of Highways and Transportation

### TRANSPORTATION DEPARTMENT

Scott E. Bennett, P.E.

Director

Telephone: (501) 569-2000

Voice/TTY: 711





P.O. Box 2261 Little Rock, AR 72203-2261 Telefax: (501) 569-2400

www.ArkansasHighways.com

March 30, 2015

African Methodist Episcopal Church 604 N Locust St North Little Rock, AR 72114

SUBJECT: Notice of I-30 and I-40 Public Meeting in Little Rock

AHTD Job No. CA0602

I-530-Hwy.67 (Widening & Reconst.) (I-30 & I-40)
I-30 Planning and Environmental Linkages Study

Pulaski County

Greetings:

The Arkansas State Highway and Transportation Department will hold a public meeting in North Little Rock to discuss and present transportation solutions for the Interstate 30 Planning and Environmental Linkages (PEL) study. The study area includes I-30 in Little Rock and North Little Rock from I-40 to I-530, including the Arkansas River Bridge, as well as I-40 from JFK Boulevard to Highway 67.

This meeting will present information on the evaluation and screening of the Reasonable Alternatives (that were presented at the public meeting on January 29, 2015) and the resulting PEL Recommendation(s). The PEL Recommendation(s) will be further refined during the NEPA process. The meeting will be held on Thursday, April 16, 2015 from 4 p.m. – 7 p.m. at the Horace Mann Arts and Science Magnet Middle School (Cafeteria), 1000 East Roosevelt Road, Little Rock.

This "open house" meeting is for the public to view maps and exhibits, ask questions, and provide input on the study. This information may be of interest to the members of your congregation, especially those whom may be affected by this project, and your announcement will increase interest in highway development in general. Thank you for your consideration. If you have any questions, please contact info@ConnectingArkansasProgram.com or call 501-255-1519.

Sincerely,

Scott E. Bennett, P.E.

Director of Highways and Transportation

### TRANSPORTATION DEPARTMENT

Scott E. Bennett, P.E.

Director

Telephone: (501) 569-2000

Voice/TTY: 711





P.O. Box 2261 Little Rock, AR 72203-2261 Telefax: (501) 569-2400 www.ArkansasHighways.com

March 30, 2015

Cathedral of St Andrew 617 Louisiana St Little Rock, AR 72201

SUBJECT: Notice of I-30 and I-40 Public Meeting in Little Rock

AHTD Job No. CA0602

I-530-Hwy.67 (Widening & Reconst.) (I-30 & I-40) I-30 Planning and Environmental Linkages Study

Pulaski County

Greetings:

The Arkansas State Highway and Transportation Department will hold a public meeting in North Little Rock to discuss and present transportation solutions for the Interstate 30 Planning and Environmental Linkages (PEL) study. The study area includes I-30 in Little Rock and North Little Rock from I-40 to I-530, including the Arkansas River Bridge, as well as I-40 from JFK Boulevard to Highway 67.

This meeting will present information on the evaluation and screening of the Reasonable Alternatives (that were presented at the public meeting on January 29, 2015) and the resulting PEL Recommendation(s). The PEL Recommendation(s) will be further refined during the NEPA process. The meeting will be held on Thursday, April 16, 2015 from 4 p.m. – 7 p.m. at the Horace Mann Arts and Science Magnet Middle School (Cafeteria), 1000 East Roosevelt Road, Little Rock.

This "open house" meeting is for the public to view maps and exhibits, ask questions, and provide input on the study. This information may be of interest to the members of your congregation, especially those whom may be affected by this project, and your announcement will increase interest in highway development in general. Thank you for your consideration. If you have any questions, please contact info@ConnectingArkansasProgram.com or call 501-255-1519.

Sincerely,

Scott E. Bennett. P.E.

Director of Highways and Transportation

## TRANSPORTATION DEPARTMENT

Scott E. Bennett, P.E.

Director

Telephone: (501) 569-2000

Voice/TTY: 711





P.O. Box 2261 Little Rock, AR 72203-2261 Telefax: (501) 569-2400 www.ArkansasHighways.com

March 30, 2015

River City Church 620 Curtis Sykes Dr North Little Rock, AR 72114

SUBJECT: Notice of I-30 and I-40 Public Meeting in Little Rock

AHTD Job No. CA0602

I-530-Hwy.67 (Widening & Reconst.) (I-30 & I-40) I-30 Planning and Environmental Linkages Study

Pulaski County

Greetings:

The Arkansas State Highway and Transportation Department will hold a public meeting in North Little Rock to discuss and present transportation solutions for the Interstate 30 Planning and Environmental Linkages (PEL) study. The study area includes I-30 in Little Rock and North Little Rock from I-40 to I-530, including the Arkansas River Bridge, as well as I-40 from JFK Boulevard to Highway 67.

This meeting will present information on the evaluation and screening of the Reasonable Alternatives (that were presented at the public meeting on January 29, 2015) and the resulting PEL Recommendation(s). The PEL Recommendation(s) will be further refined during the NEPA process. The meeting will be held on Thursday, April 16, 2015 from 4 p.m. – 7 p.m. at the Horace Mann Arts and Science Magnet Middle School (Cafeteria), 1000 East Roosevelt Road, Little Rock.

This "open house" meeting is for the public to view maps and exhibits, ask questions, and provide input on the study. This information may be of interest to the members of your congregation, especially those whom may be affected by this project, and your announcement will increase interest in highway development in general. Thank you for your consideration. If you have any questions, please contact info@ConnectingArkansasProgram.com or call 501-255-1519.

Sincerely,

Scott E. Bennett, P.E.

Director of Highways and Transportation

## TRANSPORTATION DEPARTMENT

Scott E. Bennett, P.E.

Director

Telephone: (501) 569-2000

Voice/TTY: 711





P.O. Box 2261 Little Rock, AR 72203-2261 Telefax: (501) 569-2400 www.ArkansasHighways.com

March 30, 2015

Living Word Learning & Worship Center 621 E. 21st Street Little Rock, AR 72206

SUBJECT: Notice of I-30 and I-40 Public Meeting in Little Rock

AHTD Job No. CA0602

I-530-Hwy.67 (Widening & Reconst.) (I-30 & I-40) I-30 Planning and Environmental Linkages Study

Pulaski County

Greetings:

The Arkansas State Highway and Transportation Department will hold a public meeting in North Little Rock to discuss and present transportation solutions for the Interstate 30 Planning and Environmental Linkages (PEL) study. The study area includes I-30 in Little Rock and North Little Rock from I-40 to I-530, including the Arkansas River Bridge, as well as I-40 from JFK Boulevard to Highway 67.

This meeting will present information on the evaluation and screening of the Reasonable Alternatives (that were presented at the public meeting on January 29, 2015) and the resulting PEL Recommendation(s). The PEL Recommendation(s) will be further refined during the NEPA process. The meeting will be held on Thursday, April 16, 2015 from 4 p.m. – 7 p.m. at the Horace Mann Arts and Science Magnet Middle School (Cafeteria), 1000 East Roosevelt Road, Little Rock.

This "open house" meeting is for the public to view maps and exhibits, ask questions, and provide input on the study. This information may be of interest to the members of your congregation, especially those whom may be affected by this project, and your announcement will increase interest in highway development in general. Thank you for your consideration. If you have any questions, please contact info@ConnectingArkansasProgram.com or call 501-255-1519.

Sincerely,

Scott E. Bennett. P.E.

Director of Highways and Transportation

## TRANSPORTATION DEPARTMENT

Scott E. Bennett, P.E.

Director

Telephone: (501) 569-2000

Voice/TTY: 711





P.O. Box 2261 Little Rock, AR 72203-2261 Telefax: (501) 569-2400 www.ArkansasHighways.com

March 30, 2015

First United Methodist Church 723 Center St Little Rock, AR 72201

SUBJECT: Notice of I-30 and I-40 Public Meeting in Little Rock

AHTD Job No. CA0602

I-530-Hwy.67 (Widening & Reconst.) (I-30 & I-40) I-30 Planning and Environmental Linkages Study

Pulaski County

Greetings:

The Arkansas State Highway and Transportation Department will hold a public meeting in North Little Rock to discuss and present transportation solutions for the Interstate 30 Planning and Environmental Linkages (PEL) study. The study area includes I-30 in Little Rock and North Little Rock from I-40 to I-530, including the Arkansas River Bridge, as well as I-40 from JFK Boulevard to Highway 67.

This meeting will present information on the evaluation and screening of the Reasonable Alternatives (that were presented at the public meeting on January 29, 2015) and the resulting PEL Recommendation(s). The PEL Recommendation(s) will be further refined during the NEPA process. The meeting will be held on Thursday, April 16, 2015 from 4 p.m. – 7 p.m. at the Horace Mann Arts and Science Magnet Middle School (Cafeteria), 1000 East Roosevelt Road, Little Rock.

This "open house" meeting is for the public to view maps and exhibits, ask questions, and provide input on the study. This information may be of interest to the members of your congregation, especially those whom may be affected by this project, and your announcement will increase interest in highway development in general. Thank you for your consideration. If you have any questions, please contact info@ConnectingArkansasProgram.com or call 501-255-1519.

Sincerely,

Scott E. Bennett. P.E.

Director of Highways and Transportation

## TRANSPORTATION DEPARTMENT

Scott E. Bennett, P.E.

Director

Telephone: (501) 569-2000

Voice/TTY: 711





P.O. Box 2261 Little Rock, AR 72203-2261 Telefax: (501) 569-2400 www.ArkansasHighways.com

March 30, 2015

First Presbyterian Church of Little Rock 800 Scott St Little Rock, AR 72201

SUBJECT: Notice of I-30 and I-40 Public Meeting in Little Rock

AHTD Job No. CA0602

I-530-Hwy.67 (Widening & Reconst.) (I-30 & I-40) I-30 Planning and Environmental Linkages Study

Pulaski County

Greetings:

The Arkansas State Highway and Transportation Department will hold a public meeting in North Little Rock to discuss and present transportation solutions for the Interstate 30 Planning and Environmental Linkages (PEL) study. The study area includes I-30 in Little Rock and North Little Rock from I-40 to I-530, including the Arkansas River Bridge, as well as I-40 from JFK Boulevard to Highway 67.

This meeting will present information on the evaluation and screening of the Reasonable Alternatives (that were presented at the public meeting on January 29, 2015) and the resulting PEL Recommendation(s). The PEL Recommendation(s) will be further refined during the NEPA process. The meeting will be held on Thursday, April 16, 2015 from 4 p.m. – 7 p.m. at the Horace Mann Arts and Science Magnet Middle School (Cafeteria), 1000 East Roosevelt Road, Little Rock.

This "open house" meeting is for the public to view maps and exhibits, ask questions, and provide input on the study. This information may be of interest to the members of your congregation, especially those whom may be affected by this project, and your announcement will increase interest in highway development in general. Thank you for your consideration. If you have any questions, please contact info@ConnectingArkansasProgram.com or call 501-255-1519.

Sincerely,

Scott E. Bennett, P.E.

Director of Highways and Transportation

## TRANSPORTATION DEPARTMENT

Scott E. Bennett, P.E.

Director

Telephone: (501) 569-2000

Voice/TTY: 711





P.O. Box 2261 Little Rock, AR 72203-2261 Telefax: (501) 569-2400 www.ArkansasHighways.com

March 30, 2015

St Edward Catholic Church 801 Sherman St Little Rock, AR 72202

SUBJECT: Notice of I-30 and I-40 Public Meeting in Little Rock

AHTD Job No. CA0602

I-530-Hwy.67 (Widening & Reconst.) (I-30 & I-40) I-30 Planning and Environmental Linkages Study

Pulaski County

Greetings:

The Arkansas State Highway and Transportation Department will hold a public meeting in North Little Rock to discuss and present transportation solutions for the Interstate 30 Planning and Environmental Linkages (PEL) study. The study area includes I-30 in Little Rock and North Little Rock from I-40 to I-530, including the Arkansas River Bridge, as well as I-40 from JFK Boulevard to Highway 67.

This meeting will present information on the evaluation and screening of the Reasonable Alternatives (that were presented at the public meeting on January 29, 2015) and the resulting PEL Recommendation(s). The PEL Recommendation(s) will be further refined during the NEPA process. The meeting will be held on Thursday, April 16, 2015 from 4 p.m. – 7 p.m. at the Horace Mann Arts and Science Magnet Middle School (Cafeteria), 1000 East Roosevelt Road, Little Rock.

This "open house" meeting is for the public to view maps and exhibits, ask questions, and provide input on the study. This information may be of interest to the members of your congregation, especially those whom may be affected by this project, and your announcement will increase interest in highway development in general. Thank you for your consideration. If you have any questions, please contact info@ConnectingArkansasProgram.com or call 501-255-1519.

Sincerely,

Scott E. Bennett. P.E.

Director of Highways and Transportation

## TRANSPORTATION DEPARTMENT

Scott E. Bennett, P.E.

Director

Telephone: (501) 569-2000

Voice/TTY: 711





P.O. Box 2261 Little Rock, AR 72203-2261 Telefax: (501) 569-2400 www.ArkansasHighways.com

March 30, 2015

First Baptist Church 811 S.A. Jones Drive North Little Rock, AR 72114

SUBJECT: Notice of I-30 and I-40 Public Meeting in Little Rock

AHTD Job No. CA0602

I-530-Hwy.67 (Widening & Reconst.) (I-30 & I-40) I-30 Planning and Environmental Linkages Study

Pulaski County

Greetings:

The Arkansas State Highway and Transportation Department will hold a public meeting in North Little Rock to discuss and present transportation solutions for the Interstate 30 Planning and Environmental Linkages (PEL) study. The study area includes I-30 in Little Rock and North Little Rock from I-40 to I-530, including the Arkansas River Bridge, as well as I-40 from JFK Boulevard to Highway 67.

This meeting will present information on the evaluation and screening of the Reasonable Alternatives (that were presented at the public meeting on January 29, 2015) and the resulting PEL Recommendation(s). The PEL Recommendation(s) will be further refined during the NEPA process. The meeting will be held on Thursday, April 16, 2015 from 4 p.m. – 7 p.m. at the Horace Mann Arts and Science Magnet Middle School (Cafeteria), 1000 East Roosevelt Road, Little Rock.

This "open house" meeting is for the public to view maps and exhibits, ask questions, and provide input on the study. This information may be of interest to the members of your congregation, especially those whom may be affected by this project, and your announcement will increase interest in highway development in general. Thank you for your consideration. If you have any questions, please contact info@ConnectingArkansasProgram.com or call 501-255-1519.

Sincerely,

Scott E. Bennett. P.E.

Director of Highways and Transportation

## TRANSPORTATION DEPARTMENT

Scott E. Bennett, P.E.

Director

Telephone: (501) 569-2000

Voice/TTY: 711





P.O. Box 2261 Little Rock, AR 72203-2261 Telefax: (501) 569-2400 www.ArkansasHighways.com

March 30, 2015

St. Edwards Hall 815 Sherman St Little Rock, AR 72202

SUBJECT: Notice of I-30 and I-40 Public Meeting in Little Rock

AHTD Job No. CA0602

I-530-Hwy.67 (Widening & Reconst.) (I-30 & I-40) I-30 Planning and Environmental Linkages Study

Pulaski County

Greetings:

The Arkansas State Highway and Transportation Department will hold a public meeting in North Little Rock to discuss and present transportation solutions for the Interstate 30 Planning and Environmental Linkages (PEL) study. The study area includes I-30 in Little Rock and North Little Rock from I-40 to I-530, including the Arkansas River Bridge, as well as I-40 from JFK Boulevard to Highway 67.

This meeting will present information on the evaluation and screening of the Reasonable Alternatives (that were presented at the public meeting on January 29, 2015) and the resulting PEL Recommendation(s). The PEL Recommendation(s) will be further refined during the NEPA process. The meeting will be held on Thursday, April 16, 2015 from 4 p.m. – 7 p.m. at the Horace Mann Arts and Science Magnet Middle School (Cafeteria), 1000 East Roosevelt Road, Little Rock.

This "open house" meeting is for the public to view maps and exhibits, ask questions, and provide input on the study. This information may be of interest to the members of your congregation, especially those whom may be affected by this project, and your announcement will increase interest in highway development in general. Thank you for your consideration. If you have any questions, please contact info@ConnectingArkansasProgram.com or call 501-255-1519.

Sincerely,

Scott E. Bennett. P.E.

Director of Highways and Transportation

## TRANSPORTATION DEPARTMENT

Scott E. Bennett, P.E.

Director

Telephone: (501) 569-2000

Voice/TTY: 711





P.O. Box 2261 Little Rock, AR 72203-2261 Telefax: (501) 569-2400 www.ArkansasHighways.com

March 30, 2015

Eighth Street Baptist Church 821 Hickory St North Little Rock, AR 72214

SUBJECT: Notice of I-30 and I-40 Public Meeting in Little Rock

AHTD Job No. CA0602

I-530-Hwy.67 (Widening & Reconst.) (I-30 & I-40) I-30 Planning and Environmental Linkages Study

Pulaski County

Greetings:

The Arkansas State Highway and Transportation Department will hold a public meeting in North Little Rock to discuss and present transportation solutions for the Interstate 30 Planning and Environmental Linkages (PEL) study. The study area includes I-30 in Little Rock and North Little Rock from I-40 to I-530, including the Arkansas River Bridge, as well as I-40 from JFK Boulevard to Highway 67.

This meeting will present information on the evaluation and screening of the Reasonable Alternatives (that were presented at the public meeting on January 29, 2015) and the resulting PEL Recommendation(s). The PEL Recommendation(s) will be further refined during the NEPA process. The meeting will be held on Thursday, April 16, 2015 from 4 p.m. – 7 p.m. at the Horace Mann Arts and Science Magnet Middle School (Cafeteria), 1000 East Roosevelt Road, Little Rock.

This "open house" meeting is for the public to view maps and exhibits, ask questions, and provide input on the study. This information may be of interest to the members of your congregation, especially those whom may be affected by this project, and your announcement will increase interest in highway development in general. Thank you for your consideration. If you have any questions, please contact info@ConnectingArkansasProgram.com or call 501-255-1519.

Sincerely,

Scott E. Bennett. P.E.

Director of Highways and Transportation

## TRANSPORTATION DEPARTMENT

Scott E. Bennett, P.E.

Director

Telephone: (501) 569-2000

Voice/TTY: 711





P.O. Box 2261 Little Rock, AR 72203-2261 Telefax: (501) 569-2400

www.ArkansasHighways.com

March 30, 2015

Independent Baptist Church 822 North Locust Street North Little Rock, AR 72114

SUBJECT: Notice of I-30 and I-40 Public Meeting in Little Rock

AHTD Job No. CA0602

I-530-Hwy.67 (Widening & Reconst.) (I-30 & I-40) I-30 Planning and Environmental Linkages Study

Pulaski County

Greetings:

The Arkansas State Highway and Transportation Department will hold a public meeting in North Little Rock to discuss and present transportation solutions for the Interstate 30 Planning and Environmental Linkages (PEL) study. The study area includes I-30 in Little Rock and North Little Rock from I-40 to I-530, including the Arkansas River Bridge, as well as I-40 from JFK Boulevard to Highway 67.

This meeting will present information on the evaluation and screening of the Reasonable Alternatives (that were presented at the public meeting on January 29, 2015) and the resulting PEL Recommendation(s). The PEL Recommendation(s) will be further refined during the NEPA process. The meeting will be held on Thursday, April 16, 2015 from 4 p.m. – 7 p.m. at the Horace Mann Arts and Science Magnet Middle School (Cafeteria), 1000 East Roosevelt Road, Little Rock.

This "open house" meeting is for the public to view maps and exhibits, ask questions, and provide input on the study. This information may be of interest to the members of your congregation, especially those whom may be affected by this project, and your announcement will increase interest in highway development in general. Thank you for your consideration. If you have any questions, please contact info@ConnectingArkansasProgram.com or call 501-255-1519.

Sincerely,

Scott E. Bennett, P.E.

Director of Highways and Transportation

## TRANSPORTATION DEPARTMENT

Scott E. Bennett, P.E.

Director

Telephone: (501) 569-2000

Voice/TTY: 711





P.O. Box 2261 Little Rock, AR 72203-2261 Telefax: (501) 569-2400 www.ArkansasHighways.com

March 30, 2015

Lamp Light Baptist Church 824 Curtis Sykes Dr. North Little Rock, AR 72114

SUBJECT: Notice of I-30 and I-40 Public Meeting in Little Rock

AHTD Job No. CA0602

I-530-Hwy.67 (Widening & Reconst.) (I-30 & I-40) I-30 Planning and Environmental Linkages Study

Pulaski County

Greetings:

The Arkansas State Highway and Transportation Department will hold a public meeting in North Little Rock to discuss and present transportation solutions for the Interstate 30 Planning and Environmental Linkages (PEL) study. The study area includes I-30 in Little Rock and North Little Rock from I-40 to I-530, including the Arkansas River Bridge, as well as I-40 from JFK Boulevard to Highway 67.

This meeting will present information on the evaluation and screening of the Reasonable Alternatives (that were presented at the public meeting on January 29, 2015) and the resulting PEL Recommendation(s). The PEL Recommendation(s) will be further refined during the NEPA process. The meeting will be held on Thursday, April 16, 2015 from 4 p.m. – 7 p.m. at the Horace Mann Arts and Science Magnet Middle School (Cafeteria), 1000 East Roosevelt Road, Little Rock.

This "open house" meeting is for the public to view maps and exhibits, ask questions, and provide input on the study. This information may be of interest to the members of your congregation, especially those whom may be affected by this project, and your announcement will increase interest in highway development in general. Thank you for your consideration. If you have any questions, please contact info@ConnectingArkansasProgram.com or call 501-255-1519.

Sincerely,

Scott E. Bennett, P.E.

Director of Highways and Transportation

## TRANSPORTATION DEPARTMENT

Scott E. Bennett, P.E.

Director

Telephone: (501) 569-2000

Voice/TTY: 711





P.O. Box 2261 Little Rock, AR 72203-2261 Telefax: (501) 569-2400 www.ArkansasHighways.com

March 30, 2015

Disciples of Love Church 924 E 14th St North Little Rock, AR 72114

SUBJECT: Notice of I-30 and I-40 Public Meeting in Little Rock

AHTD Job No. CA0602

I-530-Hwy.67 (Widening & Reconst.) (I-30 & I-40) I-30 Planning and Environmental Linkages Study

Pulaski County

Greetings:

The Arkansas State Highway and Transportation Department will hold a public meeting in North Little Rock to discuss and present transportation solutions for the Interstate 30 Planning and Environmental Linkages (PEL) study. The study area includes I-30 in Little Rock and North Little Rock from I-40 to I-530, including the Arkansas River Bridge, as well as I-40 from JFK Boulevard to Highway 67.

This meeting will present information on the evaluation and screening of the Reasonable Alternatives (that were presented at the public meeting on January 29, 2015) and the resulting PEL Recommendation(s). The PEL Recommendation(s) will be further refined during the NEPA process. The meeting will be held on Thursday, April 16, 2015 from 4 p.m. – 7 p.m. at the Horace Mann Arts and Science Magnet Middle School (Cafeteria), 1000 East Roosevelt Road, Little Rock.

This "open house" meeting is for the public to view maps and exhibits, ask questions, and provide input on the study. This information may be of interest to the members of your congregation, especially those whom may be affected by this project, and your announcement will increase interest in highway development in general. Thank you for your consideration. If you have any questions, please contact info@ConnectingArkansasProgram.com or call 501-255-1519.

Sincerely,

Scott E. Bennett, P.E.

Director of Highways and Transportation

## TRANSPORTATION DEPARTMENT

Scott E. Bennett, P.E.

Director

Telephone: (501) 569-2000

Voice/TTY: 711





P.O. Box 2261 Little Rock, AR 72203-2261 Telefax: (501) 569-2400 www.ArkansasHighways.com

March 30, 2015

Epoch Church P.O. Box 2623 Little Rock, ar 72203

SUBJECT: Notice of I-30 and I-40 Public Meeting in Little Rock

AHTD Job No. CA0602

I-530-Hwy.67 (Widening & Reconst.) (I-30 & I-40) I-30 Planning and Environmental Linkages Study

Pulaski County

Greetings:

The Arkansas State Highway and Transportation Department will hold a public meeting in North Little Rock to discuss and present transportation solutions for the Interstate 30 Planning and Environmental Linkages (PEL) study. The study area includes I-30 in Little Rock and North Little Rock from I-40 to I-530, including the Arkansas River Bridge, as well as I-40 from JFK Boulevard to Highway 67.

This meeting will present information on the evaluation and screening of the Reasonable Alternatives (that were presented at the public meeting on January 29, 2015) and the resulting PEL Recommendation(s). The PEL Recommendation(s) will be further refined during the NEPA process. The meeting will be held on Thursday, April 16, 2015 from 4 p.m. – 7 p.m. at the Horace Mann Arts and Science Magnet Middle School (Cafeteria), 1000 East Roosevelt Road, Little Rock.

This "open house" meeting is for the public to view maps and exhibits, ask questions, and provide input on the study. This information may be of interest to the members of your congregation, especially those whom may be affected by this project, and your announcement will increase interest in highway development in general. Thank you for your consideration. If you have any questions, please contact info@ConnectingArkansasProgram.com or call 501-255-1519.

Sincerely,

Scott E. Bennett, P.E.

Director of Highways and Transportation

## **News Release and Public Service Announcements**

#### **News Release**

English Public Service Announcement – Heartbeat 106.7 FM
English Public Service Announcement – Power 92.3 FM
Spanish Public Service Announcement – La Pantera 1440 AM

# INFORMATION RELEASE



## Office of the Director -

ARKANSAS STATE HIGHWAY AND TRANSPORTATION DEPARTMENT P. O. Box 2261 – Little Rock, Arkansas ArkansasHighways.com Telephone (501) 569-2227 Twitter: @AHTD

Contact: Danny Straessle NR 15-095 April 15, 2015

# AHTD TO HOLD PUBLIC INVOLVEMENT MEETING IN LITTLE ROCK

**LITTLE ROCK (4-15)** – The Arkansas State Highway and Transportation Department (AHTD) will hold a public involvement meeting in Little Rock to present and discuss transportation solutions for the Interstate 30 Planning and Environmental Linkages (PEL) Study. The study will identify and document the transportation needs and potential improvements for the study area, which includes I-30 from I-40 to I-530, including the Arkansas River Bridge, as well as I-40 from JFK Boulevard to Highway 67. This project is part of the department's Connecting Arkansas Program (CAP).

This meeting will present information on the evaluation and screening of the Reasonable Alternatives (that were presented at the public meeting on January 29, 2015) and the resulting PEL Recommendation(s). The PEL Recommendation(s) will be further refined during the final environmental process. The meeting will be held Thursday, April 16, from 4:00 p.m. to 7:00 p.m., at Horace Mann Arts and Science Magnet Middle School (Cafeteria), 1000 East Roosevelt Road in Little Rock.

The meeting will be held in an open house format, and the public is invited to visit anytime during the scheduled hours to view displays, ask questions, and provide input on the study. For more information, contact the Arkansas State Highway and Transportation Department's Connecting Arkansas Program Manager at 501-255-1519 or <a href="mailto:info@ConnectingArkansasProgram.com">info@ConnectingArkansasProgram.com</a>.

Click the CAP website links below for materials presented at the previous public meetings:

August 12 & 14, 2014 November 6, 2014 January 29, 2015

NOTICE OF NONDISCRIMINATION: The Arkansas State Highway and Transportation Department (AHTD) complies with all civil rights provisions of federal statutes and related authorities that prohibit discrimination in programs and activities receiving federal financial assistance. Therefore, the Department does not discriminate on the basis of race, sex, color, age, national origin, religion or disability, in the admission, access to and treatment in the Department's programs and activities, as well as the Department's hiring or employment practices. Complaints of alleged discrimination and inquiries regarding the Department's nondiscrimination policies may be directed to Joanna P. McFadden Section Head- EEO/DBE (ADA/504/Title VI Coordinator), P. O. Box 2261, Little Rock, AR 72203, (501) 569-2298, (Voice/TTY 711), or the following email address: Joanna.Mcfadden@arkansashighways.com.

## TRANSPORTATION DEPARTMENT

Scott E. Bennett, P.E.

Director

Telephone: (501) 569-2000

Voice/TTY: 711





P.O. Box 2261 Little Rock, AR 72203-2261 Telefax: (501) 569-2400 www.ArkansasHighways.com

March 23, 2015

Heartbeat 106.7 FM-Signal Media 2400 Cottondale Lane Little Rock, AR 72202

Email: twilson@signalmedia.com

Attn: Tim Wilson

Re: AHTD Job No. CA0602

Dear Mr. Wilson,

Your assistance is requested in publicizing a Public Involvement Meeting that will be held in Little Rock, Arkansas to discuss the I-30 Planning and Environmental Linkage Study. In compliance with Title VI regulations, it is important that we reach as many minority listeners as possible. We have identified Heartbeat 106.7 FM as the station capable of addressing our announcement needs.

Enclosed please find a paid service announcement with general information about the scheduled Public Involvement Meeting that will be held on Thursday, April 16, 2015 from 4:00 p.m. to 7:00 p.m. We request that two 30-second PSAs run Monday, April 6 thru Thursday, April 16, 2015. In addition to the paid spots, we are also requesting the bonus spots at no additional cost as per the contract.

#### Send invoice for payment to:

Arkansas State Highway and Transportation Department Attn: Environmental Division / Yulissa Mendoza

PO# 17-183 P.O. Box 2261 Little Rock, AR 72203

Phone: 501-569-2281 Fax: 501-569-2089

Sincerely,

Ruby Jordan-Johnson Section Head-Public Involvement **Environmental Division** 

## TRANSPORTATION DEPARTMENT

Scott E. Bennett, P.E.

Director

Telephone: (501) 569-2000

Voice/TTY: 711





P.O. Box 2261 Little Rock, AR 72203-2261 Telefax: (501) 569-2400 www.ArkansasHighways.com



# **Public Meeting Notice**

(30 seconds)

The Arkansas State Highway and Transportation Department will conduct a Public Involvement Meeting in Little Rock, Arkansas to discuss and present information on the evaluation and screening of the Reasonable Alternatives and the resulting PEL Recommendation (S) for the Planning and Environmental Linkages Study for Interstate 30 and the Arkansas River Bridge.

The meeting will be held on Thursday, April 16, 2015 from 4:00 p.m. to 7:00 p.m. at the Horace Mann Arts and Science Magnet Middle School (Cafeteria), 1000 East Roosevelt Road in Little Rock.

This will be an "open house" meeting with no formal presentations. The public is invited to visit any time during the scheduled hours to view exhibits, ask questions, and provide input on the study.

This has been a message from Heartbeat 106.7 FM and the Arkansas State Highway and Transportation Department.

###

## TRANSPORTATION DEPARTMENT

Scott E. Bennett, P.E.

Director

Telephone: (501) 569-2000

Voice/TTY: 711





P.O. Box 2261 Little Rock, AR 72203-2261 Telefax: (501) 569-2400 www.ArkansasHighways.com

March 23, 2015

Cumulus Media-Power 92.3FM 700 Wellington Hills Road Little Rock, AR 72211 Email: wally.waller@cumulus.com

Attn: Wally Waller

Re: AHTD Job No. CA0602

Dear Mr. Waller,

Your assistance is requested in publicizing a Public Involvement Meeting that will be held in Little Rock, Arkansas to discuss the I-30 Planning and Environmental Linkage Study. In compliance with Title VI regulations, it is important that we reach as many minority listeners as possible. We have identified Power 92.3 FM as the station capable of addressing our announcement needs.

Enclosed please find a paid service announcement with general information about the scheduled Public Involvement Meeting that will be held on Thursday, April 16, 2015 from 4:00 p.m. to 7:00 p.m. We request that one 60 second PSA run Monday, April 6 thru Thursday, April 16, 2015.

#### Send invoice for payment to:

Arkansas State Highway and Transportation Department

Attn: Environmental Division / Yulissa Mendoza

PO# 17-184 P.O. Box 2261 Little Rock, AR 72203

Phone: 501-569-2281 Fax: 501-569-2089

Sincerely,

Ruby Jordan-Johnson Section Head-Public Involvement Environmental Division

## TRANSPORTATION DEPARTMENT

Scott E. Bennett, P.E.

Director

Telephone: (501) 569-2000

Voice/TTY: 711





P.O. Box 2261 Little Rock, AR 72203-2261 Telefax: (501) 569-2400 www.ArkansasHighways.com



# **Public Meeting Notice**

(60 seconds)

The Arkansas State Highway and Transportation Department will conduct a Public Involvement Meeting in Little Rock, Arkansas to discuss and present information on the evaluation and screening of the Reasonable Alternatives and the resulting PEL Recommendation (S) for the Planning and Environmental Linkages Study for Interstate 30 and the Arkansas River Bridge.

The meeting will be held on Thursday, April 16, 2015 from 4:00 p.m. to 7:00 p.m. at the Horace Mann Arts and Science Magnet Middle School (Cafeteria), 1000 East Roosevelt Road in Little Rock.

This will be an "open house" meeting with no formal presentations. The public is invited to visit any time during the scheduled hours to view exhibits, ask questions, and provide input on the study.

This has been a message from Power 92.3 FM and the Arkansas State Highway and Transportation Department.

###

## TRANSPORTATION DEPARTMENT

Scott E. Bennett, P.E.

Director

Telephone: (501) 569-2000

Voice/TTY: 711





P.O. Box 2261 Little Rock, AR 72203-2261 Telefax: (501) 569-2400 www.ArkansasHighways.com

March 23, 2015

KTUV La Pantera 1440 AM 8211 Geyer Springs Rd., Suite P6 Little Rock, AR 72209 Email: sulvaransandra@hotmail.com

Attn: Sandra Sulvaran

Re: AHTD Job No. CA0602

Dear Ms. Sulvaran,

Your assistance is requested in publicizing a Public Involvement Meeting that will be held in Little Rock, Arkansas to discuss the I-30 Planning and Environmental Linkage Study. In compliance with Title VI regulations, it is important that we reach as many minority listeners as possible. We have identified La Pantera 1440 AM as the station capable of addressing our announcement needs.

Enclosed please find a paid service announcement with general information about the scheduled Public Involvement Meeting that will be held on Thursday, April 16, 2015 from 4:00 p.m. to 7:00 p.m. We request that two 30-second PSAs run Monday, April 6 thru Thursday, April 16, 2015.

#### Send invoice for payment to:

Arkansas State Highway and Transportation Department

Attn: Environmental Division / Yulissa Mendoza

PO# 17-185 P.O. Box 2261 Little Rock, AR 72203

Phone: 501-569-2281 Fax: 501-569-2089

Sincerely,

Ruby Jordan-Johnson Section Head-Public Involvement **Environmental Division** 

### TRANSPORTATION DEPARTMENT

Scott E. Bennett, P.E.

Director

Telephone: (501) 569-2000

Voice/TTY: 711





P.O. Box 2261 Little Rock, AR 72203-2261 Telefax: (501) 569-2400 www.ArkansasHighways.com





# **AVISO DE REUNION PÚBLICA**

(30 segundos)

El Departamento de Carreteras y Transporte del Estado de Arkansas (AHTD, por sus siglas en inglés) realizara una reunión de Participación Pública en Little Rock, Arkansas para discutir y presentar los resultados del estudio sobre la Planeación y Vínculos Ambientales (PEL, por sus siglas en inglés) de la autopista I-30 y el Puente del Rio Arkansas.

La reunión se llevará a cabo el Jueves, 16 de abril del 2015 de 4 p.m. a 7 p.m. en la Cafetería de la Escuela Secundaria de Artes y Ciencias de Horace Mann, 1000 Calle East Roosevelt en Little Rock.

La reunión pública se llevará a cabo en un formato informal y abierto. No habrá presentación formal. Se invita al público a visitar en cualquier momento durante las horas programadas para ver exposiciones, hacer preguntas, y proporcionar comentarios.

Este ha sido un mensaje de La Pantera 1440 AM y El Ministerio de Carreteras y Transporte del Estado de Arkansas.

###

# **Online Advertisements**

Website

**Twitter** 

**Facebook** 

#### **Websites**

### **Connecting Arkansas Program**



I-30: Pulaski County > Meetings > April 16 Public Involvement: I-30 Planning and Environmental Linkages Study

#### April 16 Public Involvement: I-30 Planning and Environmental Linkages Study

The Arkansas State Highway and Transportation Department (AHTD) will conduct a public involvement meeting to discuss and present transportation solutions for the Interstate 30 Planning and Environmental Linkages (PEL) Study. The study area includes I-30 in Little Rock and North Little Rock from I-40 to I-530, including the Arkansas River Bridge, as well as I-40 from JFK Blvd. to Hwy. 67.

This meeting will present information on the evaluation and screening of the Reasonable Alternatives (that were presented at the public meeting on January 29, 2015) and the resulting PEL Recommendation(s). The PEL Recommendation(s) will be further refined during the NEPA process.

This will be an "open house" meeting with no formal presentations. The public is invited to visit any time during the scheduled hours to view maps and exhibits, ask questions, and provide input on the study.

#### What

Public Involvement Meeting to discuss and present transportation solutions for the I-30 Planning and Environmental Linkages Study. The study area includes I-30 in Little Rock and North Little Rock from I-40 to I-530, including the Arkansas River Bridge, as well as I-40 from JFK Blvd. to Hwy. 67. This meeting will present information on the evaluation and screening of the Reasonable Alternatives (that were presented at the public meeting on January 29, 2015) and the resulting PEL Recommendation(s). The PEL Recommendation(s) will be further refined during the NEPA process.

#### When

Thursday, April 16, 2015 4:00 p.m. to 7:00 p.m.

#### Where

Horace Mann Arts and Science Magnet Middle School (Cafeteria) 1000 East Roosevelt Road in Little Rock

#### Contact

Jon Hetzel, Communications Manager - Connecting Arkansas Program



#### Corridors

I-30: Pulaski County

I-30: Saline County

I-40: Pulaski County

I-49: Washington/Benton County

I-630: Pulaski County

Highway 18: Craighead/Mississippi County

Highway 64: Crittenden County

Highway 64: White County

Highway 65: Boone/Newton County

Highway 65: Van Buren County

Highway 67: Pulaski/Lonoke County

Highway 70: Garland/Saline County

Highway 82: Columbia/Union County

Highway 82/425: Ashley County



I-30: Pulaski County > Press Releases > AHTD To Hold Public Involvement Meeting In Little Rock

AHTD To Hold Public Involvement Meeting In Little Rock

Information Release Arkansas State Highway and Transportation Department NR 15-095 April 15, 2015

LITTLE ROCK (4-15) - The Arkansas State Highway and Transportation Department (AHTD) will hold a public involvement meeting in Little Rock to present and discuss transportation solutions for the Interstate 30 Planning and Environmental Linkages (PEL) Study. The study will identify and document the transportation needs and potential improvements for the study area, which includes I-30 from I-40 to I-530, including the Arkansas River Bridge, as well as I-40 from JFK Boulevard to Highway 67. This project is part of the department's Connecting Arkansas Program (CAP).

This meeting will present information on the evaluation and screening of the Reasonable Alternatives (that were presented at the public meeting on January 29, 2015) and the resulting PEL Recommendation(s). The PEL Recommendation(s) will be further refined during the final environmental process. The meeting will be held Thursday, April 16, from 4:00 p.m. to 7:00 p.m., at Horace Mann Arts and Science Magnet Middle School (Cafeteria), 1000 East Roosevelt Road in Little Rock.

The meeting will be held in an open house format, and the public is invited to visit anytime during the scheduled hours to view displays, ask questions, and provide input on the study. For more information, contact the Arkansas State Highway and Transportation Department's Connecting Arkansas Program Manager at 501-255-1519 or info@ConnectingArkansasProgram.com.

Click the CAP website links below for materials presented at the previous public meetings: August 12 & 14, 2014 November 6, 2014

January 29, 2015

NOTICE OF NONDISCRIMINATION: The Arkansas State Highway and Transportation Department (AHTD) complies with all civil rights provisions of federal statutes and related authorities that prohibit discrimination in programs and activities receiving federal financial assistance. Therefore, the Department does not discriminate on the basis of race, sex, color, age, national origin, religion or disability, in the admission, access to and treatment in the Department's programs and activities, as well as the Department's hiring or employment practices. Complaints of alleged discrimination and inquiries regarding the Department's nondiscrimination policies may be directed to Joanna P. McFadden Section Head- EEO/DBE (ADA/504/Title VI Coordinator), P. O. Box 2261, Little Rock, AR 72203, (501) 569-2298, (Voice/TTY 711), or the following email address: Joanna.Mcfadden@arkansashighways.com.



#### Corridors

I-30: Pulaski County

I-30: Saline County

I-40: Pulaski County

I-49: Washington/Benton County

I-630: Pulaski County

Highway 18: Craighead/Mississippi County

Highway 64: Crittenden County

Highway 64: White County

Highway 65: Boone/Newton County

Highway 65: Van Buren County

Highway 67: Pulaski/Lonoke County

Highway 70: Garland/Saline County

Highway 82: Columbia/Union County Highway 82/425: Ashley County

Highway 167: Calhoun County

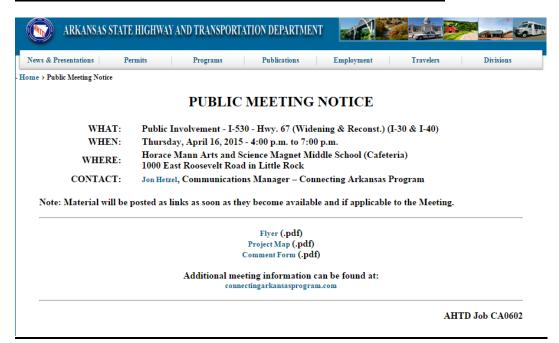
Highway 270: Garland County

Highway 412: Benton County

Highway 412: Lawrence/Greene County

Highway 549: Benton County

### **Arkansas State Highway and Transportation Department**



### **Metroplan**



#### **TWITTER**

### <u>Metroplan</u>





AHTD public mtg open house re I-30, I-40, I-530 widening: 4-7 Apr 16 @ Horace Mann Magnet Middle School. View maps & provide your input.







Public mtg open house about highway widenings: I-30, I-40, I-530. 4-7 Apr 16 @ Horace Mann Magnet Middle School. View maps & provide input.

7:28 AM - 14 Apr 2015

#### **Facebook**

### <u>Metroplan</u>



The Arkansas State Highway and Transportation Department (AHTD) is holding a public meeting April 16 in Little Rock to present information on the evaluation and screening of the Reasonable Alternatives (that were presented at the public meeting on January 29, 2015) and the resulting recommendation(s). The study area includes I-30 in Little Rock and North Little Rock from I-40 to I-530, including the Arkansas River Bridge, as well as I-40 from JFK Boulevard to Highway 67.

This will be an open house meeting with no formal presentations. The public is invited to visit any time during the scheduled hours to view maps and exhibits, ask questions, and provide input on the study.

# OPEN HOUSE PUBLIC MEETING NOTICE



WHAT: Public Involvement Meeting to discuss and present

transportation solutions for the I-30 Planning and

Environmental Linkages Study. The study area includes

I-30 in Little Rock and North Little Rock from I-40 to I-530, including the Arkansas River Bridge,

as well as I-40 from JFK Blvd. to Hwy. 67.

WHEN: Thursday, April 16, 2015

4:00 p.m. to 7:00 p.m.

WHERE: Horace Mann Arts and Science Magnet Middle School

(Cafeteria)

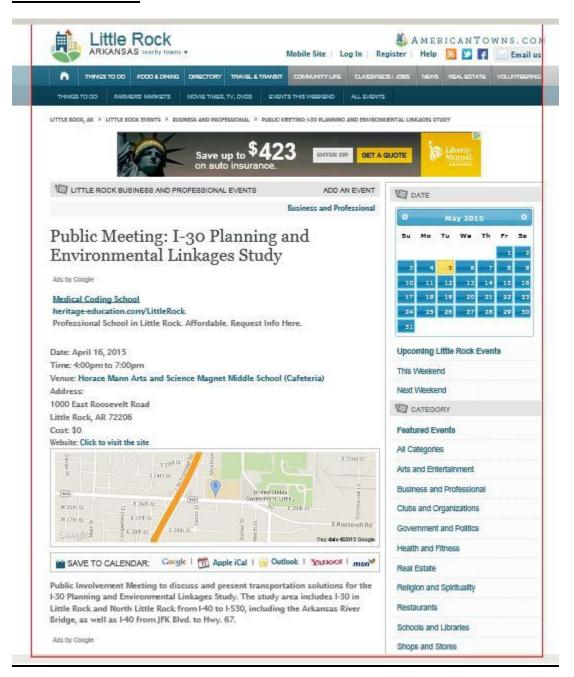
1000 East Roosevelt Road

Little Rock, AR

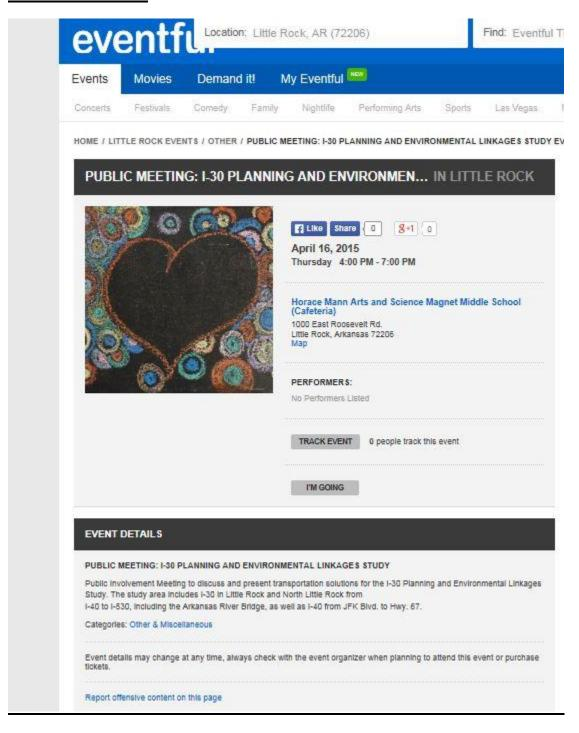


### **Community Calendars**

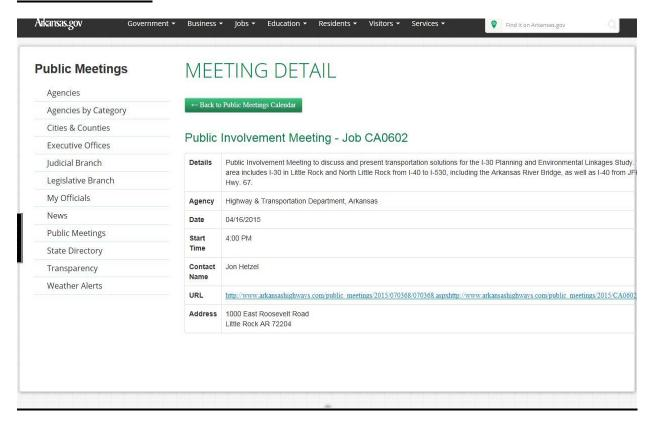
### **American Towns**



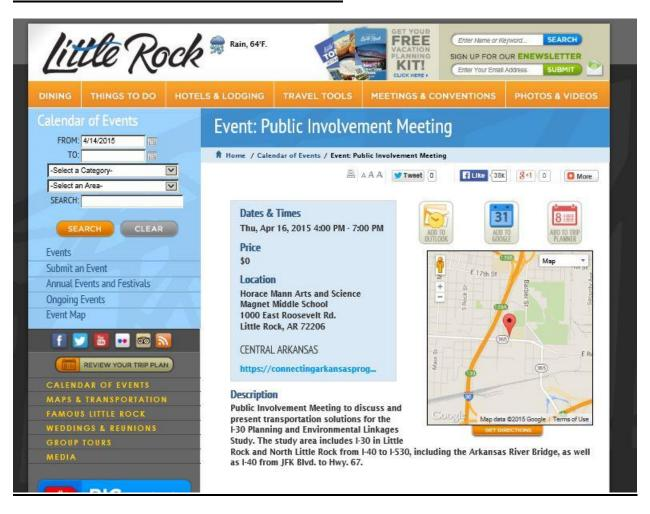
### **Arkansas Eventful**



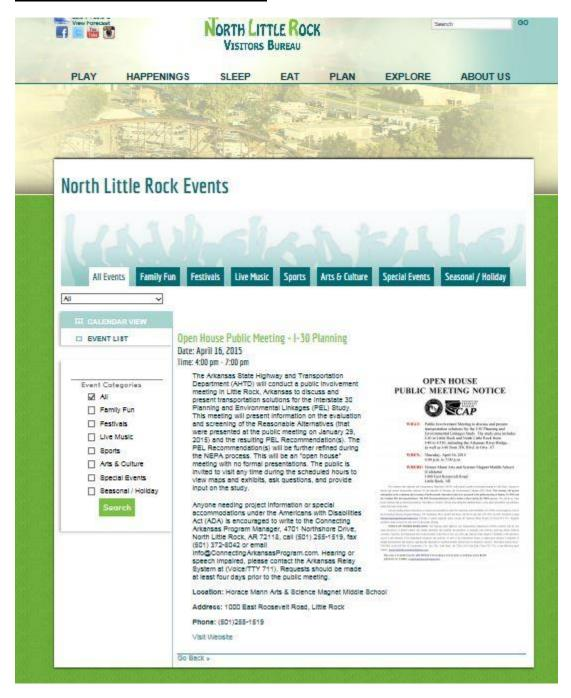
### **State of Arkansas**



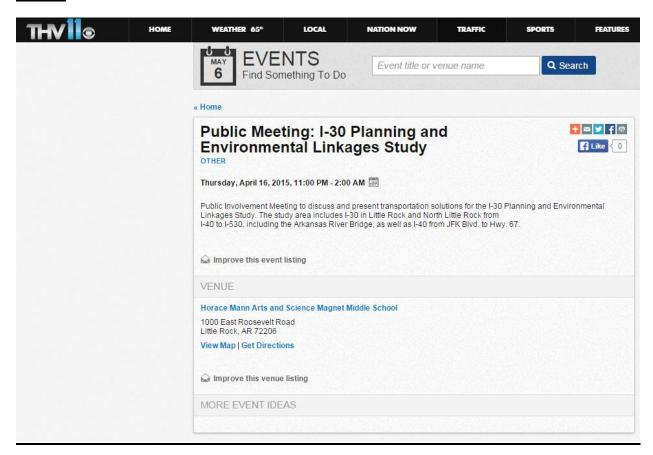
#### **Little Rock Convention and Visitors Bureau**



### **North Little Rock Visitors Bureau**

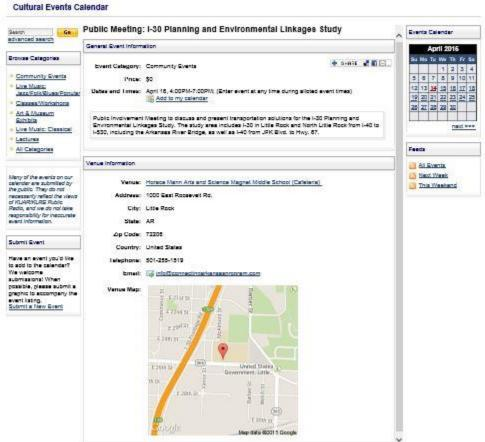


### **THV11**



#### **FM 89.1 KUAR**





Attachment B: Sign In Sheets





Location: Horace Mann Arts and Science Magnet Middle School (Cafeteria)

Job Name: I-530 – Hwy. 67 (I-30)(I-40)

**Job No:** CA0602 **Date:** April 16, 2015

| Please Print              |                                    |                            |  |                                     |                      |  |  |
|---------------------------|------------------------------------|----------------------------|--|-------------------------------------|----------------------|--|--|
| Name                      | Address                            | E-Mail                     | Representing:<br>Organization or<br>"Self" | How did you hear about the meeting? | Elected<br>Official? |  |  |
| 1. BILL HENRY             | Λ                                  | Shentyelitherock, or       |  |                                     |                      |  |  |
| 2. Marilin, Plank         | 2222 Scott St L.                   | PLANTSS Gaol.com           | Self                                       | Newspaper                           |                      |  |  |
| 3. KOBGET E. FLANTISK     | 2222 SCOTT, ST LIR                 | Plants (a) Ool. Cou        | 5E/F,                                      | Mous Paras                          |                      |  |  |
| 4. Thurman Sue Noore      | 2801 Mal strom Circle, Steron      |                            | self                                       | leller                              |                      |  |  |
| 5. Ston Hastings          | 2800 Vance St LR                   | Show Moordist con          | self                                       | mail                                |                      |  |  |
| 6. Wilma Thomas           | 1500 weekst 2R                     |                            | Silf                                       | Mail                                |                      |  |  |
| 7. fle o flomos           | 1500 Wordst IR                     |                            | Self                                       | Marl                                |                      |  |  |
| 8. Robert Ray             | 462 Dogwood Meadows Ln. Austin, Ar | robentray 07@gmail.com     | 50/4                                       | Email                               |                      |  |  |
| 9. Mike Anders            | 7212 Galle Dr LR AR 72205          | mike anders 1016 gmail con |  | email                               | No                   |  |  |
| 12. Jale Peker            | 1010 Rak URAR 72202                | Dale Pekuregnal. com       | Self                                       | eme                                 |                      |  |  |
| 11. James Borr            | 320 Executive Could Ste 304 72202  | BARRETCHENG, COM           | self                                       | email                               |                      |  |  |
| 12 feet Janson            | 1609 BARBER LR 72202               |                            | SecF                                       |                                     |                      |  |  |
| 13. KIMSANDES             | 10329 J-30 /K 12209                | Kun Sounders antd, an gov  | Self                                       | Work                                |                      |  |  |
| 14. DONNA FOSS            | 4 New bridge LR                    | donnafa uca redu           |  | email + mail                        |                      |  |  |
| 15. I lex Mongen          | 12065 Paul Sely Dr Hloch           | morared mora an a galance  | Self                                       | Websilt                             |                      |  |  |
| 10. DOB IN GACS           | 1356 w. Hay 8, Farance, Ap. 71742  | bon wee- am marker in      | an Bapac                                   | Emme                                |                      |  |  |
| 17. Losey Cosing          | 50 MWess makein                    | Coshan e geradan           | y metraplan                                | thell                               |                      |  |  |
| 18. Derwe Wallace         | 4112 LARY LANE                     | Swallace extension con     | n Afre                                     |                                     |                      |  |  |
| 19. Coreen Frasier        | 10009 Raymond Dr.                  | FurseCL@sbcgloba           | Inet Self                                  | email & fager                       | no                   |  |  |
| 20. Bill War Dren         | 200 £ 38 CM                        | Will Wentenstring.         | a HAM                                      | ¥                                   |                      |  |  |
| 21. Carl topiuse mayur    | the 7118175+ JR ax 12364           |                            | )  |                                     |                      |  |  |
| 22. Jet Hathaway          | 42 BOX 3730 Nr Du 15503            | jet to huthaways rop. com  | ^  |                                     | 1.0                  |  |  |
| 23. Dan Malden            | 1809 Bragg                         | don. Molden@att.net        | self                                       | email                               | 70                   |  |  |
| 24 R. J. & REGINA HAMPTON | +714 BROADWAYLR ARTRICK            | reginasteware yahoon       | ON SEIF                                    | MAIL                                | \Ø                   |  |  |
| 25. Will Callins          | 119 N. Monroe                      | cotto willocypress proper  | dra  |                                     |                      |  |  |
|                           |                                    | ties,<br>com               | ***  |                                     |                      |  |  |



Location: Horace Mann Arts and Science Magnet Middle School (Cafeteria)

Job Name: I-530 – Hwy. 67 (I-30)(I-40)

Job No: CA0602 Date: April 16, 2015

| Please Print         |                                    |                             |  |                                     |                   |  |  |
|----------------------|------------------------------------|-----------------------------|--|-------------------------------------|-------------------|--|--|
| Name                 | Address                            | E-Mail                      | Representing:<br>Organization or<br>"Self"   | How did you hear about the meeting? | Elected Official? |  |  |
| 1. Jesse Blouin      | Orlando FL                         | jesse blowin Deh 2M. com    | CARM   |                                     |                   |  |  |
| 2. Mark Callahan     | Ollando, FL                        | Mort callahan Och 24.com    |  |                                     |                   |  |  |
| 3. Jon Hetzel        | 4701 Northshor Drive, NCR AR 72115 | SDHetzel. Genruse. con      | Germ   |                                     |                   |  |  |
| 4. John L. Maible    | 1232 Eureka Garden Rd. NLR 72117   | Sohnmarble oswbell net      | GLPC   |                                     |                   |  |  |
| 5. Bobby Ruberty     | 100 ROCK St. LA                    | bobbyro Cols-ois            | Public Library   |                                     |                   |  |  |
| 6. ARthur Lee Brooks | 22/6BR99 L RARKS2S                 |                             |  |                                     |                   |  |  |
| 7. George V Jernige  | 809 & Washington Av. NLR           | (+                          |  |                                     |                   |  |  |
| 8. PATRICK, ANDERS   | 14011 LONGTREE DR. LR 72           | 212                         | SELF   | E-MAIL                              |                   |  |  |
| 9. REBECCA PEKAR     | 1010 ROCK ST. LR 72202             |                             | SELF   | MELTING COMMISSION                  |                   |  |  |
| 10. Ray Rollits      | 6409 Sedney Rd. 7217               |                             | Seft   | E. Mail                             |                   |  |  |
| 11. EDPLE MA-TIM     | 1434 Pila Ave NRK, AK 72114        |                             | 0  |                                     |                   |  |  |
| 12. TONY E. EVans    |                                    |                             | AHTD   |                                     |                   |  |  |
| 13. Johnston Mormon  |                                    |                             | AHTO   |                                     |                   |  |  |
| 14. Kevin Toblesky   | 2210 S. Fex Trail Benton AR 72019  |                             | Jacobs   | Mail                                |                   |  |  |
| 15. Done CHAMBERS    |                                    | XCA@ CONCAST, NOT           | SELF   | EMARC                               |                   |  |  |
| 16. Vessie Spiney    | 823 Fast 22nd St LR AR 72206       |                             |  | Letter                              |                   |  |  |
| 17. SHANNON MELOKO   | 5910 WPlano Pkny, Plano TX 750     | 3 smccordants.co            | HNTB   | Staff                               |                   |  |  |
| 18. WARRE MANONE     | 723 W MARGUAM 12, AR               | WMALONE LITTLE ROCK OLG     | IR   | shi ce                              |                   |  |  |
| 19. Nat Baninati     |                                    | ubachalti@littlexackorg     | CLR  | e-wail                              |                   |  |  |
| 20. GEORCE CAMPBELL  | 700 E 9TH ST. LRAR 72202           | J                           | SELF   | SENTME NOTICE                       |                   |  |  |
| 21. Pichard Enine)   | 24404 Knale LW IRAR 72             | 10 emmeloggmail.            | on set   | News paper                          |                   |  |  |
| 22. Bethy Mcherson   | 7001 EVERGEREEN DR                 | bsmcpherson@garverusa.      |  |                                     |                   |  |  |
| 23. Davita O'Seal    | 500 E. 24h St. 72200               |                             |  |                                     |                   |  |  |
| 24 Mildred W Loveles | 1812 Sping LR 72706                | YW loudes @gmail con        |  |                                     |                   |  |  |
| 25. Aron Grimm       | PO Box 34155 LR AR 72203           | aaron Dourhouse shelter. og | The state of the s |                                     |                   |  |  |



**Location:** Horace Mann Arts and Science Magnet Middle School (Cafeteria) **Job Name:** I-530 – Hwy. 67 (I-30)(I-40)

**Job No:** CA0602 **Date:** April 16, 2015

|                      |                                     |  |  |                                     | 1 1 1 1 1 1 1 1 1 1 1 1 1 1 1 1 1 1 1 |
|----------------------|-------------------------------------|--|--|-------------------------------------|---------------------------------------|
| Name                 | Address                             | E-Mail   | Representing:<br>Organization or<br>"Self" | How did you hear about the meeting? | Elected<br>Official?                  |
| 1. Kryon Mussell     | 9128 Boymeadous Rd, worder It, FF   | Bryon, Missell Ochsmic   | m CHaM HII                                 | Advertisiment                       |                                       |
| 2. Meyart Mandragon  | 1-30                                |  | AHTD                                       | -                                   |                                       |
| 3. Kuby Johnson      | 1-30                                |  | HHTD                                       |                                     |                                       |
| 4. JEFF PIERCE       |                                     |  | GARVER                                     |                                     |                                       |
| 5. WAYNE BLACK       |                                     | tublack@ganerusa.com   |  |                                     |                                       |
| 6. Donna Roche       | 2311 Biscaynear                     | drocke @codorcolan.com   | ORColen                                    |                                     |                                       |
| 7. NicciTime         | *                                   | ndtiner Ogarver Usa.com  | Garver                                     |                                     |                                       |
| 8. Jawen Wilcox      |                                     | r W. Loyagarver USG. Com   | Garrer                                     |                                     |                                       |
| 9. Symmey Khain      | Garrer                              | Sakhair, @ garverusarum  |  |                                     |                                       |
| 10 Jou Munu          | HNTZ                                |  | HNTB                                       |                                     |                                       |
| 11. Don Nichols      | AHTO                                |  | AHTD                                       |                                     |                                       |
| 12. Tacker Polietser | 7510 Kelly NLR                      |  | Self                                       | letter                              |                                       |
| 13. Kandy Bourtson   | 1/                                  |  | Self                                       | //                                  |                                       |
| 14. Egenest Clearter | 1812 Bragg LR AR 72206              |  | Leff                                       | letter                              |                                       |
| 15. by toothote      | 701 W. MARKHAM                      | honuxuelle littleverkiora  | CIR  | EMAN                                |                                       |
| 16. Brian Minyavel   | 723 WMalehon                        | Emnyan eliterocko  | y CUR                                      | encul                               |                                       |
| 17 NOEL DMAN         |                                     | noman Carkansason line, com  |  | TE F.MAIL                           |                                       |
| 18. Warren Lamb      | 5417 Merion Station, Apex, NC 27539 |  |  |                                     |                                       |
|                      | 425 WOODSMILL RD CHESTERFIRLD, MD   |  |  |                                     |                                       |
| 20-tatucta Buck      | 323 contr St, suite 1500, LP, AR    | patriciab@cu kuscishuitaje   | ory AHPP                                   | e mail                              |                                       |
| 21. SAUTRA COTO      | 911 NOAK St LittleRock ye 72205     | The state of the s | 1 2 3                                      | Works                               |                                       |
| 22. Shari D. Rush    | 2315 Vance St. L.R. AR 72206        | Sharig 2315@ yahoo. Com  | Se/f                                       | live in the Neish                   |                                       |
| 23. Key Boothe       | 760 E. 9th SQ. #3K, I.R. AR 72202   | 1  | Seld'                                      | mailed notice                       |                                       |
| 24 MARY TURNER       | 1808 VANCE ST LP AR 7270 6          | turner mary jackin yatte   | o. com Sch                                 | e mail                              |                                       |
| 25. HLRRY LOUCKS     | 1812 5 FRING ST UR AR72706          | I hollowker agmoil com   | Sef.                                       | word of mouth                       |                                       |



Location: Horace Mann Arts and Science Magnet Middle School (Cafeteria)

Job Name: I-530 – Hwy. 67 (I-30)(I-40)

**Job No:** CA0602 **Date:** April 16, 2015

| Flease Fillit        |                             |                             |  |                                     |                      |  |
|----------------------|-----------------------------|-----------------------------|--|-------------------------------------|----------------------|--|
| Name                 | Address                     | E-Mail                      | Representing:<br>Organization or<br>"Self" | How did you hear about the meeting? | Elected<br>Official? |  |
| 1 Jennier Hemm       | 1219 S.Spring 84.           | jennehh-aventects com       | Suj-                                       | ennif                               |                      |  |
| 2. Jessie Jones      |                             | jones 2032@ Smarl.com       |  | email                               |                      |  |
| 3. Randa / Looney    |                             |                             | FHWA                                       |                                     |                      |  |
| 4. Ancela mentioner  |                             |                             | Set  |                                     |                      |  |
| 5. Leedun Watson     | 5809 S. Country Club 72207  | matson socrestate ne        | t seel                                     | C-mail                              |                      |  |
| 6. Rus Watson        | 501 McLean 72202            |                             | self                                       | e-mail                              |                      |  |
| 7. CAROL PERRY       | 817 East 17th 72206         |                             | V  |                                     |                      |  |
| 8. William MFadden   | 205 Glendile St 71901       | jeeper360@yahoo.com         | 3014                                       | website                             |                      |  |
| 9. Jil Judy          | 400 W. 18th 72206           | illand merk brown (a)       | 17   | DNA                                 |                      |  |
| 10. Mark Brown       | 400 W 18th 72206            | 11 Yanoo Com                | (1   | DNA                                 |                      |  |
| 11. Stelring Dayor   | 1969 Park Lone 72266        |                             |  |                                     |                      |  |
| 12. YUVONNE BOWERS   | 2405 Vance St 72206         |                             |  |                                     |                      |  |
| 13. GEDRGE WELLS     | 2121 S. GAINES 72206        | ah wellz Baristotle, net    |  |                                     |                      |  |
| 14. BEN HOCT         | BAOI WEST ESTA ST. LZ 72209 | BEN. HOLT DIMANHATTANRES, W | n Manhattand Road                          | - BRIDGE EMAIL                      |                      |  |
| 15. Perelick         | Lee 1107 St PING            |                             | COCAC                                      | MACL                                | OBANA                |  |
| 16. Mason Ellis      | 820 North st #7             | Masanellia gmail. com       | BACK                                       | Ernort                              |                      |  |
| 17. Div. ERMA Hendry | Ward                        |                             |  |                                     | E                    |  |
| 18. MARK HEADLES     |                             |                             | AHO  |                                     |                      |  |
| 19.                  |                             |                             |  |                                     |                      |  |
| 20.                  |                             |                             |  |                                     |                      |  |
| 21.,                 |                             |                             |  |                                     |                      |  |
| 22.                  |                             |                             |  |                                     |                      |  |
| 23.                  |                             |                             |  |                                     |                      |  |
| 24                   |                             |                             |  |                                     |                      |  |
| 25.                  |                             |                             |  |                                     |                      |  |



# **PUBLIC MEETING REGISTER**

Location: Horace Mann Arts and Science Magnet Middle School (Cafeteria)

Job Name: I-530 – Hwy. 67 (I-30)(I-40)

**Job No:** CA0602 **Date:** April 16, 2015

# **Please Print**

| Name                | Address                           | E-Mail                        | Representing:<br>Organization or<br>"Self" | How did you hear about the meeting? | Elected<br>Official? |
|---------------------|-----------------------------------|-------------------------------|--|-------------------------------------|----------------------|
| 1. Matthew Lyon     | 8215 Evergreen Dr. LRAR 72227     | Mattlyon1973@ yahoo.com       | Self                                       | AHTD Website                        |                      |
| 2. Chris Silver     | 100 Commercial Park C+ MaurelleAK |                               | self                                       | AHTD webside                        |                      |
| 3. Andron Warren    |                                   | 0                             | AHTD-Planning                              |                                     |                      |
| 4. Chris East       | 315 ROCK St                       | clasto cromwell com           | Sel=                                       | SAG                                 |                      |
| 5. MICHELLE PHOMAS  | 1809 VANCE ST LR, X 72204         |                               | Sout                                       |                                     |                      |
| 6. DARRY THOMAS     | 3100 MAIN ST NER, AM 72716        | asuelle agnail.com            | Secr                                       |                                     |                      |
| 7. ROW PATEL        |                                   |                               | SELF                                       |                                     |                      |
| 8. Tennifar Halchal | 910 WPlano Play cuite 200 780913  | That steade hull 10m          | J HMB                                      |                                     |                      |
| 9. Mat              | 1017 Cuntarland St.               | V                             | self                                       |                                     |                      |
| 10. March           | 10816 Excerte Chr. Dr             | muk, aiher @ jarubs.in        | Jowas                                      | wysite                              |                      |
| 11. DAVID PENIN     | 1, .,                             | DATIPONNESMORS 60             | 4 JAGBS                                    |                                     |                      |
| 12. Chris Crisnell  | tt li                             | Chris. Crisnell @ jacobs. com | Jacobs                                     | Mail                                |                      |
| 13. MALAGNICALVILS  | 1904 Brang 5, L.D                 | v                             | Soff                                       | Friend                              |                      |
| 14. Y               |                                   |                               |  |                                     |                      |
| 15.                 |                                   |                               |  |                                     |                      |
| 16.                 |                                   |                               |  |                                     |                      |
| 17.                 |                                   |                               |  |                                     |                      |
| 18.                 |                                   |                               |  |                                     |                      |
| 19.                 |                                   |                               |  |                                     |                      |
| 20.                 |                                   |                               |  |                                     |                      |
| 21.                 |                                   |                               |  |                                     |                      |
| 22.                 |                                   |                               |  |                                     |                      |
| 23.                 |                                   |                               |  |                                     |                      |
| 24                  |                                   |                               |  |                                     |                      |
| 25.                 |                                   |                               |  |                                     |                      |



# PUBLIC MEETING REGISTER

**Location:** Horace Mann Arts and Science Magnet Middle School (Cafeteria) **Job Name:** I-530 – Hwy. 67 (I-30)(I-40)

Job No: CA0602 Date: April 16, 2015

# **Please Print**

| Name                     | Address                                | E-Mail                         | Representing:<br>Organization or<br>"Self" | How did you hear about the meeting? | Elected<br>Official? |
|--------------------------|--|--------------------------------|--|-------------------------------------|----------------------|
| 1. Courtney Gentry       | 1509 Welch Street LR AR 72002          | Courtney, r. gentry Egmail com | Self                                       | neighborhood mtg                    | No                   |
| 2 LAMY & Christa Tramero | ,                                      | LARPIT 550 Subel, Not          | Sol R                                      | Em4,1                               | 10                   |
| 3. Mike Caulson          | 1438 Pike Ave NUR 72114                | mike.cecoulsonail, com         | ( `  | ( \                                 | Na                   |
| 4. Dan Willams           | 205 Miramar Blud LR                    |                                | Self                                       |                                     | NO                   |
| 5. Jacob Wessen          | 132 Moseley Ln. Conway 70072           | jake. Wesson Egnail.com        | se L                                       | internet                            | NO                   |
| 6. PATRICY STAIR         | 411 W. COM CO NICH 72111               |                                | SECF                                       |                                     | NU                   |
| 7. JACK LARRISON         | 4701 Westhester DR LR 72223            | JRLARRISON CONCAST             | 554  | Madrig                              | Lean                 |
| 8 FO SERGEANT            | 1850 South ARCHLA 72204                | S BCGLUBAL NET                 | SELF                                       | Elvar                               | NO                   |
| 9. Karley Walls          | 2121 5 Soines CROG                     |                                | Self                                       | Downtown NA                         | NO                   |
| 10. Charles Wise         | 6209 IST LIL 72201                     |                                | Self U                                     | Work                                | No                   |
| 11. Jeff Mays            | 2800 Veterans Memorial Blue Metaine LA | jmays a walshgroup, com        | Archer Western                             | Work                                | No                   |
| 12.                      |  |                                |  |                                     |                      |
| 13.                      |  |                                |  |                                     |                      |
| 14.                      |  |                                |  |                                     |                      |
| 15,                      |  |                                |  |                                     |                      |
| 16.                      |  |                                |  |                                     |                      |
| 17.                      |  |                                |  |                                     |                      |
| 18.                      |  |                                |  |                                     |                      |
| 19.                      |  |                                |  |                                     |                      |
| 20.                      |  |                                |  |                                     |                      |
| 21.                      |  |                                |  |                                     |                      |
| 22.                      |  |                                |  |                                     |                      |
| 23.                      |  |                                |  |                                     |                      |
| 24                       |  |                                |  |                                     |                      |
| 25.                      |  |                                |  |                                     |                      |



# **PUBLIC MEETING REGISTER**

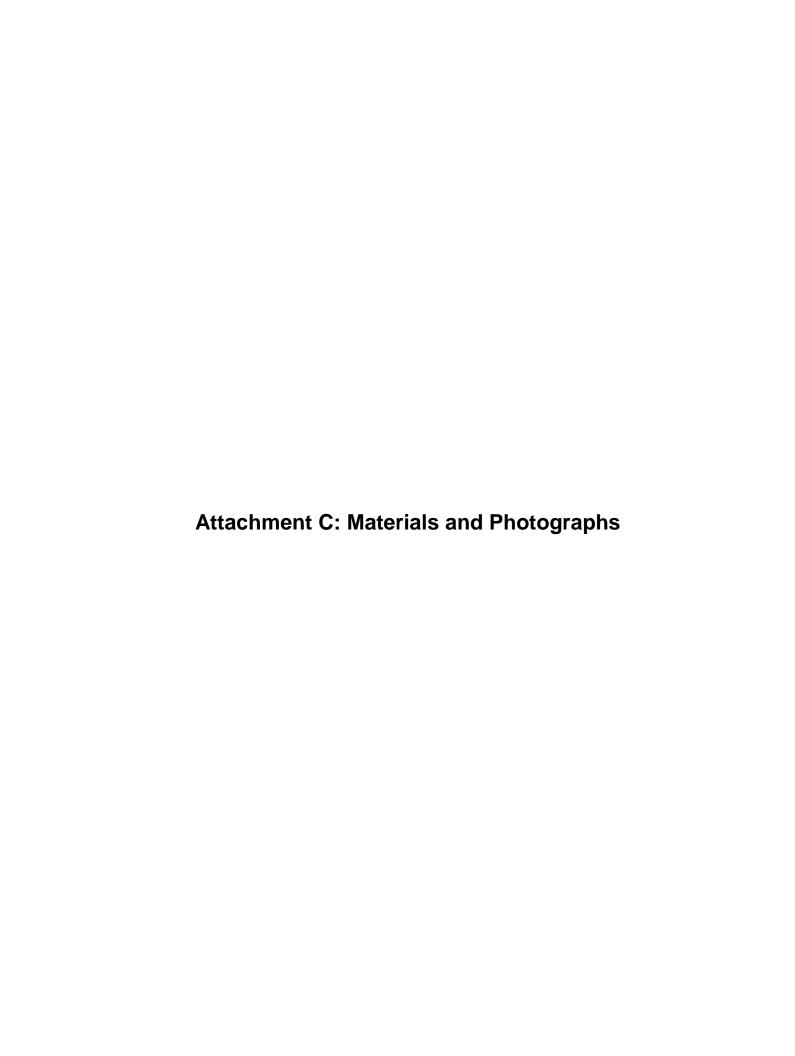
Location: Horace Mann Arts and Science Magnet Middle School (Cafeteria)

Job Name: I-530 – Hwy. 67 (I-30)(I-40)

**Job No:** CA0602 **Date:** April 16, 2015

# **Please Print**

| Name                               | Address  | E-Mail                         | Representing:<br>Organization or<br>"Self" | How did you hear about the meeting? | Elected<br>Official? |
|------------------------------------|--|--------------------------------|--|-------------------------------------|----------------------|
| 1. Belenda Burney                  | 1406 N. Pine STNLR   | BRW6258@QOI.com.               | NZR  |                                     |                      |
| 2 KETH TOUS                        | 1712 N PARM STUR   |                                | AECOM                                      |                                     |                      |
| 3. Grea Kempt                      | 2717 Reachtre 5 27608  |                                | HOR  |                                     |                      |
| 4. Mike Brugge                     | 2717 Peachtre 5 27608<br>6750 Lenox Centert Memphis TN 38115 | Michael. brugge@parsons, co    | m Parsons                                  | AHTD website                        |                      |
| 5. STEVEN BEAM                     | 18001 Harmon Ro. FAYETTORIE AR 72704                         | scheamp burnsmed.com           | Brens & McDowner                           | CAP                                 |                      |
| 6. John Fleming<br>7. Junes Coffey | A  | john Homing Dahtel er gov      | AHTD                                       | CAP                                 |                      |
| 7. Junes Coffer                    | 1701 Centerview D. #117 LR 72211                             | james coffer ebriggs Field son | res.com Briggs                             | CAP                                 |                      |
| 8. Brent Jather                    |  | brent dally add, gov           |  | CAP                                 |                      |
| 9.                                 |  |                                |  |                                     |                      |
| 10.                                |  |                                |  |                                     |                      |
| 11.                                |  |                                |  |                                     |                      |
| 12.                                |  |                                |  |                                     |                      |
| 13.                                |  |                                |  |                                     |                      |
| 14.                                |  |                                |  |                                     |                      |
| 15.                                |  |                                |  |                                     |                      |
| 16.                                |  |                                |  |                                     |                      |
| 17.                                |  |                                |  |                                     |                      |
| 18.                                |  |                                |  |                                     |                      |
| 19.                                |  |                                |  |                                     |                      |
| 20.                                |  |                                |  |                                     |                      |
| 21.                                |  |                                |  |                                     |                      |
| 22.                                |  |                                |  |                                     |                      |
| 23.                                |  |                                |  |                                     |                      |
| 24                                 |  |                                |  |                                     |                      |
| 25.                                |  |                                |  |                                     |                      |



# **Public Meeting #4 Handouts**

Program Guide
Fact Sheet
CAP Brochure
Comment Form



# Interstate 30 Planning & Environmental Linkages Study I-530 - Highway 67

# **Public Meeting #4**

Thursday, April 16, 2015, 4 p.m. - 7 p.m.

Horace Mann Arts & Science Middle School (Cafeteria)

1000 East Roosevelt Road, Little Rock, AR

#### Welcome!

- Sign In
- Review handouts
- Visit each station
- Ask questions
- Provide comments

Written comments must be postmarked by Friday, May 1, 2015.

Mail: Connecting Arkansas Program
RE: I-30 PEL Study
4701 Northshore Drive
North Little Rock, AR 72118

**Email:** info@connectingarkansasprogram.com

Thank you for attending today's public meeting.

The Arkansas State Highway and Transportation Department (AHTD) welcomes you.

Today's public meeting is about the I-30 Planning and Environmental Linkages (PEL) Study.

The purpose of the study is to identify transportation needs and potential improvements for the study area.

**The purpose of the meeting** is to provide an opportunity for you to gather information and provide comments on the study, including but not limited to:

- Level 3 Screening
- PEL Recommendation(s)

No formal presentation will be given.

Station 1 - Sign-in Table

Station 2 - Study Area, Constraints Maps, and Timeline

Station 3 - Level 1 Screening

Station 4 - Level 2 Screening

Station 5 - Level 3 Screening

Station 6 - PEL Recommendation(s)

Station 7 - Roll Plots

Station 8 - I-30 PEL Documents

Station 9 - Comments and How to Get Involved

All of the materials presented tonight will be available for review at www.connectingarkansasprogram.com.





# **PURPOSE & NEED**



| Needs (Problems)                                 | Purpose (Solutions)   |
|--|---|
| Traffic Congestion                               | To improve mobility on I-30 and I-40 by providing comprehensive solutions that improve travel speed and travel time to downtown North Little Rock and Little Rock and accommodate the expected increase in traffic demand. I-30 provides essential access to other major statewide transportation corridors, serves local and regional travelers and connects residential, commercial and employment centers. |
| Roadway Safety                                   | To improve travel safety within and across the I-30 corridor by eliminating and / or improving inadequate design features.  |
| Structural and Functional Roadway Deficiencies   | To improve I-30 roadway conditions and functional ratings.  |
| Navigational Safety                              | To improve navigational safety on the Arkansas River Bridge by eliminating and / or improving inadequate design features.   |
| Structural and Functional<br>Bridge Deficiencies | To improve I-30 Arkansas River Bridge conditions and functional ratings.  |

Purpose & Need listed in no particular order. Purpose & Need developed in coordination with Project Partners (Cities of Little Rock and North Little Rock, Pulaski County, and Metroplan), the Technical Work Group, and the public.

CAO602 Interstate 530 – Highway 67



# **STUDY GOALS**



| Improve opportunity for east-west connectivity                                 | Enhance mobility  |
|--|---|
| Improve local vehicle access to downtown Little Rock and North Little Rock     | Connect bicycle/pedestrian friendly facilities  |
| Accommodate existing transit and future transit                                | Minimize roadway disruptions during construction  |
| Minimize river navigation disruptions during/after construction                | Follow through on commitment to voters to improve I-30 as part of the Connecting Arkansas Program                   |
| Optimize opportunities for economic development                                | Avoid and/or minimize impacts to the human and natural environment, including historic and archaeological resources |
| Sustain public and agency input and support for the I-30 corridor improvements | Improve system reliability  |
| Maximize I-30 cost efficiency  | Improve safety  |

Study Goals listed in no particular order. Study Goals developed in coordination with Project Partners (Cities of Little Rock and North Little Rock, Pulaski County, and Metroplan), the Technical Work Group, and the public.



### What is the Interstate 30 Planning and **Environmental Linkages Study?**

The Arkansas State Highway and Transportation Department (AHTD) is dedicated to working with our community to provide safe and reliable transportation solutions for Arkansas. As part of this mission, we are beginning the community discussion and visioning process for transportation improvements along I-30 in central Arkansas. The study area includes I-30 from I-40 in the north to I-530 in the south, including the Arkansas River Bridge, as well as I-40 from JFK Boulevard east to U.S. 67.

The Planning and Environmental Linkages (PEL) process will be followed for the I-30 study and will identify and document the transportation needs and potential improvements for the study area.

#### What is the PEL process?

The PEL process was established by the Federal Highway Administration (FHWA) to provide a more efficient process of evaluating a full range of transportation concepts and identifying the preferred improvements. This process allows early, planninglevel decisions to be carried forward to accelerate future National Environmental Policy Act (NEPA) activities.

## What are the benefits of the PEL process?

In addition to informing and expediting the NEPA process, the PEL process will provide an opportunity for early coordination with the public as well as local, state, and federal agencies in a transparent and collaborative environment. By working together, alternatives and avoidance measures can be developed at a local level.

## How long will the PEL process take?

The I-30 PEL study began in April 2014 and is anticipated to conclude in the summer of 2015. A report will be prepared to document the PEL process and recommended solutions.

### Why is the PEL process needed for the **I-30 improvements?**

A feasibility study prepared jointly by AHTD and Metroplan in 2003 identified the need for transportation improvements for crossings of the Arkansas River. Some of the challenges identified for I-30 include:

- Increasing traffic congestion and travel times
- Inadequate roadway capacity
- Roadway safety and operational concerns
- Structural and functional roadway and bridge deficiencies

The PEL study will recommend a proposed solution or series of solutions to these challenges, as well as potential funding options.

### How can the public get involved?

We understand that any proposed solution to the region's transportation needs must address issues and concerns from many stakeholders. Our process includes continuous outreach to engage the community throughout the study. AHTD will host future public meetings at locations that will be convenient to attendees from the study area. The public meetings will be held to provide project information and gather input from all those interested in the I-30 PEL Study.

### To learn more or to request a presentation contact:

Connecting Arkansas Program RE: I-30 PEL Study 4701 Northshore Drive North Little Rock, AR 72118

Email: info@ConnectingArkansasProgram.com

Phone: 501-255-1519

Web: www.ConnectingArkansasProgram.com





# Visit ConnectingArkansasProgram.com for the latest Information

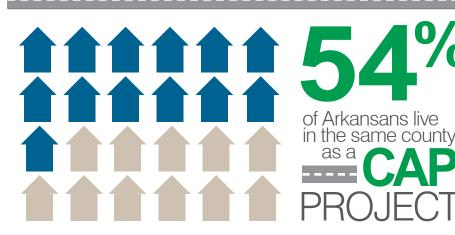






or email at Info@ConnectingArkansasProgram.com

Combined, the CAP's 35 projects stretch 180 miles, which is longer than the Buffalo National River.





With passage of Issue No. 1, the Arkansas state sales tax temporarily increases a half-cent, to 6.5 cents, for 10 years. The design and construction of highways and interstate widening projects will be funded with the estimated \$1.8 billion (comprised of cash and bond proceeds) anticipated to accrue from the tax support.



# City and County TURNBACK REVENUE

**30**% of the money will be split between

The State of Arkansas began collecting the half-cent sales tax on July 1, 2013.



As revenue is collected, 70% of the money will go toward improvements to the state highway system.

, and back down whe

ssue Number 1 on the November 2012 ballot. That equals

15% for COUNTIES

local governments:

15% for LOCAL COMMUNITIES

The 180 miles of highways included in the CAP program will support an estimated

40,000 jobs

over the next 10 years.

Investing in ARKANSAS

The number of times you co

Pinnacle Summit TRAIL 3/4 mile to the top

# Connecting Arkansas Arkansas embarks on its largest highway construction program



The Connecting Arkansas Program (CAP) is one of the largest highway construction programs ever undertaken by the Arkansas State Highway and Transportation Department (AHTD). Through a voter-approved constitutional amendment, the people of Arkansas passed a 10-year, half-cent sales tax to improve highway and infrastructure projects throughout the state. Thirty-five projects in 19 corridors will improve Arkansas' transportation system by widening selected two-lane roadways to four-lane highways and adding new lanes to identified interstate highways.

# Program Benefits

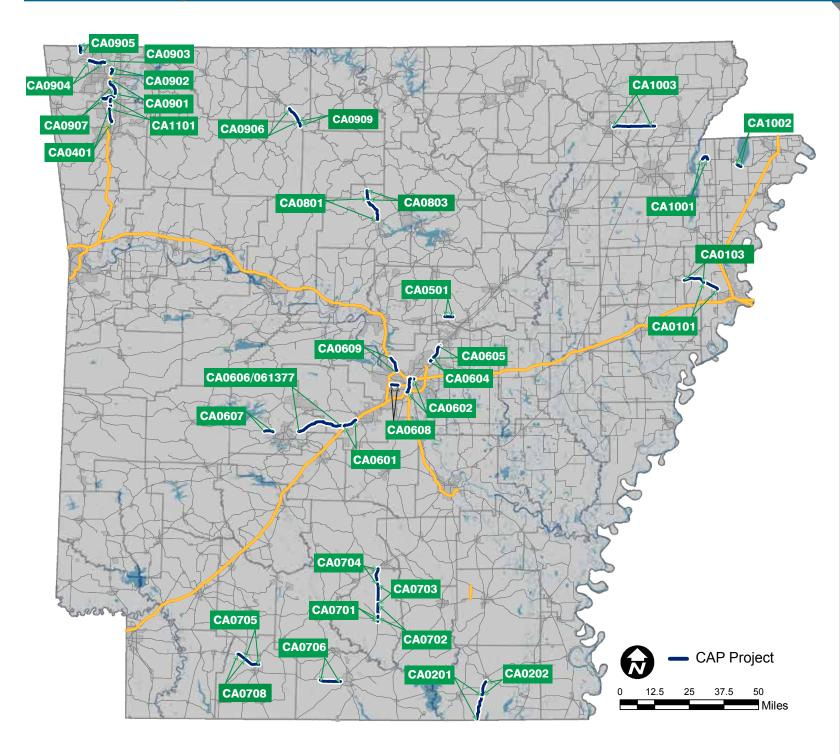
- Improves transportation connections to all corners of Arkansas
- Increases capacity by widening highways to four lanes
- Improves traveler safety
- Eases congestion

Supports job growth and improves Arkansas' economy

Accelerates highway improvement projects



# **CAP Project Locations**



The improvements to Arkansas' four-lane highways will increase capacity and improve connectivity.

| Job    | Job Name                              | Route             | County            | Improvements                             |
|--------|---------------------------------------|-------------------|-------------------|--|
| CA0101 | County Road 375 – Highway 147         | Highway 64        | Crittenden        | Widening                                 |
| CA0103 | Cross County Line - County Road 375   | Highway 64        | Crittenden        | Widening                                 |
| CA0201 | Louisiana State Line – Highway 82     | Highway 425       | Ashley            | Widening                                 |
| CA0202 | Highway 425 – Hamburg                 | Highway 82        | Ashley            | Widening                                 |
| CA0401 | Highway 71B – Highway 412             | Interstate 49     | Washington        | Widening                                 |
| CA0501 | Turner Road – County Road 5           | Highway 64        | White             | Widening                                 |
| CA0601 | Highway 70 – Sevier Street            | Interstate 30     | Saline            | Widening                                 |
| CA0602 | Interstate 530 – Highway 67           | Interstates 30/40 | Pulaski           | Widening and Reconstruction              |
| CA0604 | Main Street – Vandenberg Boulevard    | Highway 67        | Pulaski           | Widening                                 |
| CA0605 | Vandenberg Boulevard – Highway 5      | Highway 67        | Pulaski/Lonoke    | Widening                                 |
| CA0606 | Hot Springs – Highway 128             | Highway 70        | Garland           | Widening                                 |
| 061377 | Highway 128 – Interstate 30           | Highway 70        | Garland/Saline    | Widening                                 |
| CA0607 | Highway 227 – Ouachita River          | Highway 270       | Garland           | Widening                                 |
| CA0608 | Baptist Hospital – University Avenue  | Interstate 630    | Pulaski           | Widening                                 |
| CA0609 | Hwy 365 – I-430 & I-430 Intchng. Mod. | Interstate 40     | Pulaski           | Widening and Interchange<br>Improvements |
| CA0701 | Highway 167 Improvements              | Highway 167       | Calhoun           | Widening                                 |
| CA0702 | Hampton – Highway 274                 | Highway 167       | Calhoun           | Widening                                 |
| CA0703 | Highway 274 – North                   | Highway 167       | Calhoun           | Widening                                 |
| CA0704 | Highway 79 – South                    | Highway 167       | Calhoun           | Widening                                 |
| CA0705 | County Road 27 – Highway 79           | Highway 82        | Columbia          | Widening                                 |
| CA0706 | Airport Drive - Highway 82B           | Highway 82        | Union             | Widening                                 |
| CA0708 | Highway 98 - County Road 27           | Highway 82        | Columbia          | Widening                                 |
| CA0801 | Highway 110 – Clinton                 | Highway 65        | Van Buren         | Widening                                 |
| CA0803 | Dennard - Highway 110                 | Highway 65        | Van Buren         | Widening                                 |
| CA0901 | Highway 264 – New Hope Road           | Interstate 49     | Benton            | Widening                                 |
| CA0902 | Highway 62/102 – Highway 72           | Interstate 49     | Benton            | Widening and Interchange<br>Improvements |
| CA0903 | Highway 71 Interchange                | Highway 549       | Benton            | Bella Vista Bypass                       |
| CA0904 | Highway 71B – Highway 72 South        | Highway 549       | Benton            | Bella Vista Bypass                       |
| CA0905 | County Road 34 – Missouri State Line  | Highway 549       | Benton            | Bella Vista Bypass                       |
| CA0906 | Maxie Camp Road – Highway 206         | Highway 65        | Boone             | Widening                                 |
| CA0907 | Highway 112 – Interstate 49           | Highway 412       | Benton            | Springdale Northern Bypass               |
| CA0909 | Highway 206 - Highway 123             | Highway 65        | Boone/Newton      | Widening                                 |
| CA1001 | Monette Bypass                        | Highway 18        | Craighead         | Base and Surface                         |
| CA1002 | Manila – East                         | Highway 18        | Mississippi       | Widening                                 |
| CA1003 | Highway 67 – Highway 141              | Highway 412       | Lawrence/Greene   | Widening                                 |
| CA1101 | Highway 412 – Wagon Wheel Road        | Interstate 49     | Washington/Benton | Widening                                 |

# ARKANSAS STATE HIGHWAY AND TRANSPORTATION DEPARTMENT (AHTD)



# **CITIZEN COMMENT FORM**

#### **AHTD JOB NUMBER CA0602**

I-30 PLANNING AND ENVIRONMENTAL LINKAGES (PEL) STUDY
I-530 – HWY. 67 (I-30 & I-40)
PULASKI COUNTY

#### **PUBLIC MEETING #4**

HORACE MANN ARTS AND SCIENCE MAGNET MIDDLE SCHOOL (CAFETERIA)
1000 EAST ROOSEVELT ROAD, LITTLE ROCK, AR
4:00 – 7:00 p.m.
Thursday, April 16, 2015

Make your comments on this form and leave it with AHTD Connecting Arkansas Program personnel at the meeting or mail it within 15 days to: AHTD Connecting Arkansas Program, RE: I-30 PEL Study, 4701 Northshore Drive, North Little Rock, AR 72118. Email: Info@ConnectingArkansasProgram.com.

| (Please Print) |           |  |
|----------------|-----------|--|
| Name :         |           |  |
| Address:       | Phone: () |  |
| E-mail:        |           |  |
| Comments:      |           |  |
|                |           |  |
|                |           |  |
|                |           |  |
|                |           |  |
|                |           |  |

| <br> |
|------|
|      |
|      |
|      |
| <br> |
|      |
|      |
| _    |
|      |
|      |
|      |
|      |
|      |
|      |
|      |
| _    |
|      |
|      |
|      |
|      |
|      |
|      |
|      |
|      |
|      |
|      |
|      |
|      |
|      |
|      |
|      |
|      |
|      |

## **Public Meeting #4 Exhibits**

**Notice of Nondiscrimination** 

I-30 PEL Study Area Map

Constraints Maps (North, Central, and South) and Legend

**PEL Study Timeline** 

**Alternative Screening Process (Overview)** 

**Universe of Alternatives** 

**Alternatives Screening Process (Level 1)** 

**Scenarios for Further Evaluation (Moving on to Level 2)** 

**Level 2 Screening Methodology** 

Level 2a Screening

Level 2a Alternatives Screened Out

**Basic Scenarios Recommended for Level 2b** 

Collector/Distributor

Level 2b Screening

**Scenarios for Further Evaluation (Moving on to Level 3)** 

**Level 3 Screening Methodology** 

**Level 3 Screening Process** 

**Level 3 Screening Matrix** 

Vissim Modeling

**Speed Profiles** 

Screening Measures and Results for Mobility, Safety, Cost and Environmental

**Top Reasonable Alternative** 

I-30 PEL Recommendation (10-Lane with Downtown C/D)

**PEL Recommendation Overview** 

I-30 NEPA Timeline

Roll Plot for PEL Recommendation - 10-Lane with Downtown C/D

How to Get Involved



# **NOTICE OF NONDISCRIMINATION**

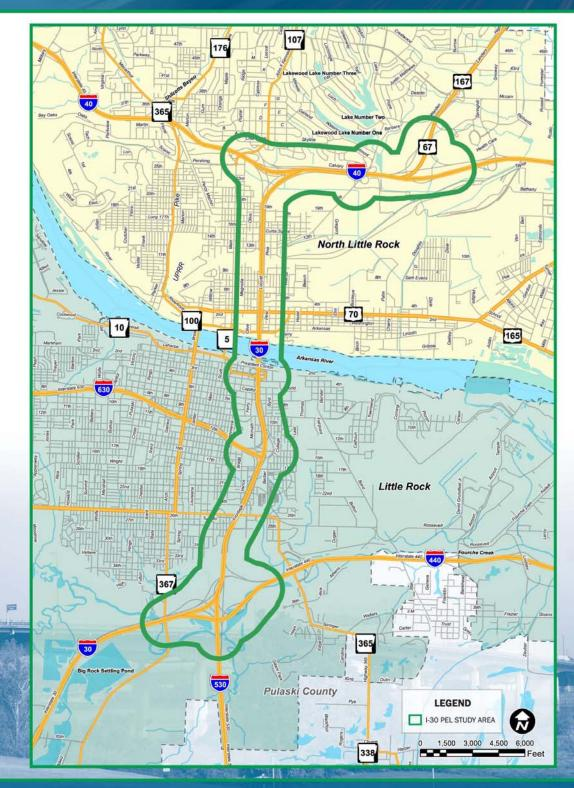
The Arkansas State Highway and Transportation Department (Department) complies with all civil rights provisions of federal statutes and related authorities that prohibit discrimination in programs and activities receiving federal financial assistance. Therefore, the Department does not discriminate on the basis of race, sex, color, age, national origin, religion or disability, in the admission, access to and treatment in the Department's programs and activities, as well as the Department's hiring or employment practices. Complaints of alleged discrimination and inquiries regarding the Department's nondiscrimination policies may be directed to Joanna P. McFadden, Section Head - EEO/DBE (ADA/504/Title VI Coordinator), P.O. Box 2261, Little Rock, AR 72203, (501) 569-2298, (Voice/TTY 711), or the following email address:

# Joanna.Mcfadden@arkansashighways.com

\*This notice is available from the ADA/504/Title VI Coordinator in large print, on audiotape, and in Braille.

# I-30 PEL STUDY AREA

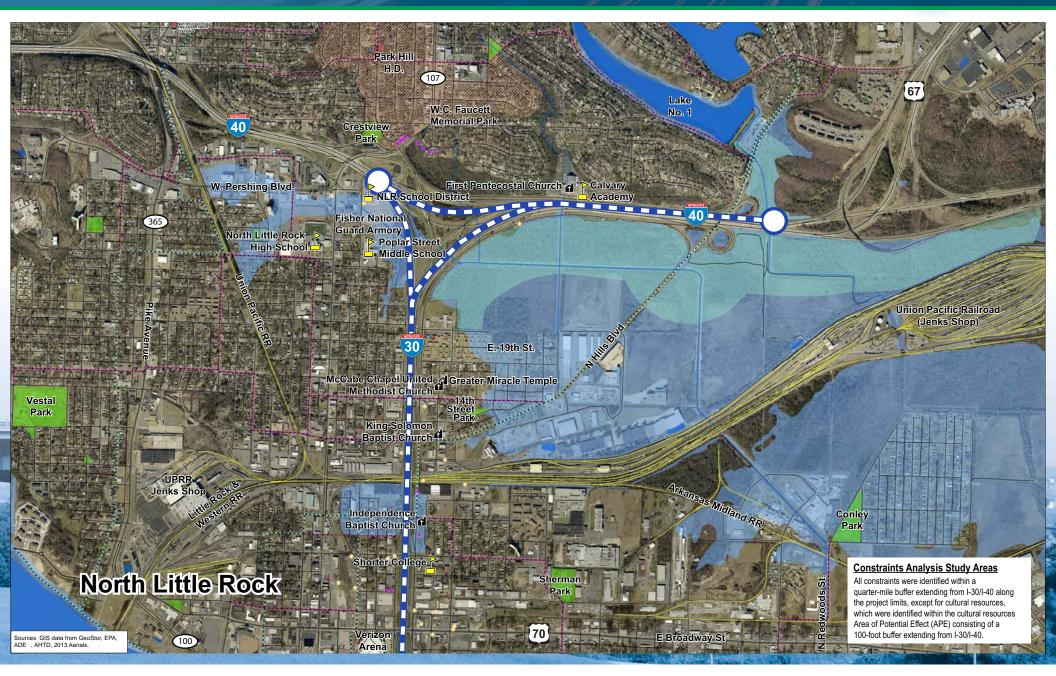






CA0602 Interstate 530 – Highway 67 Constraints Map North

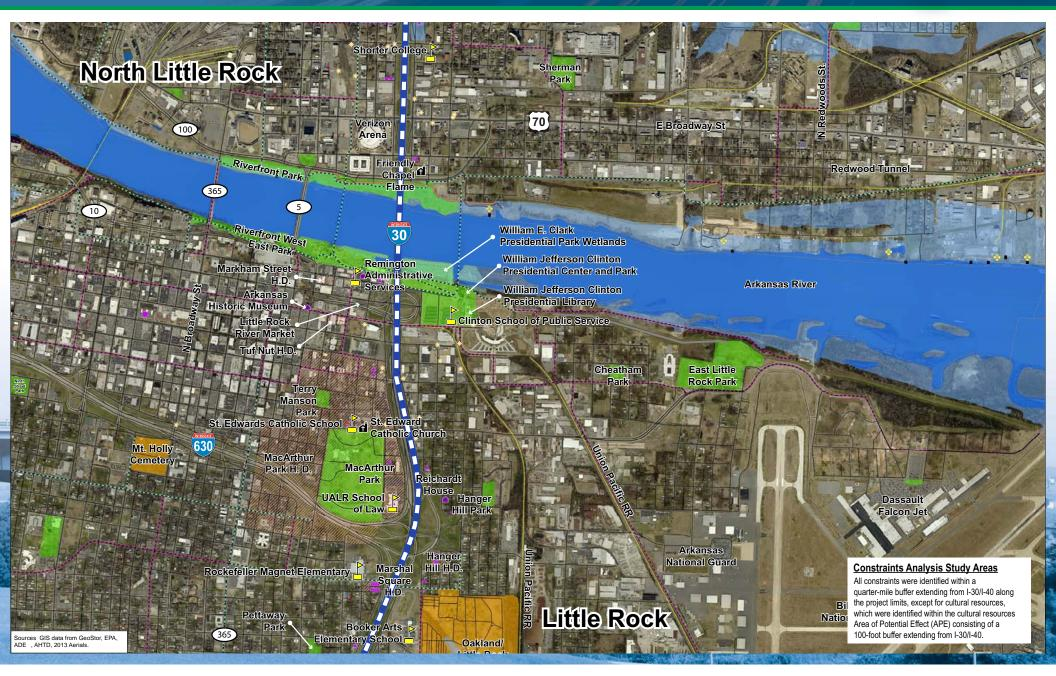




# CA0602

Interstate 530 – Highway 67 Constraints Map Central

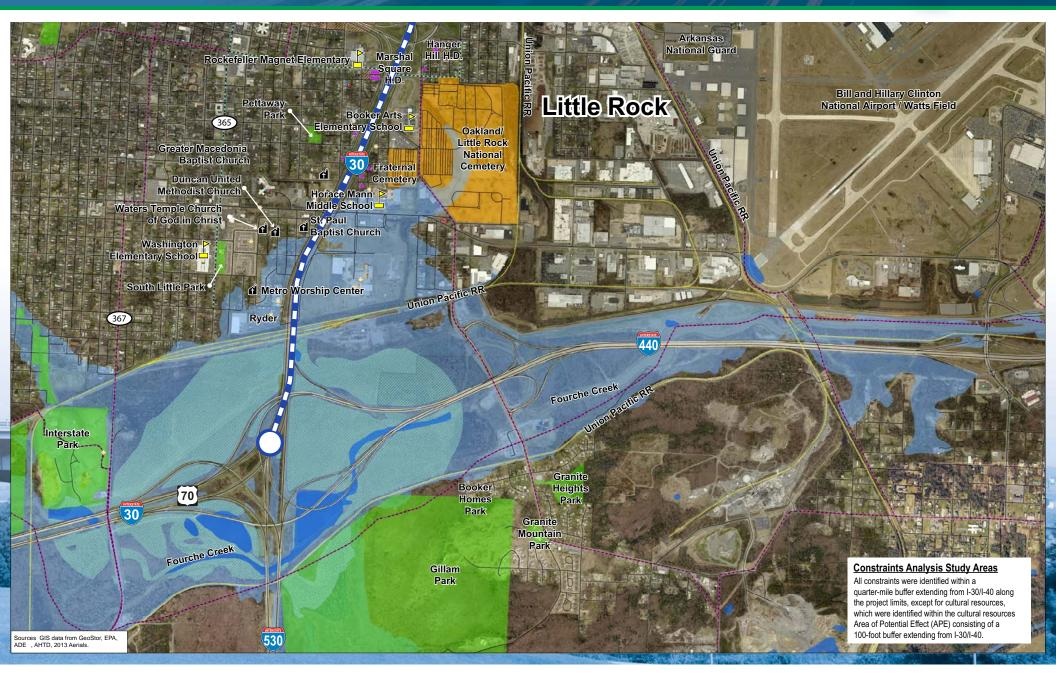




# CA0602

Interstate 530 – Highway 67 Constraints Map South



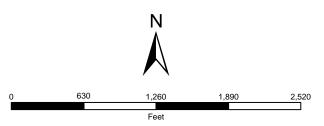


# I-30 PLANNING AND ENVIRONMENTAL **LINKAGES STUDY CA0602**

# **CONSTRAINTS MAP OVERALL VIEW**

**INTERSTATE 530 - HIGHWAY 67** Pulaski County, Arkansas







# **LEGEND**



Project Limits

- Bike Trail (Existing)

Bike Trail (Proposed)

Levee or Dike

Intermodal Facility

Hospital

Port

Hazardous Material Site

Park

Place of Worship NRHP Listed

Structure

Historic Marker

NRHP Eligible

Fire

Police

School

Cemetery



Wetland



Water Feature



Flood Hazard Area



Sea Wall



Historic District (H.D.)



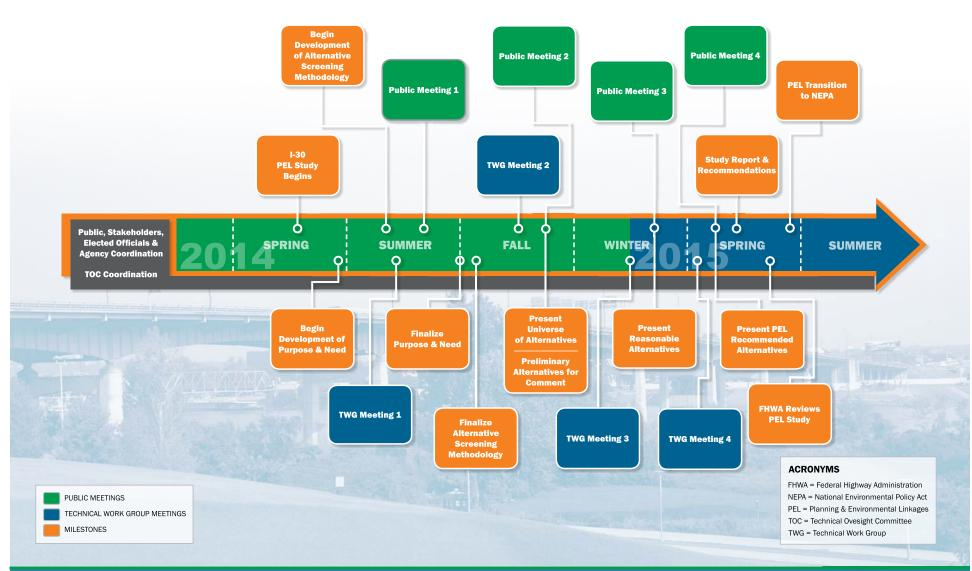
Fiber Optics Building



Mitigation Area

# PEL STUDY TIMELINE

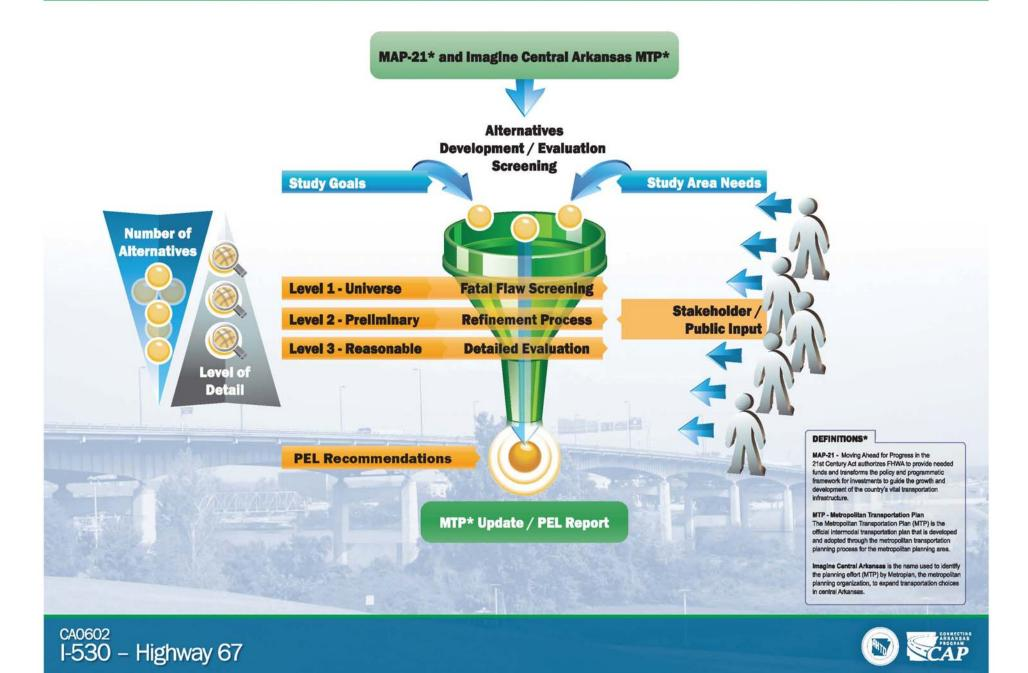






# ALTERNATIVE SCREENING PROCESS





# UNIVERSE OF ALTERNATIVES





# Highway Build

Main Lane Widening

Main Lane Pavement Rehabilitation

**Elevated Lanes** 

Collector / Distributor (C/D) Roads

**Dedicated Truck Lanes/Ramps** 

**Auxiliary Lanes** 

Frontage Road Improvements

Intersection Improvements

Interchange Improvements

Ramp Consolidation / Elimination

Roadway Shoulder Improvements

Horizontal / Vertical Curve Improvements

**Bottleneck Removal** 

**Bypass Route** 



## Congestion Management

Information Systems / Advanced Traveler Information

High Occupancy Vehicle (HOV)

Managed Lanes

Reversible Lanes

Ramp Metering

Hard Shoulder Running

**Travel Demand Management** 

Transportation System Management (TSM)

Wayfinding / Signage

Arterial Improvements

Land Use Policy



No Action



## I-30 Bridge

I-30 Arkansas River Bridge Rehabilitation

I-30 Arkansas River Bridge Replacement

I-30 Arkansas River Bridge Elevated Lanes



## Other Modes

Arterial Bus Transit

I-30 Express Bus Transit

Bus on Shoulder

**Bus Lanes** 

Arterial Bus Rapid Transit

Light Rail (Streetcar)

Heavy Rail

High Speed Rail

Bicycle / Pedestrian

Commuter Rail



# Non-Recurring Congestion Management

Crash Investigation Sites

Roadside / Motorist Assist Enhancements

Improvements to Detour Routes

Variable Speed Limits (Speed Harmonization)

Queue Warning





# ALTERNATIVE SCREENING PROCESS



### **Types of Alternatives**







I-30 Arkansas River Bridge



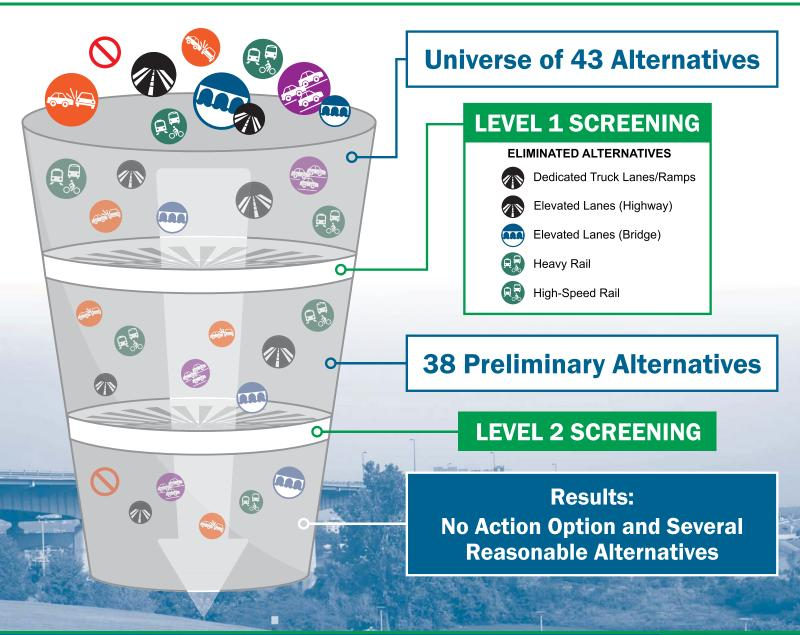
Other Modes



Congestion Management



Non-Recurring Congestion Management



# SCENARIOS FOR FURTHER EVALUATION





# Highway Build

Main Lane Widening

Main Lane Pavement Rehabilitation

Collector / Distributor (C/D) Roads

**Auxiliary Lanes** 

Frontage Road Improvements

Intersection Improvements

Interchange Improvements

Ramp Consolidation / Elimination

Roadway Shoulder Improvements

Horizontal / Vertical Curve Improvements

**Bottleneck Removal** 

Bypass Route



## Congestion Management

Information Systems / Advanced Traveler Information

Managed Lanes

Reversible Lanes

Ramp Metering

Hard Shoulder Running

Travel Demand Management (TDM)

Transportation System Management (TSM)

Wayfinding / Signage

**Arterial Improvements** 

Land Use Policy



No Action



I-30 Bridge

I-30 Arkansas River Bridge Rehabilitation I-30 Arkansas River Bridge Replacement



# Other Modes

**Arterial Bus Transit** 

I-30 Express Bus Transit

Bus on Shoulder

**Bus Lanes** 

Arterial Bus Rapid Transit

Light Rail

Bicycle / Pedestrian

Commuter Rail



# Non-Recurring Congestion Management

Crash Investigation Sites

Roadside / Motorist Assist Enhancements

Improvements to Detour Routes

Variable Speed Limits (Speed Harmonization)

Queue Warning





# LEVEL 2 SCREENING METHODOLOGY



# **Level 2 Screening Process**

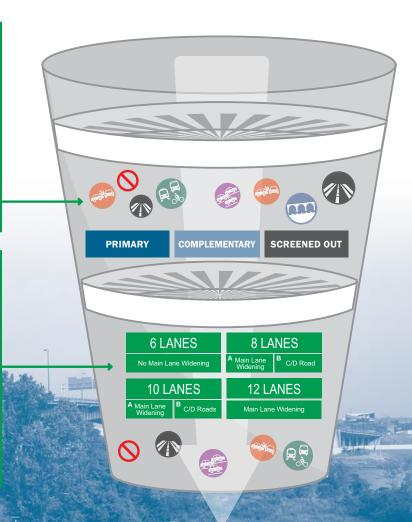
- Qualitative screening (with some quantitative analysis) of the
   38 Preliminary Alternatives (from Level 1) based on the study goals
- Two-step process that produced the Reasonable Alternatives to be tested in Level 3

## **LEVEL 2A SCREENING**

- Test 38 Preliminary Alternatives against project goals and measures (qualitative)
- Group into 3 categories
  - 1. Primary
  - 2. Complementary
  - 3. Screened Out

# **LEVEL 2B SCREENING**

- Group remaining Preliminary Alternatives as Basic Scenarios
- Test Basic Scenarios against project goals and measures (qualitative with some quantitative)
- Identify Reasonable Alternatives for further refinement and analysis in Level 3





# **LEVEL 2a SCREENING**



# 38 Preliminary Alternatives





# **Screened Against Study Goals**

#### 38 evaluation measures in four groups:

- Mobility (14)
- Environmental (13)
- Safety (7)
- Cost (4)

Rated on how well each alternative was able to achieve study goals

#### Level 2 Qualitative Rating System

|   | Rating | Rating Meaning               |    |
|---|--------|------------------------------|----|
|   | ++     | Substantial positive effects | 2  |
|   |        | Some positive effects        | 1  |
| - |        |                              |    |
|   |        | Some negative effects        | -1 |
|   |        | Substanital negative effects | -2 |

**Scores Tallied** 



## **Grouped into Categories**



#### No Action

**PRIMARY ALTERNATIVES -**

have the potential to substantially address the study goals as stand-alone alternatives

#### **Highway Build**

- · Main Lane Widening
- · Collector/Distributor Roads
- Interchange Improvements

#### I-30 Bridge

• I-30 Arkansas River Bridge Replacement



# **COMPLEMENTARY ALTERNATIVES -** address the study

#### **Highway Build**

- Rehabilitation
- Auxilary Lanes
- · Frontage Road Improvements
- · Intersection Improvements
- Roadway Shoulder Improvements
- · Horizontal/Vertical Curve

- · Ramp Consolidation/Elimination
- · Bottleneck Removal

### Main Lane Pavement

- Advanced Traveler Information
- · Wayfinding/Signage
- Improvements

- Congestion Management Information Systems/
- Ramp Metering
- Travel Demand Management
- Transportation System Management
- · Arterial Improvements

#### Other Modes

- · Arterial Bus Transit
- I-30 Express Bus Transit Bus on Shoulder

#### Non-Recurring Congestion

- Management Crash Investigation Sites Roadside/Motorist Assist
- Enhancements
- Improvements to Detour Routes · Variable Speed Limits
- Queue Warning
- · Arterial Bus Lanes
- Arterial Bus Rapid Transit • Bicycle/Pedestrian

## **SCREENED OUT -**

did not adequately address the study goals

- Bypass Route
- I-30 Arkansas River Bridge Rehabilitation
- Commuter Rail
- Light Rail
- Managed Lanes
- Reversible Lanes
- Hard Shoulder Running
- Land Use Policy



# LEVEL 2a ALTERNATIVES SCREENED OUT



# Highway Build Bypass Route (-5)

- Introduces significant new environmental and community impacts (new corridor, new river crossing)
- Removes relatively small amount of traffic, approximately 3.5% traffic from I-30 corridor peak demand
- Cost with no identified funding source.
   The estimated cost for a Chester Street bridge is \$80-100 million, including expenses associated with right of way, roadway, intersections, and the bridge.

# I-30 Bridge

# I-30 Arkansas River Bridge Rehabilitation (-4)

- · Little "rehab" left in rehabilitation
  - Piers and two main girder lines useable in rehabilitation, but piers need significant rehabilitation
  - All other elements must/should be replaced (approach spans and supports, roadway deck)
- · Functional and structural deficiencies remain
  - Shoulder widths
  - Seismic resistance and fracture critical status
  - Reduced service life (< 75 years)
- · Navigation impediments (piers) remain
  - Economic impact
  - Safety impact
- · Agency concerns about navigation span/safety
  - U.S. Army Corps of Engineers
  - U.S. Coast Guard
  - Arkansas Waterways Commission

# Other Modes

## Commuter Rail (-3)

- · Not in CATA short or long-term plan
- · Removes small percentage of I-30 demand
- · Lack of dedicated funding source

## Light Rail (-4)

- · Not in CATA short-term plan
- Removes a small percentage of I-30 demand.
   Metroplan projected the fixed guideway ridership to be
   6,500 daily riders in 2040. The projected I-30 daily traffic forecast in 2040 is 165,000 vehicles.
- · Lack of dedicated funding source

# Congestion Management

## Managed Lanes (-4)

- · No regional system
- · Additional weaving conflicts/traffic operations and safety
- · Ongoing operational costs
- Potential Low Income issues (with tolling/pricing)

## Reversible Lanes (-4)

- · High initial costs
- · Additional weaving conflicts/traffic operations and safety
- · Ongoing operational costs

# Hard Shoulder Running (-1)

- · Safety issues
- · Potential conflict with "Bus on Shoulder" operations

## Land Use Policy (-4)

- · No benefit to the corridor within the study period
- Did not address current mobility and safety needs as well as other alternatives



# BASIC SCENARIOS RECOMMENDED FOR LEVEL 2b



Scenario 1

6 Lanes

**No Additional Lanes (With Complementary Alternatives)** 

No Main Lane Widening

**Scenario 2** 

8 Lanes Main Lane Widening (With Complementary Alternatives)

3 Main Lanes + 1 Main Lane Widening (each direction)

Collector/Distributor (C/D) Roads (With Complementary Alternatives)

3 Main Lanes + 1 C/D Lane Widening (each direction)

Scenario 3

10
Lanes

Main Lane Widening (With Complementary Alternatives)

3 Main Lanes + 2 Main Lane Widening (each direction)

Collector/Distributor (C/D) Roads (With Complementary Alternatives)

3 Main Lanes + 2 C/D Lane Widening (each direction)

**Scenario 4** 

**12**Lanes

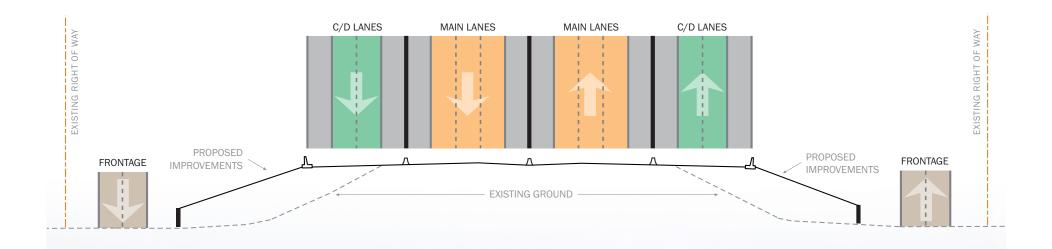
**Main Lane Widening (With Complementary Alternatives)** 

3 Main Lanes + 3 Main Lane Widening (each direction)

All Complementary Alternatives were evaluated as a group within each scenario. For the Primary Alternatives, each scenario includes interchange improvements and I-30 Arkansas River Bridge Replacement; however Main Lane Widening and C/D Roads were evaluated as either/or scenarios for 8 and 10 lanes due to their substantial differences in ROW requirements and ability to affect mobility.

# COLLECTOR/DISTRIBUTOR









# What is a Collector/Distributor?

- C/D lanes are separated from main lanes by a barrier
- C/D lanes parallel and connect the main lanes of a highway with interchange ramps
- C/D lanes operate at lower speeds than main lane speeds and higher speeds than frontage road speeds

# LEVEL 2b SCREENING



# **30 Reasonable Alternatives**



# **Grouped Into Basic Scenarios with Complementary Alternatives**











# **Screened Against Study Goals**

Rated on how well each scenario was able to achieve study goals

**Scores Tallied** 



Averaged within each of four evaluation measure groups

#### Level 2 Qualitative Rating System

| Rating | Meaning                      | Score |
|--------|------------------------------|-------|
| ++     | Substantial positive effects | 2     |
| +      | Some positive effects        | 1     |
|        |                              |       |
| -      | Some negative effects        | -1    |
|        | Substanital negative effects | -2    |

- Mobility (25%)
- Environmental (25%)
- Safety (25%)
- Cost (25%)

# **Grouped into Categories**

#### **Positive Score**

Scenario 7
Lanes

Collector/Distributor (C/D) Roads

3 Main Lanes + 1 C/D Lane Widening (each direction)

10 Lanes Main Lane Widening

3 Main Lanes + 2 Main Lane Widening (each direction)

Collector/Distributor (C/D) Roads

3 Main Lanes + 2 C/D Lane Widening (each direction)

## **Negative Score**



No Action

Scenario 1
Lanes

No Additional Lanes
No Main Lane Widening

8 Lanes

Main Lane Widening

3 Main Lanes + 1 Main Lane Widening (each direction)

**12** 

**Main Lane Widening** 

3 Main Lanes + 3 Main Lane Widening (each direction)





# FU

# SCENARIOS FOR FURTHER EVALUATION





VATIVES
Scenario 2

8 Lanes B

Collector/Distributor (C/D) Roads (With Complementary Alternatives)

3 Main Lanes + 1 C/D Lane Widening (each direction)

Interchange Improvements

☐ I-30 Arkansas River Bridge Replacement

Scenario 3

10
Lanes

Main Lane Widening (With Complementary Alternatives)

3 Main Lanes + 2 Main Lane Widening (each direction)

Interchange Improvements

• I-30 Arkansas River Bridge Replacement

**③** Collector/Distributor (C/D) Roads (With Complementary Alternatives)

3 Main Lanes + 2 C/D Lane Widening (each direction)

Interchange Improvements

• I-30 Arkansas River Bridge Replacement

All Complementary Alternatives were evaluated as a group within each scenario. For the Primary Alternatives, each scenario includes interchange improvements and I-30 Arkansas River Bridge Replacement; however Main Lane Widening and C/D Roads were evaluated as either/or scenarios for 8 and 10 lanes due to their substantial differences in ROW requirements and ability to affect mobility.

# ) M P L E M E N T A R Y A L T E R N A T I V E S

#### Highway Build



Main Lane Pavement Rehabilitation

**Auxiliary Lanes** 

Frontage Road Improvements

Intersection Improvements

Ramp Consolidation / Elimination

Roadway Shoulder Improvements

Horizontal / Vertical Curve Improvements

Bottleneck Removal

#### Other Modes



Arterial Bus Transit

I-30 Express Bus Transit

Bus on Shoulder

Arterial Bus Lanes

Arterial Bus Rapid Transit

Bicycle / Pedestrian

### Congestion Management



Information Systems / Advanced Traveler Information

Ramp Metering

Travel Demand Management (TDM)

Transportation System Management (TSM)

Wayfinding / Signage

Arterial Improvements

# Non-Recurring Congestion Management



Crash Investigation Sites

Roadside / Motorist Assist Enhancements

Improvements to Detour Routes

Variable Speed Limits (Speed Harmonization)

Queue Warning





# LEVEL 3 SCREENING METHODOLOGY



# **Level 3 Screening Process**

A quantitative screening of mobility, safety, cost, and environmental measures, with some qualitative analysis.

# **LEVEL 3 SCREENING**

Test three Reasonable Alternatives and No Action against project goals and objectives

## **NEPA**

Further refinement during the NEPA process

PEL Recommendation(s)

8-LANE

10-LANE

10-LANE

NEPA



# LEVEL 3 SCREENING PROCESS



## **Scenario**

# **Complimentary Alternatives**

## **Reasonable Alternatives**

8 Lanes C/D

10 Lanes C/D

10 Lanes **GP** 



- · Main Lane Pavement Rehabilitation
- · Auxilary Lanes
- Frontage Road Improvements Intersection Improvements
- Ramp Consolidation/Elimination
- Roadway Shoulder Improvements Horizontal/Vertical Curve
- Bottleneck Removal

## Congestion Management

- Information Systems/ Advanced Traveler Information
- · Ramp Metering
- Travel Demand Management · Transportation System Management
- Wayfinding/Signage
- · Arterial Improvements

#### Other Modes

- Arterial Rus Transit
- I-30 Express Bus Transit Bus on Shoulder
- Non-Recurring Congestion Management
   Crash Investigation Sites
- · Roadside/Motorist Assist Enhancements
- Improvements to Detour Routes
- · Variable Speed Limits
- Queue Warning
- Arterial Bus Lanes

· Bicycle/Pedestrian

Arterial Bus Rapid Transit







# **Quantitative Screening**



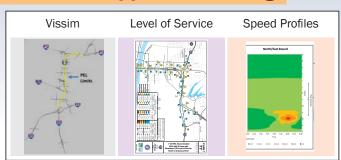





**Screened against** study goals and measures

Mobility Cost Safety Environmental

# **Quantitative Data Methods to Support Screening**



**Quantitative Data and Some Qualitative Analysis Compiled and Analyzed** 



PEL Recommendation(s)



# LEVEL 3 SCREENING MATRIX



### **No Action and Reasonable Alternatives**

| -                                 |                     | Color Co  | des for Measures   |                              |   |   |   |   | 10Lane C/D Reasons  |
|-----------------------------------|---------------------|---|--|------------------------------|---|---|---|---|---|
|                                   |                     |   | Safety   |                              | 8-Lane C/D Reaso  |   | 10-Lane GP Reaso  |   | Alternative 3 GP Lanes + 2 C/D Lanes  |
|                                   |                     |   | Cost<br>Environmental  | No Action                    |   | Widening ( each direction)  |   | Videning (each direction)   | Widening (each direct   |
|                                   |                     |   | Maximum Width (Sq. Ft. of Pavement)<br>Bridge Location   | 102(2.55M)                   | 190 (3<br>West  | 3.74M)<br>East  | 166(4<br>West   | .15M)<br>East   | 214(4.54M)  |
| Goals                             |                     |   | Measures   | 9. 67/120                    |   | 5/120   |   | /60   | 0/0   |
| Enhance N                         |                     |   | Mobility in PEL Study Area  Mobility in PEL Study Area   | 9. 67/120                    | 5. 31   |   |   | /45   | 0/0   |
| Enhance N                         | Mobility            |   | Mobility in PEL Study Area  Total travel time  | 16/18                        | 15/:  | 22. 4   | 6   | /6  | 6/6   |
|                                   |                     | Avera   |  | 22/20                        | 24.   |   |   | /58   | 59/59   |
| Access to Dov                     | wntown              |   | age peak hour travel speed through corridor<br>ry of key intersections within PEL Study Area   | 20/19<br>24/39               | 13.<br>23.  | /10   |   | /3<br>/8  | 5/3<br>8/8  |
| East-West Conn                    | nectivity           | Trave<br>Lor  | el time to key destinations in PEL Study Area<br>cations allowing for local street connectivity<br>esigns that allow for open spaces across I-30   |                              | +   | +   |   |   | +   |
| Connect Bicycle/Pec               | destrian            |   | esigns that allow for open spaces across I-30<br>ated bike / ped accommodations across I-30  |                              | <u> </u>  |   |   |   |   |
| Friendly F                        |                     | Grade separa  | (East-West Connectivity)   | •                            | *   | *   | *   | *   | ,   |
| Accommodate<br>Transit and Future | e Transit           |   | Transit ridership in the PEL Study Area  | -                            | **  | **  | *   | *   | •   |
| Minimize Re<br>Disr               | loadway<br>ruptions | Severity of 1-3   | O lane closures, detours during construction   | **                           | -   | -   | -   | -   | -   |
| Minimize River Disr               |                     | S   | ieverity of river closures during construction<br>n of navigational impediments (Bridge Piers)   | **                           | -   | **  | **  | **  |   |
| Opportunity for Ec                |                     | Access to existing / potent   | ial business sites within the PEL Study Area   |                              | -   | -   | *   | *   |   |
| System Re                         | o voters            |   | tial business sites within the PEL Study Area<br>Mobility on I-30 Main Lanes (qualitative)<br>Potential accident reductions  |                              |   | 75  |   | 59  | 229   |
| system Re                         | ability             | I-30 PEL conflict points in w   | Emergency Vehicle Travel Time<br>eaving / merge / diverge areas - Main Lanes   | 7<br>31                      | 1 2   | 11  |   | 16  | 4<br>19   |
|                                   |                     | I-30 PEL conflict points in we<br>I-30 PEL conflict points in w   | eaving / merge / diverge areas - Main Lanes<br>weaving / merge / diverge areas - C/D Lanes<br>Total Conflict Points (Main Lanes and C/D)   | 31                           | 2   | 6<br>16   |   | 6   | 7 26  |
| h                                 | Improve<br>Safety   | Number of ra  | amps on I-30 in the study area - Main Lanes<br>iber of ramps on I-30 in the study area - C/D   | 15/15                        | 13.   | /11<br>/3   | 14  | /12   | 12/10<br>3/5  |
|                                   |                     | Ramp aco  | eleration, deceleration and weaving lengths  | 26<br><br>411                | ** 5  | b   | ++  | **  | 7<br>++<br>515  |
|                                   |                     |   | Arterial connection conflict points Construction Cost Total cost of ROW acquisition  | 411<br>0                     | less  | 15<br>ess<br>less   | Be  | 15<br>se<br>Base  | 515<br>more<br>more   |
| Maximize Cost Ef                  | fficiency           |   | Total Cost To AHTD   | Ö                            | l ess<br>TBD  | l ess<br>TBD  | more<br>TBD   | Base<br>TBD   | more<br>TBD   |
|                                   |                     |   | Total investment required by others<br>ROW impacts   | 0.00                         | 7.5   | 8. 7<br>47  | 8. 6<br>48  | 8. 9<br>46  | 9.0   |
| Community I                       | Impacts             |   | Direktemente   | 0                            | 16:<br>5 Real denti al<br>5 Commerci al<br>6 Bill boards  | 17:<br>5 Residential<br>6 Commercial<br>6 Billboards  | 20:<br>5 Residential<br>8 Comercial<br>7 Billboards   | 19:<br>6 Residential<br>7 Compretal<br>7 Billboards   | 19:<br>5 Residential<br>7 Commercial<br>7 Billboards  |
|                                   |                     | Are EJ  | /LEP populations present in the study area?  | yes                          | yes   | yes   | yes   | yes   | yes   |
|                                   |                     | Is there a potenti  | ial for displacements to EJ/LEP populations?<br>Homes for sale under \$50,000  | O<br>N/A                     | 6:<br>5 Residential<br>1 Commercial*  | 6:<br>5 Residential<br>1 Commercial*  | 6:<br>5 Residential<br>1 Commercial*<br>8 homes for sale  | 6:<br>5 Residential<br>1 Commercial*  | 6:<br>5 Residential<br>1 Commercial*<br>8 homes for sa  |
|                                   |                     | a notantial for mitigation to   |  |                              | 8 homes/apts for  |   |   |   |   |
|                                   |                     | offset displacements to EJ/LEP<br>populations - Replacement<br>properties of similar value in   | Apartment rent of \$500 - \$600 per month  | N/A                          | rent  | 8 homes/apts for<br>rent  | 8 homes/apts for<br>rent  | 8 homes/apts for rent   | 8 homes/apts 1  |
|                                   |                     | properties of similar value in same area (count)  | Section 8 housing - all considered decent,<br>safe and sanitary  | N/A                          | 33 Section 8<br>properties  | 33 Section 8<br>properties  | 33 Section 8<br>properties  | 33 Section 8<br>properties  | 33 Section i<br>properties  |
|                                   |                     | If YES to displacements, is the and/or mitigation to displacement/relocations and the second | ere a potential for avoidance, minimization,<br>offset displacements to EJ/LEP populations -<br>tition will follow the Uniform Relocation Act?<br>verse impacts to the community cohesion of   | N/A                          | yes   | yes   | yes   | yes   | yes   |
|                                   |                     | is there a potential for aux  | EJ/LEP populations?  | no                           | no  | no  | no  | no  | no  |
|                                   |                     | If YES, is there a potential for av<br>offset adverse impacts to the  | oidance, minimization, and/or mitigation to<br>community cohesion of EJ/LEP populations?   | N/A                          | N/A   | N/A   | N/A   | N/A   | N/A   |
|                                   | EJ/LEP              |   | se impacts to access for EI/LEP populations?   | no                           | No - ramping would not<br>eliminate access  | No - ramping would<br>eliminate access  |
|                                   |                     | If YES, is there a potential for av<br>offset advers  | oidance, minimization, and/or mitigation to<br>se impacts to access for EJ/LEP populations?  | N/A                          | N/A   | N/A   | N/A   | N/A   | N/A   |
|                                   |                     | åre sensil  | tive noise recentors located in FI/FP areas?   | 0                            | 6 schools, 1 church, 2<br>daycares and 48 residential<br>parcels in low income<br>areas; 1 church, 2 daycares<br>and 96 residential parcels in<br>high minority areas | 6 schools, 1 church, 2<br>daycares and 48 residential<br>parcels in low income<br>areas; 1 church, 2 daycares<br>and 96 residential parcels in<br>high minority areas | 6 schools, 1 church, 2<br>daycares and 48 residential<br>parcels in low income<br>areas; 1 church, 2 daycares<br>and 96 residential parcels in<br>high minority areas | 6 schools, 1 church, 2<br>daycares and 48 residential<br>parcels in low income<br>areas; 1 church, 2 daycares<br>and 96 residential parcels in<br>high minority areas | 6 schools, 1 church<br>daycares and 48 resid<br>parcels in low incor<br>areas; 1 church, 2 day<br>and 96 residential parc<br>high minority area |
|                                   |                     | If YES (and noise impacts are a<br>minimization, and/or mitigat   | tive noise receptors located in EJ/LEP areas?<br>assumed), is there a potential for avoidance,<br>tion to offset adverse impacts resulting from  | no                           | yes   | yes   | yes   | yes   | yes   |
|                                   |                     | Is there a potential  | noise for EJ/LEP populations?<br>for beneficial impacts to mobility for EJ/LEP<br>populations?   | no                           | yes   | yes   | yes   | yes   | yes   |
|                                   |                     | Is there a potential for benefici   |  | no                           | yes   | yes   | yes   | yes   | yes   |
|                                   |                     |   | ial impacts to safety for EJ/LEP populations?<br>ficial impacts to E-W connectivity for EJ/LEP<br>populations?   | no                           | yes   | yes   | yes   | yes   | yes   |
|                                   | mnacts              |   | ed archaeological sites potentially impacted<br>or NRHP-eligible sites potentially impacted<br>ng and proposed ROW determined to have a  | 0                            | 0   | 0   | 0   | 0   | 0   |
| Cultural Resource In              |                     | reumber or areas along existin  | high probability for archeological resources   | 0                            | 36  | 36  | 36  | 36  | 36  |
| Cultural Resource In              |                     |   | Park impacts North Shore Riverwalk Park Julius Breckling Riverfront Park   | 0. 0<br>0. 0                 | 1.4   | 1.6<br>0.5  | 1.5<br>1.0  | 1. 4<br>0. 5  | 1. 7<br>0. 5  |
| Cultural Resource In              |                     | Park impacts (acres)  | Julius Breckling Riverfront Park<br>William J. Clinton Presidential Center and   | 0.0                          | 0. 3  | 0. 5  | 0.3   | 0.4   | 0.4   |
| Cultural Resource In              |                     | raix impaces (acres)  | Park   | 0.0                          | 2. 4  | 2.6   | 2.8   | 2.3   | 2. 6<br>0. 9  |
| Cultural Resource In              |                     | Tark impacts (acres)  | Total Park Impacts   |                              |   | U. 8  | U. 8  | U. 8  | 0.9   |
|                                   | Import              | Surface water crossings /   | Total Park Impacts Impacts - Acres of water features permanent fill Impacts Impacts - Acres of emergent wetlands   | 0.0                          | 0.8   | 0.9   | 0.0   | 0.5   |   |
| Cultural Resource In              | Impacts             |   | Total Park Impacts Impacts - Acres of water features permanent fill impacts Impacts - Acres of emergent wetlands permanent fill impacts  | 0. 0<br>0. 0                 | 0. 3  | 0.3   | 0.3   | 0.3   | 0.3   |
|                                   | Impacts             | Surface water crossings /   | Total Park Impacts Impacts - Acres of water features permanent fill impacts Impacts - Acres of emergent wetlands permanent fill impacts impacts - Acres of forested/shrub wetlands permanent fill impacts impacts - Acres of non-maintained impacts - Acres of non-maintained  | 0. 0<br>0. 0<br>0. 0         | 0.3   | 0.9   | 0.9   | 0.9   | 0.9   |
|                                   | Impacts             | Surface water crossings /<br>wetlands   | Total Park Impacts Impacts - Acres of water features permanent fill impacts Impacts - Acres of emergent wetlands Impacts - Acres of emergent wetlands Impacts - Acres of forested yihrub wetlands permanent fill impacts Impacts - Acres of forested yihrub wetlands permanent fill impacts Impacts - Acres of forested yihrub wetlands permanent fill impacts Impacts - Acres of forested yihrub herbocks - Acres of forested yihrub herbocks - Acres of forested yihrub herbocks - Acres of forested yihrub  | 0. 0<br>0. 0                 | 0. 3  |   |   |   |   |
|                                   | Impacts             | Surface water crossings /   | Inpacts - Acres of water features<br>permanent fill impacts<br>permanent fill impacts<br>permanent fill impacts<br>permanent fill impacts<br>Acres of forested/shrub<br>wetlands permanent fill impacts<br>impacts - Acres of nor-aministance<br>herbaceous habitat impacted<br>impacts - Acres of owoolland<br>(forested/shrub) impacted<br>impacts - Acres of impacts and<br>filmpacts - Acres of impacts and<br>filmpacts - Acres of impacts and<br>impacts - Acres of impacts - Acres | 0. 0<br>0. 0<br>0. 0         | 0. 3<br>0. 9<br>0. 5  | 0.9   | 0.9   | 0.9   | 0.9   |
|                                   |                     | Surface water crossings /<br>wetlands<br>High quality vegatation/habitat  | Total Park Impacts Impacts - Acres of water features permanent fill impacts Impacts - Acres of emergent wetlands Impacts - Acres of emergent wetlands Impacts - Acres of forested yihrub wetlands permanent fill impacts Impacts - Acres of forested yihrub wetlands permanent fill impacts Impacts - Acres of forested yihrub wetlands permanent fill impacts Impacts - Acres of forested yihrub herbocks - Acres of forested yihrub herbocks - Acres of forested yihrub herbocks - Acres of forested yihrub  | 0. 0<br>0. 0<br>0. 0<br>0. 0 | 0.3<br>0.9<br>0.5<br>1.3  | 0. 9<br>0. 5<br>1. 3  | 0. 9<br>0. 5<br>1. 9  | 0. 9<br>0. 4<br>1. 9  | 0. 9<br>0. 4<br>1. 9  |

#### **Measures**

Mobility

Safety

Cost

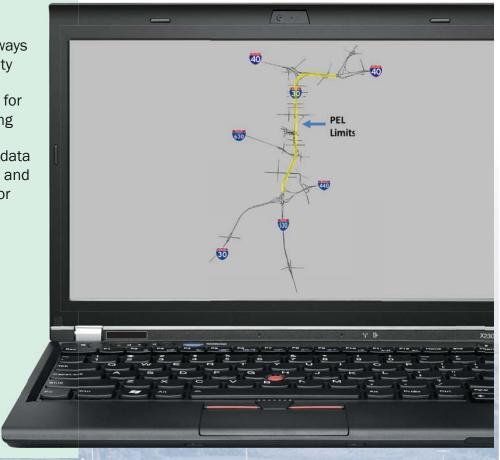
Environmental



# **VISSIM MODELING**



- Vissim modeling is one of the ways to quantitatively analyze mobility
- Vissim is a simulation program for multi-modal traffic-flow modeling
- Vissim utilizes numerous local data sources to replicate Little Rock and North Little Rock driver behavior
- Vissim provides local and system-wide mobility results
  - Level of service (LOS)
  - Congestion duration
  - Travel time / speed
  - · Vehicle queues



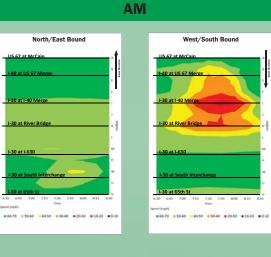


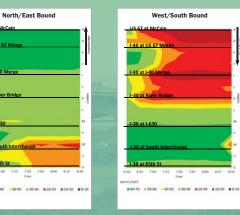
# SPEED PROFILES

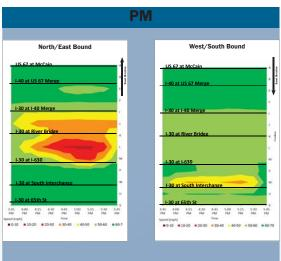


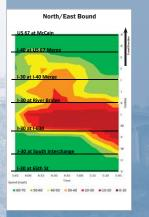
Existing (2014)


No Action (2041)











<sup>CA0602</sup> I-530 - Highway 67



# SPEED PROFILES

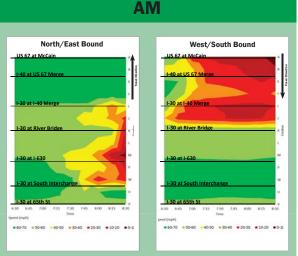


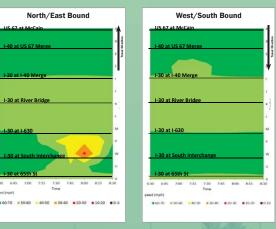
Assumes other improvements outside the PEL Study Area

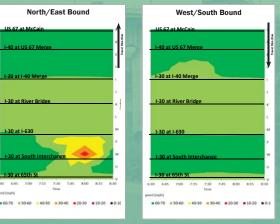
8-LANE C/D (2041)

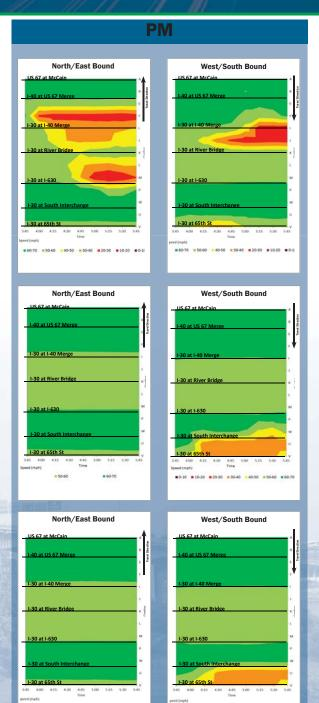
10-LANE GP (2041)

10-LANE C/D (2041)











# SCREENING MEASURES AND RESULTS - MOBILITY



|  |   | No<br>Action                 | 8-Lane C/D<br>Reasonable<br>Alternative                   | 10-Lane GP<br>Reasonable<br>Alternative            | 10-Lane C/D<br>Reasonable<br>Alternative |  |
|--|---|------------------------------|---|--|--|--|
|  |   |                              | 3 main lanes +<br>1 C/D lane widening<br>(each direction) | 1 C/D lane widening 2 main lane widening 2 C/D lar |  |  |
| Goals  | Measures  |                              | West East   | West East  |  |  |
|  | Mobility in PEL Study Area (LOS E or F)<br>(miles / minutes during PM peak)                               | 9.67 miles /<br>120 minutes  | 5.85 miles /<br>120 minutes                               | 0.67 miles /<br>60 minutes                         | 0 miles /<br>0 minutes                   |  |
| Enhance  | Mobility in PEL Study Area (LOS F)<br>(miles / minutes during PM peak)                                    | 9.67 miles /<br>120 minutes  | 5.31 miles /<br>120 minutes                               | 0.67 miles /<br>45 minutes                         | 0 miles /<br>0 minutes                   |  |
| Mobility   | Total travel time through corridor (minutes) (AM south / PM north)  | 16 / 18<br>minutes           | 15 / 22<br>minutes  | 6 / 6<br>minutes                                   | 6 / 6<br>minutes                         |  |
|  | Average peak hour travel speed through corridor (mph) (AM south / PM north)                               | 22 / 20<br>mph               | 24 / 15<br>mph  | 58 / 58<br>mph                                     | 59 / 59<br>mph                           |  |
|  | Mobility of key intersections within PEL Study Area (number of intersections at LOS E/F)                  | 20 E / 19 F<br>intersections | 13 E / 10 F<br>intersections                              | 4 E / 3 F intersections                            | 5 E / 3 F<br>intersections               |  |
| Access to<br>Downtown                                  | Travel time to key destinations in PEL Study Area (minutes) AM - McCain to Capitol PM - Capitol to McCain | 24 / 39<br>minutes           | 23 / 24<br>minutes  | 8 / 8<br>minutes                                   | 8 / 8<br>minutes                         |  |
| East-West  | Locations allowing for local street connectivity  |                              | - +   |  |  |  |
| Connectivity   | Designs that allow for open spaces across I-30  |                              |   | +  |  |  |
| Connect Bicycle /<br>Pedestrian<br>Friendly Facilities | Grade separated bike / pedestrian accommodations across I-30 (east-west connectivity)                     | 0                            | +   |  |  |  |
| Accommodate<br>Existing Transit<br>and Future Transit  | Transit ridership in the PEL Study Area   | -                            | ++ + +  |  |  |  |
| Minimize<br>Roadway<br>Disruptions                     | Severity of I-30 lane closures, detours during construction   | ++                           | -   |  |  |  |
| Minimize   | Severity of river closures during construction  | ++                           | _   |  |  |  |
| River<br>Disruptions                                   | Location of navigational impediments (bridge piers)   |                              | ++  |  |  |  |
| Opportunity for<br>Economic Development                | Access to existing / potential business sites within the PEL Study Area                                   |                              | -   | - +  |  |  |
| Commitment<br>to Voters                                | Mobility on I-30 main lanes (qualitative)   |                              | -   | +  | +  |  |

cao602 I-530 – Highway 67



# SCREENING MEASURES AND RESULTS - SAFETY



|                   |  | No<br>Action                    | 8-Lane C/D<br>Reasonable<br>Alternative                   | 10-Lane GP<br>Reasonable<br>Alternative                    | 10-Lane C/D<br>Reasonable<br>Alternative                  |
|-------------------|--|---------------------------------|---|--|---|
|                   |  |                                 | 3 main lanes +<br>1 C/D lane widening<br>(each direction) | 3 main lanes +<br>2 main lane widening<br>(each direction) | 3 main lanes +<br>2 C/D lane widening<br>(each direction) |
| Goals             | Measures   |                                 | West East   | West East  |   |
| System            | Potential accident reductions (number of annual crashes)   | 0<br>annual crash<br>reductions | 175<br>annual crash<br>reductions                         | 159<br>annual crash<br>reductions                          | 229<br>annual crash<br>reductions                         |
| Reliability       | Emergency vehicle travel time from Fire Station 1 to accident west of North Hills Blvd in PM (minutes) | 7 minutes                       | 11 minutes  | 4 minutes  | 4 minutes   |
|                   | Total number of conflict points (main lanes and C/D)   | 31 conflict points              | 26 conflict points  | 26 conflict points   | 26 conflict points  |
|                   | Total number of arterial connection conflict points  | 411 conflict points             |   |  |   |
|                   | Number of ramps on I-30 in the study area - main lanes (EB/WB)   | 15 / 15<br>ramps                | 13 / 11<br>ramps  | 14 / 12<br>ramps   | 12 / 10<br>ramps  |
| Improve<br>Safety | Number of ramps on I-30 in the study area - C/D (EB/WB)  | 0 / 0<br>ramps                  | 3/3<br>ramps  | 0 / 0<br>ramps   | 3 / 5<br>ramps  |
|                   | Ramp acceleration, deceleration and weaving lengths (number of lengths not meeting current standards)  | 26                              | 6   | 6  | 7   |
|                   | I-30 roadway and bridge structural conditions  |                                 |   | ++   |   |

<sup>CA0602</sup> I-530 – Highway 67



# SCREENING MEASURES AND RESULTS - COST



|                    |                                     | No<br>Action | Reaso     | e C/D<br>onable<br>native          | Reas             | ane GP<br>onable<br>rnative            | 10-Lane C/D<br>Reasonable<br>Alternative                  |
|--------------------|-------------------------------------|--------------|-----------|------------------------------------|------------------|--|---|
|                    |                                     |              | 1 C/D lan | lanes +<br>e widening<br>irection) | 2 main la        | n lanes +<br>ne widening<br>direction) | 3 main lanes +<br>2 C/D lane widening<br>(each direction) |
| Goals              | Measures                            |              | West      | East                               | West             | East                                   |   |
|                    | Construction cost                   | 0            | Less      |                                    | Base             |  | More  |
| Maximize           | Total cost of ROW acquisition       | 0            | Less      | Less                               | More             | Base                                   | More  |
| Cost<br>Efficiency | Total cost to AHTD                  | 0            | Less      |                                    | More             | Base                                   | More  |
|                    | Total investment required by others | 0            |           |                                    | To Be Determined |  |   |

Base = Least expensive Reasonable Alternative that meets the Purpose & Need and Study Goals



ca0602 I-530 – Highway 67



# SCREENING MEASURES AND RESULTS - ENVIRONMENTAL



|                                 |  | No<br>Action | 8-Lan<br>Reaso<br>Alteri   | nable   | 10-Lane GP<br>Reasonable<br>Alternative                     |   | 10-Lane C/D<br>Reasonable<br>Alternative                    |
|---------------------------------|--|--------------|--|---|---|---|---|
|                                 |  |              | 3 main lanes +<br>1 C/D lane widening<br>(each direction)  |   | 3 main lanes +<br>2 main lane widening<br>(each direction)  |   | 3 main lanes +<br>2 C/D lane widening<br>(each direction)   |
| Goals                           | Measures   |              | West East  |   | West  | East  |   |
|                                 | ROW (acres)  | None         | 7.5  | 7.5 8.7   |   | 8.9   | 9.0   |
|                                 | Parcels (count)                                    | None         | 39   | 39 47   |   | 46  | 46  |
|                                 | Displacements (count)                              | None         | 16 Total  5 Residential 5 Commercial 6 Billboards  | 17 Total  5 Residential  6 Commercial  6 Billboards         | 20 Total  5 Residential  8 Commercial  7 Billboards         | 19 Total  5 Residential 7 Commercial 7 Billboards           | 19 Total • 5 Residential • 7 Commercial • 7 Billboards      |
| Community<br>Impacts            | EJ/LEP   | None         | All EJ/LEP impacts same between Reasonable Alternatives:  6 displacements in EJ/LEP areas: 5 residential and 1 commercial  Decent, safe and sanitary replacement housing available (8 homes for sale, 8 rentals, 33 Section 8 properties)  ROW and property acquisition to follow Uniform Relocation Act  No anticipated impacts to community cohesion  Ramping changes not anticipated to eliminate access  Sensitive noise receptors identified in EJ/LEP areas (6 schools, 1 church, 2 daycares, and 48 residential parcels in low income areas church 2 daycares, and 96 residential parcels in high minority areas) for all Reasonable Alternatives; mitigation anticipated to be post (e.g., noise walls if determined feasible and reasonable and voted on by adjacent property owners)  Beneficial impacts to mobility, safety and E-W connectivity for EJ/LEP populations |   |   |   |   |
| Cultural<br>Resource<br>Impacts | Cultural Resources 1.2                             | None         | No anticipated impacts to recorded archeological sites. One NRHP-eligible historic property (Site #18 – Locust St. Bridge over UPRR) would be impacted by the Reasonable Alternatives. Number of areas along existing and proposed ROW determined to have a high probability for archeologi resources similar for all Reasonable Alternatives (36 areas).  |   |   |   |   |
|                                 | Parks (name / acres) <sup>1</sup>                  | None         | North Shore<br>Riverwalk / 1.4   | North Shore<br>Riverwalk / 1.6                              | North Shore<br>Riverwalk / 1.5                              | North Shore<br>Riverwalk / 1.4                              | North Shore<br>Riverwalk / 1.7                              |
|                                 |  |              | Julius Breckling<br>Riverfront Park / 0.7  | Julius Breckling<br>Riverfront Park / 0.5                   | Julius Breckling<br>Riverfront Park / 1.0                   | Julius Breckling<br>Riverfront Park / 0.5                   | Julius Breckling<br>Riverfront Park / 0.5                   |
|                                 |  |              | William J. Clinton<br>Presidential Center and<br>Park / 0.3  | William J. Clinton<br>Presidential Center and<br>Park / 0.5 | William J. Clinton<br>Presidential Center and<br>Park / 0.3 | William J. Clinton<br>Presidential Center and<br>Park / 0.4 | William J. Clinton<br>Presidential Center<br>and Park / 0.4 |
| Natural                         | Parks (total / acres) <sup>1</sup>                 | None         | 2.4  | 2.6   | 2.8   | 2.3   | 2.6   |
| Resource<br>Impacts             | Waters (acres)                                     | None         | 0.8  | 0.8   | 0.8   | 0.8   | 0.9   |
|                                 | Emergent Wetlands (acres)                          | None         | 0.3  | 0.3   | 0.3   | 0.3   | 0.3   |
|                                 | Forested/Shrub Wetlands (acres)                    | None         | 0.9  | 0.9   | 0.9   | 0.9   | 0.9   |
|                                 | Non-Maintained Herbaceous Vegetation (acres)       | None         | 0.5  | 0.5   | 0.5   | 0.4   | 0.4   |
| 4                               | Woodland Vegetation (acres)                        | None         | 1.3  | 1.3   | 1.9   | 1.9   | 1.9   |
|                                 | Riparian Vegetation (acres)                        | None         | 0.1  | 0.1   | 0.1   | 0.1   | 0.1   |
| Other Improve                   | Hazardous Materials (count)                        | None         | 6  | 6   | 7   | 7   | 8   |
| Other Impacts                   | Traffic Noise Receptors (count)                    | None         | 184 sensitive traffic noise receptors (churches, schools, daycares directly adjacent to ROW potentially impacted   |   |   |   | es)   |
| Public /<br>Agency Input        | Meeting comments (feedback from Public Meeting #3) | None         | 67% F  | avored  | 11% F   | avored  | 22% Favored   |

<sup>1.</sup> Section 4(f) regulations govern the use of land from publicly owned parks, recreation areas, wildlife and waterfowl refuges, and public or private historic sites for Federal highway projects. Section 4(f) applicability to be determined during the NEPA process for impacts to parks and cultural resources.

2. Cultural resources assessment to be completed in accordance with the CA0602 I-30 Cultural Resources Survey Methodology Memo (AHPP Tracking Number 90015.02). Memo coordinated with the Arkansas Historic Preservation Program, State Historic Preservation Officer; concurrence received 2/6/15.

I-530 - Highway 67



# TOP REASONABLE ALTERNATIVE



The study team proposes that the **10-Lane C/D Reasonable Alternative** is the top alternative.

- Has the best mobility and safety performance
- Is only a slightly higher cost than the 10-Lane GP
- Has environmental impacts that are generally similar across all Reasonable Alternatives
- Has C/D roads especially in the downtown section - that allow for better and safer access to and from neighborhoods

Purpose & Need and Study Goals listed in no particular order.

| Purpose & Need                                |              |
|---|--------------|
| Traffic congestion                            | <b>✓</b>     |
| Roadway safety                                | <b>✓</b>     |
| Structural and functional roadway deficiences | <b>✓</b>     |
| Navigational safety                           | <b>✓</b>     |
| Structural and functional bridge deficiences  | $\checkmark$ |

| Study Goals   |          |
|---|----------|
| Improve opportunity for east-west connectivity  | 1        |
| Improve local vehicle access to downtown Little Rock and North Little Rock  | <b>/</b> |
| Accommodate existing transit and future transit   | 1        |
| Minimize river navigation disruptions during/after construction   | <b>/</b> |
| Sustain public and agency input and support for the I-30 corridor improvements                                      | <b>/</b> |
| Maximize I-30 cost efficiency   | <b>/</b> |
| Enhance mobility  | 1        |
| Connect bicycle/pedestrian friendly facilities  | <b>/</b> |
| Improve system reliability  | <b>/</b> |
| Improve safety  | <b>/</b> |
| Follow through on commitment to voters to improve I-30 as part of the Connecting Arkansas Program                   | 1        |
| Avoid and/or minimize impacts to the human and natural environment, including historic and archaeological resources | <b>✓</b> |
| Optimize opportunities for economic development   | <b>/</b> |
| Minimize roadway disruptions during construction  | <b>/</b> |

CA0602 Interstate 530 – Highway 67



# I-30 PEL RECOMMENDATION



### 10-Lane with Downtown C/D

The study team proposes that, with the improvements listed on the PEL Recommendation Overview board, the 10-Lane with Downtown C/D be advanced to NEPA as the PEL Recommendation.

### PEL Recommendation Compared to 10-Lane C/D Reasonable Alternative

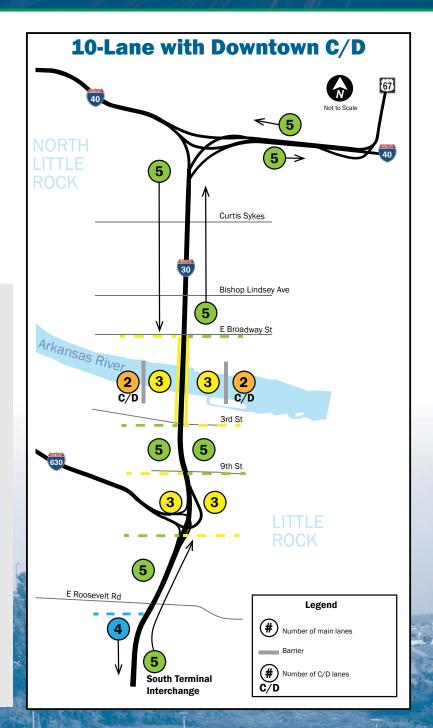
**Mobility** — Improved weaving conditions between northern limits of C/D system and north terminal

**Safety** — Slightly fewer potential crash reductions due to decreased C/D limits, but crash reduction benefits remain high

**Cost** — Minor decrease in cost related to decreased C/D limits

**Environmental** — Similar environmental impacts

More detailed analysis of PEL Recommendation to be performed during NEPA phase.





# PEL RECOMMENDATION OVERVIEW



The following elements are included in the 10-Lane with Downtown C/D per recommendations for further evaluation in NEPA.

### **Incorporated into Design**



## Highway Build

Main Lane Widening

Collector / Distributor (C/D) Roads

Interchange Improvements

Ramp Consolidation / Elimination

Intersection Improvements

Bottleneck Removal

**Auxiliary Lanes** 

Roadway Shoulder Improvements

Frontage Road Improvements

Main Lane Pavement Rehabilitation

Horizontal / Vertical Curve Improvements



### I-30 Bridge

I-30 Arkansas River Bridge Replacement



### Congestion Management

Ramp Metering

Transportation System Management (TSM)

Wayfinding / Signage



#### Other Modes

Bus on Shoulder Bicycle / Pedestrian

### **Future Opportunity**



#### Non-Recurring Congestion Management

Crash Investigation Sites

Roadside / Motorist Assist Enhancements

Improvements to Detour Routes

Variable Speed Limits (Speed Harmonization)

**Queue Warning** 



### Congestion Management

Information Systems / Advanced Traveler Information

Travel Demand Management (TDM)

**Arterial Improvements** 



## Other Modes

Arterial Bus Transit

I-30 Express Bus Transit

Arterial Bus Rapid Transit

Arterial Bus Lanes

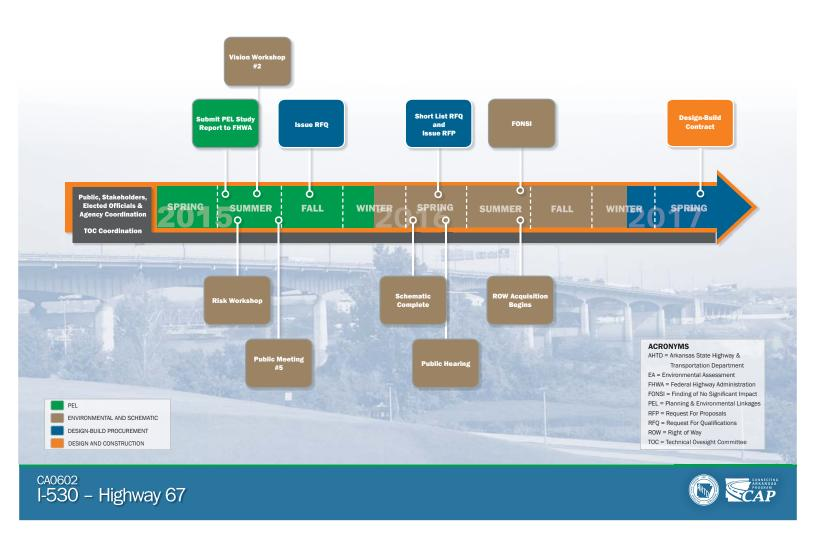
cao602 Interstate 530 – Highway 67





# **I-30 NEPA TIMELINE**







# HOW TO GET INVOLVED



## For more information or to provide comments on the I-30 Planning & Environmental Linkages Study:

#### Let us know what you think:

Info@ConnectingArkansasProgram.com • Email:

• Phone: 501-255-1519

• Mail: Connecting Arkansas Program

RE: I-30 PEL Study

4701 Northshore Drive

North Little Rock, AR 72118

**Website:** www.ConnectingArkansasProgram.com

Twitter: @AHTD

Attend the next public meeting: Late 2015 (During NEPA)









## **Overview of the Public Meeting**

Members of the I-30 PEL Study Team were available to greet public meeting participants as they entered the meeting. Attendees were provided informative handouts and nine distinct stations were set up to provide information on the PEL Study. Study Team staff were available at each station to answer questions. At the final station, meeting participants were invited to submit comments in the comment drop box. An audio recorder was available for anyone wanting to make an oral statement. Meeting participants also learned the many ways in which they could make comments and obtain additional information



# Study Area, Constraints Map and Timeline

Meeting participants were able to view the proposed I-30 PEL study area, review the environmental constraints (such as historic districts and structures, wetlands and parks) and review the PEL study timeline and where we are in that process.



# **Level 3 Screening**

After reviewing Levels 1 and 2 Screening stations, meeting participants were walked through the Level 3 Screening process which evaluated and screened the set of Reasonable Alternatives. The result of the Level 3 Screening was the PEL Recommendation.



## 10-Lane with Downtown C/D Animation

Meeting participants were provided an opportunity to view the animation from the Vissim traffic model. The animation presented the AM peak period traffic for year 2041. Meeting participants were "flown" over the proposed PEL Recommendation, providing a multi-dimensional view and better understanding of the of the proposed I-30 facility.





# **PEL Recommendation Roll Plots**

This station presented roll plots of the I-30 PEL Recommendation. The roll plots included existing and potential proposed right-of-way (ROW), as of date. Study Team members, including engineers and planners, were available to answer question.







### **CITIZEN COMMENT FORM**

#### **AHTD JOB NUMBER CA0602**

I-30 PLANNING AND ENVIRONMENTAL LINKAGES (PEL) STUDY
I-530 – Hwy. 67 (I-30 & I-40)
PULASKI COUNTY

#### **PUBLIC MEETING #4**

HORACE MANN ARTS AND SCIENCE MAGNET MIDDLE SCHOOL (CAFETERIA)
1000 EAST ROOSEVELT ROAD, LITTLE ROCK, AR
4:00 – 7:00 p.m.
THURSDAY, APRIL 16, 2015

Make your comments on this form and leave it with AHTD Connecting Arkansas Program personnel at the meeting or mail it within 15 days to: AHTD Connecting Arkansas Program, RE: I-30 PEL Study, 4701 Northshore Drive, North Little Rock, AR 72118. Email: Info@ConnectingArkansasProgram.com.

| (Please Print)                                   |
|--|
| Name: Oreen Frasier                              |
| Address: 10009 Paymond Dr. Phone: (Sol) 205-9431 |
| Little Rock, AR                                  |
| 78205  |
| E-mail: Turse CL@ slocdobal - net                |
| Comments: As a cardriver and bicycle commuter    |
| have been made in the past and fiture, to        |
| accompande all modes of transportation.          |
| I Lopk at all new plans in our area as           |
| of portunities to make Little Rock a Viable      |
| and livable place to live, and work.             |
| Ty .   |

| hope that all efforts will be made to        |
|--|
| make connections to all walk / bike routes   |
| Though the highways in the past have been    |
| built for cars + It is time to build         |
| hope you will consider this in your future   |
| Dlans to Ackansas.                           |
| Roads are sometimes built to got cars out of |
| town + into town quickly hence cardiivers    |
| who are not tak payers in our community      |
| roads for the Deople that live here and      |
| the tay a recent house in the I fould.       |
| roads to get out of and into town quickly.   |
|  |
|  |
|  |
|  |
|  |
|  |
|  |
|  |
|  |
|  |
| ·  |
|  |
|  |

For additional information, please visit our website at <u>www.ConnectingArkansasProgram.com</u>





## **CITIZEN COMMENT FORM**

#### **AHTD JOB NUMBER CA0602**

I-30 PLANNING AND ENVIRONMENTAL LINKAGES (PEL) STUDY
I-530 – HWY. 67 (I-30 & I-40)
PULASKI COUNTY

#### **PUBLIC MEETING #4**

HORACE MANN ARTS AND SCIENCE MAGNET MIDDLE SCHOOL (CAFETERIA)
1000 EAST ROOSEVELT ROAD, LITTLE ROCK, AR
4:00 – 7:00 p.m.
THURSDAY, APRIL 16, 2015

Make your comments on this form and leave it with AHTD Connecting Arkansas Program personnel at the meeting or mail it within 15 days to: AHTD Connecting Arkansas Program, RE: I-30 PEL Study, 4701 Northshore Drive, North Little Rock, AR 72118. Email: Info@ConnectingArkansasProgram.com.

| (Please Print)                               |
|--|
| Name: KATHY Wells                            |
| Address: 30x 777 Phone: (501) 560 - 6918     |
| <u></u> LR                                   |
| 72203  |
| E-mail:                                      |
|  |
| Comments: DO REPLACE SRIPGE                  |
| DO GETALL FUNDING BEFORE                     |
| ANY CONSTRUCTION                             |
| DONNOT LINK TO ADDED LANES                   |
| TO FG30 - LEAVE THIS                         |
| ACONE!                                       |
| DO NOT ADD LANES -COSTS                      |
| OUTWEIGH OENEFITS/ WOULD (Continued on back) |
| PROMOTE TRANSI                               |
|  |

| DO NOT OVERSHADOW     |
|-----------------------|
| BUILDINGS AT CANTRELL |
| EXIT - KEEP TO SAME   |
| SIZE / FOOT PRINT     |
| As today              |
| DAV DO NOT SLICE OFF  |
| MACARTHUR PARK        |
| BNLY ADD IG30-CANES   |
| IF YOU ROOF OUFR      |
| 1630 - COMMERCE       |
| +O BROADWAY -         |
| Sec PLAN OF           |
| GEO, WITTENBERG       |
|                       |
|                       |

For additional information, please visit our website at <u>www.ConnectingArkansasProgram.com</u>



### **CITIZEN COMMENT FORM**

#### **AHTD JOB NUMBER CA0602**

I-30 PLANNING AND ENVIRONMENTAL LINKAGES (PEL) STUDY
I-530 – Hwy. 67 (I-30 & I-40)
PULASKI COUNTY

#### **PUBLIC MEETING #4**

HORACE MANN ARTS AND SCIENCE MAGNET MIDDLE SCHOOL (CAFETERIA)

1000 EAST ROOSEVELT ROAD, LITTLE ROCK, AR

4:00 - 7:00 P.M.

THURSDAY, APRIL 16, 2015

Make your comments on this form and leave it with AHTD Connecting Arkansas Program personnel at the meeting or mail it within 15 days to: AHTD Connecting Arkansas Program, RE: I-30 PEL Study, 4701 Northshore Drive, North Little Rock, AR 72118. Email: Info@ConnectingArkansasProgram.com.

| I live right at the anamp, with getting in and out of my house. And the moise how are do you plan to handle the moise. Do you The noise is always there no matter the hour and it is a little nerve recking now, so how will it be when the expanding starts. | is this going to be a nightmare for me since   |
|---|--|
| The noise is always there no matter the hour and it is a little nerve recking now, so   | I live right at the onramp, with getting in and  |
| The noise is always there no matter the hour and it is a little nerve recking now, so   | out of my house. And is to how are   |
| hour and it is a little nerve recking now, so   | do you plan to handle the moise. Do you  |
| nour and it is a little nerve recking now, so   | The noise is always there no matter the  |
| how will it be when the expanding starts.   | nour and it is a little nerve recking now, so  |
|   | how will it be when the expanding starts.  |
|   |  |
|   |  |
|   |  |
|   |  |
|   |  |
|   |  |
|   |  |
|   |  |
|   |  |
|   |  |
|   |  |
|   |  |
|   |  |
|   |  |
|   | ST CONTRACTOR OF THE CONTRACTO |
|   |  |
|   |  |
|   |  |
|   | 1  |
|   |  |
|   |  |
|   | V <sup>2</sup> :   |

For additional information, please visit our website at <a href="https://www.ConnectingArkansasProgram.com">www.ConnectingArkansasProgram.com</a>



### CITIZEN COMMENT FORM

#### **AHTD JOB NUMBER CA0602**

I-30 PLANNING AND ENVIRONMENTAL LINKAGES (PEL) STUDY
I-530 – Hwy. 67 (I-30 & I-40)
PULASKI COUNTY

#### **PUBLIC MEETING #4**

HORACE MANN ARTS AND SCIENCE MAGNET MIDDLE SCHOOL (CAFETERIA)
1000 EAST ROOSEVELT ROAD, LITTLE ROCK, AR
4:00 - 7:00 p.m.
THURSDAY, APRIL 16, 2015

Make your comments on this form and leave it with AHTD Connecting Arkansas Program personnel at the meeting or mail it within 15 days to: AHTD Connecting Arkansas Program, RE: I-30 PEL Study, 4701 Northshore Drive, North Little Rock, AR 72118. Email: Info@ConnectingArkansasProgram.com.

| (Please Print)   |
|--|
| Name: Mike Anders  |
| Address: 1212 Gable Dr Phone: (501) 680 - 4513   |
| LR AR 72205  |
|  |
| E-mail: mike anders 101@gmail.com  |
| Comments: We have property at E Broadway & LOCUST NLR  |
| - Site of Valero Gas station -   |
| It is Very important to us to maintain access to   |
| LOCUST St as an exit from the station Waccess  |
| to the on-ramp for I 30 headed North & East  |
| en de la companya del companya de la companya del companya de la c |
|  |



### CITIZEN COMMENT FORM

#### AHTD JOB NUMBER CA0602

I-30 PLANNING AND ENVIRONMENTAL LINKAGES (PEL) STUDY
I-530 – Hwy. 67 (I-30 & I-40)
PULASKI COUNTY

#### **PUBLIC MEETING #4**

HORACE MANN ARTS AND SCIENCE MAGNET MIDDLE SCHOOL (CAFETERIA)
1000 EAST ROOSEVELT ROAD, LITTLE ROCK, AR
4:00 – 7:00 P.M.
THURSDAY, APRIL 16, 2015

Make your comments on this form and leave it with AHTD Connecting Arkansas Program personnel at the meeting or mail it within 15 days to: AHTD Connecting Arkansas Program, RE: I-30 PEL Study, 4701 Northshore Drive, North Little Rock, AR 72118. Email: Info@ConnectingArkansasProgram.com.

| (Please Print)  |   |
|---|---|
| Name: MARILY J. Plant                                 |   |
| Address: 2222 SmoTT ST<br>L.R. Ar 72206               | Phone: ( <u>601</u> ) <u>376 - 6228</u>   |
| E-mail: Plantss @ aol, Com                            |   |
| Comments: I think the 10<br>Solution I aprove<br>far. | lane Scenario is the of the Achemotics So |
|   |   |



### **CITIZEN COMMENT FORM**

#### **AHTD JOB NUMBER CA0602**

I-30 PLANNING AND ENVIRONMENTAL LINKAGES (PEL) STUDY
I-530 – HWY. 67 (I-30 & I-40)
PULASKI COUNTY

#### **PUBLIC MEETING #4**

HORACE MANN ARTS AND SCIENCE MAGNET MIDDLE SCHOOL (CAFETERIA)

1000 EAST ROOSEVELT ROAD, LITTLE ROCK, AR

4:00 – 7:00 p.m.

THURSDAY, APRIL 16, 2015

Make your comments on this form and leave it with AHTD Connecting Arkansas Program personnel at the meeting or mail it within 15 days to: AHTD Connecting Arkansas Program, RE: I-30 PEL Study, 4701 Northshore Drive, North Little Rock, AR 72118. Email: <a href="mailto:lnfo@ConnectingArkansasProgram.com">lnfo@ConnectingArkansasProgram.com</a>.

| (Please Print)  |
|---|
| Name: Shan Minyand  |
| Name: Bran Minyand  Address: 2 Pilot Point PL Phone: 501, 666 - 4208  LR 17205                              |
| LR 17205  |
|   |
| E-mail: Dranemingarel ogmail con  |
| Comments: I thank to lanes is too much.  B would be sufficient you cannot build your way out is conjection. |
| & would be sufficient you cannot  |
| fuld your way out is confestion.  |
| Citil need to rename 40 to 30   |
| and the north leg of 30 to 530.   |
|   |



## **CITIZEN COMMENT FORM**

#### AHTD JOB NUMBER CA0602

I-30 PLANNING AND ENVIRONMENTAL LINKAGES (PEL) STUDY
I-530 – Hwy. 67 (I-30 & I-40)
PULASKI COUNTY

#### **PUBLIC MEETING #4**

HORACE MANN ARTS AND SCIENCE MAGNET MIDDLE SCHOOL (CAFETERIA)
1000 EAST ROOSEVELT ROAD, LITTLE ROCK, AR
4:00 – 7:00 p.m.
Thursday, April 16, 2015

Make your comments on this form and leave it with AHTD Connecting Arkansas Program personnel at the meeting or mail it within 15 days to: AHTD Connecting Arkansas Program, RE: I-30 PEL Study, 4701 Northshore Drive, North Little Rock, AR 72118. Email: Info@ConnectingArkansasProgram.com.

| (Please Print) Ray Roberts   |
|--|
|  |
| Address: Cc109 Stoney RP. Phone: 59 ) 945 - 0555  No. CITTLE Rock, WAR 72117 |
| No. CITTLE ROCK, WIR 72117   |
|  |
| E-mail: I-40   |
|  |
| Comments: MC CATN BLVD to I 440  |
| * \ \ \ \ \ \ \ \ \ \ \ \ \ \ \ \ \ \ \                                      |
|  |
| 4P TITITITIELLE DIVER- under Contsenction                                    |
| - M  |
|  |
| CAIN   |
| BUD  |
| (Continued on back)  |



## **CITIZEN COMMENT FORM**

#### **AHTD JOB NUMBER CA0602**

I-30 PLANNING AND ENVIRONMENTAL LINKAGES (PEL) STUDY
I-530 – HWY. 67 (I-30 & I-40)
PULASKI COUNTY

#### PUBLIC MEETING #4

HORACE MANN ARTS AND SCIENCE MAGNET MIDDLE SCHOOL (CAFETERIA)
1000 EAST ROOSEVELT ROAD, LITTLE ROCK, AR
4:00 – 7:00 p.m.
THURSDAY, APRIL 16, 2015

Make your comments on this form and leave it with AHTD Connecting Arkansas Program personnel at the meeting or mail it within 15 days to: AHTD Connecting Arkansas Program, RE: I-30 PEL Study, 4701 Northshore Drive, North Little Rock, AR 72118. Email: Info@ConnectingArkansasProgram.com.

| (Please Print)  |
|---|
| Name: Don W. Molden   |
| Address: 1809 Bragg Phone: (501) 372 7015  Little Rock AR 72206 |
|   |
| E-mail: don, Molden Q att, net                                  |
| Comments: Great Lay out, all my ovestoin was                    |
| answer.   |
|   |
|   |
|   |
|   |

(Please Print)



### **CITIZEN COMMENT FORM**

#### **AHTD JOB NUMBER CA0602**

I-30 PLANNING AND ENVIRONMENTAL LINKAGES (PEL) STUDY
I-530 – HWY. 67 (I-30 & I-40)
PULASKI COUNTY

#### **PUBLIC MEETING #4**

HORACE MANN ARTS AND SCIENCE MAGNET MIDDLE SCHOOL (CAFETERIA)
1000 EAST ROOSEVELT ROAD, LITTLE ROCK, AR
4:00 – 7:00 p.m.
THURSDAY, APRIL 16, 2015

Make your comments on this form and leave it with AHTD Connecting Arkansas Program personnel at the meeting or mail it within 15 days to: AHTD Connecting Arkansas Program, RE: I-30 PEL Study, 4701 Northshore Drive, North Little Rock, AR 72118. Email: Info@ConnectingArkansasProgram.com.

| Name: PATRICK ANDERS                              |
|---|
| Address: 1401 LONGTREE DR Phone: (501) 228 - 502] |
| L.R. AR 72212                                     |
|   |
| E-mail: PATRICK, ANDERS & COMCAST, NET            |
| Comments: BIG CONCERN ABOUT NEW R.O.W. ON BOWY    |
| LOCUST N. E. CORNER, AR. ALREDY TOOK LAND WHEN    |
| BOWY PROJ. DONE SEVERAL YEARS AGO.                |
| ALGO CONCERN ABOUT ACCESS ONTO LOCUST W/ NEW      |
| ON RAMP RE-LOCATION.                              |
|   |
|   |
|   |





## **CITIZEN COMMENT FORM**

#### **AHTD JOB NUMBER CA0602**

I-30 PLANNING AND ENVIRONMENTAL LINKAGES (PEL) STUDY
I-530 – HWY. 67 (I-30 & I-40)
PULASKI COUNTY

#### **PUBLIC MEETING #4**

HORACE MANN ARTS AND SCIENCE MAGNET MIDDLE SCHOOL (CAFETERIA)

1000 EAST ROOSEVELT ROAD, LITTLE ROCK, AR

4:00 – 7:00 p.m.

THURSDAY, APRIL 16, 2015

Make your comments on this form and leave it with AHTD Connecting Arkansas Program personnel at the meeting or mail it within 15 days to: AHTD Connecting Arkansas Program, RE: I-30 PEL Study, 4701 Northshore Drive, North Little Rock, AR 72118. Email: <a href="mailto:lnfo@ConnectingArkansasProgram.com">lnfo@ConnectingArkansasProgram.com</a>.

| (Please Print)   |
|--|
| Name: MARY JURNER  |
| Address: 1808 Vance Phone: (501) 765 - 1243                                      |
| Little Rock, AR.   |
|  |
| E-mail: Lurner Mary Jack Dyattoo. Com  |
| Comments: My only concern is the   |
| noise, we here the Freeway pretty well   |
| noise, we here the Freeway pretty well<br>now, just can't imagine any More noise |
|  |
|  |
|  |
|  |



## **CITIZEN COMMENT FORM**

#### AHTD JOB NUMBER CA0602

I-30 PLANNING AND ENVIRONMENTAL LINKAGES (PEL) STUDY
I-530 – HWY. 67 (I-30 & I-40)
PULASKI COUNTY

#### **PUBLIC MEETING #4**

HORACE MANN ARTS AND SCIENCE MAGNET MIDDLE SCHOOL (CAFETERIA)
1000 EAST ROOSEVELT ROAD, LITTLE ROCK, AR
4:00 - 7:00 p.m.
THURSDAY, APRIL 16, 2015

Make your comments on this form and leave it with AHTD Connecting Arkansas Program personnel at the meeting or mail it within 15 days to: AHTD Connecting Arkansas Program, RE: I-30 PEL Study, 4701 Northshore Drive, North Little Rock, AR 72118. Email: Info@ConnectingArkansasProgram.com.

| (Please Print)                 |                            |
|--------------------------------|----------------------------|
| Name: Alex Margan              |                            |
| Address: 12065 Paul Gells      | Phone: (Scl.) 303 - Sycl   |
|                                | _<br>_                     |
| E-mail: montred-marga ~ by you | e.co~                      |
| Comments: The diversing        | diamond at contrall should |
| be Eleverated for              | ely instead of a Signal    |
|                                |                            |
| *                              |                            |
|                                |                            |





### **CITIZEN COMMENT FORM**

#### **AHTD JOB NUMBER CA0602**

I-30 PLANNING AND ENVIRONMENTAL LINKAGES (PEL) STUDY
I-530 – HWY. 67 (I-30 & I-40)
PULASKI COUNTY

#### **PUBLIC MEETING #4**

HORACE MANN ARTS AND SCIENCE MAGNET MIDDLE SCHOOL (CAFETERIA)
1000 EAST ROOSEVELT ROAD, LITTLE ROCK, AR
4:00 - 7:00 p.m.
THURSDAY, APRIL 16, 2015

Make your comments on this form and leave it with AHTD Connecting Arkansas Program personnel at the meeting or mail it within 15 days to: AHTD Connecting Arkansas Program, RE: I-30 PEL Study, 4701 Northshore Drive, North Little Rock, AR 72118. Email: Info@ConnectingArkansasProgram.com.

| (Please Print)<br>Name : PoN CHAMBE | RS           |
|-------------------------------------|--------------|
| Address:                            | Phone: ()    |
| ·                                   |              |
| E-mail: TOCA @ COMORAS              | TINET        |
| Comments: FULL ACCESS               | AT W Has BUD |
| I 40 EB<br>I 40 WB EXCT             |              |
| I 40 WB EXCT                        |              |
|                                     |              |
|                                     |              |





#### **AHTD JOB NUMBER CA0602**

I-30 PLANNING AND ENVIRONMENTAL LINKAGES (PEL) STUDY
I-530 – HWY. 67 (I-30 & I-40)
PULASKI COUNTY

#### **PUBLIC MEETING #4**

HORACE MANN ARTS AND SCIENCE MAGNET MIDDLE SCHOOL (CAFETERIA)
1000 EAST ROOSEVELT ROAD, LITTLE ROCK, AR
4:00 – 7:00 p.m.
THURSDAY, APRIL 16, 2015

Make your comments on this form and leave it with AHTD Connecting Arkansas Program personnel at the meeting or mail it within 15 days to: AHTD Connecting Arkansas Program, RE: I-30 PEL Study, 4701 Northshore Drive, North Little Rock, AR 72118. Email: Info@ConnectingArkansasProgram.com.

| (Please Print)  |
|---|
| (Please Print) Name: KOBGRT E. PLANT, SR                              |
| Address: <u>1211 9 Corr, 51</u> Phone: ( <u>501</u> ) <u>376 6228</u> |
| E-mail: P/ant55@ 901. Com   |
| Comments: CoalCGRAINS ALL FLOTURE MCETING                             |
| HANDION TO ENTER YOUR ASSEMBLY  |
|   |
|   |



### **CITIZEN COMMENT FORM**

#### **AHTD JOB NUMBER CA0602**

I-30 PLANNING AND ENVIRONMENTAL LINKAGES (PEL) STUDY
I-530 – HWY. 67 (I-30 & I-40)
PULASKI COUNTY

#### **PUBLIC MEETING #4**

HORACE MANN ARTS AND SCIENCE MAGNET MIDDLE SCHOOL (CAFETERIA)
1000 EAST ROOSEVELT ROAD, LITTLE ROCK, AR
4:00 - 7:00 p.m.
THURSDAY, APRIL 16, 2015

Make your comments on this form and leave it with AHTD Connecting Arkansas Program personnel at the meeting or mail it within 15 days to: AHTD Connecting Arkansas Program, RE: I-30 PEL Study, 4701 Northshore Drive, North Little Rock, AR 72118. Email: Info@ConnectingArkansasProgram.com.

| (Please Print)   |
|--|
| Name : EDD LE MARTIN (COULSON O'LCOMPANY)  |
| Address: 1434Picc Ave Phone: (501) 244 - 5204  NCR, AR 72114   |
| E-mail: eddie. M@ coulsonoil. com  |
| Comments: OBJECT TO Remove OF 6th 19th STAIT BRITSHIST   |
| Comments: OBJECT TO Remove OF 6th 19#STriT Erits hist OBECT to Taking on North sine of E. Bearen AginNLR |
| NERD ACCOS TONEW EMP-INCE RANK ON E. Bronoway, NLR   |
|  |
| ^  |
|  |
|  |

#### **Caitlin Hathaway**

From:

Connecting Arkansas Program <info@connectingarkansasprogram.com> on behalf of

Connecting Arkansas Program

Sent:

Thursday, April 23, 2015 9:13 AM

To:

CA0602\_I-530-Hwy.\_67\_Widening\_Reconst.\_I-30\_I-40\_F.Comments7@docs.e-

builder.net

Subject:

2015-04-17\_EML\_CA0602\_Chapman\_CAPOnlineRequest

From: dan.chapman@sbcglobal.net [mailto:dan.chapman@sbcglobal.net]

Sent: Friday, April 17, 2015 6:19 AM

To: info@connectingarkansasprogram.com

Subject: CAP Online Request

From: Dan Chapman dan.chapman@sbcglobal.net

Can you provide me a list of the 19 structures, five homes, seven commercial properties

#### **Caitlin Hathaway**

From: Connecting Arkansas Program <info@connectingarkansasprogram.com> on behalf of

Connecting Arkansas Program

Sent: Thursday, April 23, 2015 9:12 AM

To: CA0602\_I-530-Hwy.\_67\_Widening\_Reconst.\_I-30\_I-40\_F.Comments7@docs.e-

builder.net

Subject: 2015-04-18\_EML\_CA0602\_Sanders\_CAPOnlineRequest

From: us sanders@yahoo.com [mailto:us sanders@yahoo.com]

**Sent:** Saturday, April 18, 2015 2:42 PM **To:** info@connectingarkansasprogram.com

Subject: CAP Online Request

From: Shela Sanders us sanders@yahoo.com

Please make No widening of I-630 that would encroach on the Historic McArthur or Historic Governors mansion districts.

From:

Connecting Arkansas Program <info@connectingarkansasprogram.com> on behalf of

Connecting Arkansas Program

Sent:

Thursday, April 23, 2015 9:12 AM

To:

CA0602\_I-530-Hwy.\_67\_Widening\_Reconst.\_I-30\_I-40\_F.Comments7@docs.e-

builder.net

Subject:

 $2015\text{-}04\text{-}18\_EML\_CA0602\_Walker\_IDONOTWantAnyWideningOfI630}$ 

From: Robert Walker [mailto:therobertwalker@hotmail.com]

Sent: Saturday, April 18, 2015 11:28 PM
To: <a href="mailto:info@connectingarkansasprogram.com">info@connectingarkansasprogram.com</a>
Subject: I DO NOT want any widening of I-630

I DO NOT want any widening of I-630

from Robert Charles Walker 3224 West Capitol Little Rock, Ar. 72205 telephone 501-666-6111

therobertwalker@hotmail.com

From:

Connecting Arkansas Program <info@connectingarkansasprogram.com> on behalf of

Connecting Arkansas Program

Sent:

Thursday, April 23, 2015 9:11 AM

To:

CA0602\_I-530-Hwy.\_67\_Widening\_Reconst.\_I-30\_I-40\_F.Comments7@docs.e-

builder.net

Subject:

2015-04-19\_EML\_CA0602

\_Tatum\_WideningOfI630AndOtherChangesToDowntownLittleRock

From: Kay Tatum [mailto:kay.tatum@yahoo.com]

Sent: Sunday, April 19, 2015 6:55 PM

To: info@connectingarkansasprogram.com

Subject: Widening of I-630 and other changes to Downtown Little Rock

## To Whom It May Concern:

As a resident of downtown Little Rock's MacArthur Park Historic District, I am very opposed to the widening of I-630. Residents choose where they live (Benton, Cabot, Conway, etc). Considerations should be made by these individuals with regard to the commute to their place of employment prior to selecting to live in these areas. Downtown should not suffer the consequences and be punished because these individuals desire to live outside of the City. Make it a toll-way, and that would certainly decrease use of I-630 while generating revenue. Promote mass transit.

I understand that funding is not even in place at this time to proceed. Please do not consider until funding is in place.

Above all, consider the historic homes and the historic buildings, as well as new construction, to include the high-rise condominiums downtown when proposing changes. Historic Arkansas Museum and the Main Library, as well as historic buildings in the River Market would certainly suffer the consequences of an elevated interstate. The new highrise condominiums would severely suffer from an elevated interstate. Residents invested because of the VIEW and now you consider changing that? Do NOT make their investments worthless! I am very opposed to this idea.

Respectfully, Kay Tatum (501) 529-3802

From:

Connecting Arkansas Program <info@connectingarkansasprogram.com> on behalf of

Connecting Arkansas Program

Sent:

Thursday, April 23, 2015 9:10 AM

To:

CA0602\_I-530-Hwy.\_67\_Widening\_Reconst.\_I-30\_\_I-40\_F.Comments7@docs.e-

builder.net

Subject:

2015-04-20\_EML\_CA0602\_Fleming\_WideningOfI30ThroughDowntownLittleRock

----Original Message-----

From: Robert Fleming [mailto:leeflem@me.com]

Sent: Monday, April 20, 2015 5:14 PM To: info@connectingarkansasprogram.com

Subject: Widening of I-30 through Downtown Little Rock

#### To Whom It May Concern

I am writing to voice my objection to widening the I-30 corridor through downtown Little Rock. I not only live in this area, but I own several residential rental properties that would be negatively impacted. The congestion that is being addressed by this widening only happens for a relatively minute length of time each day. The majority of the day the traffic flow is more than adequate. To consume such a large mass of valuable, historic land to accommodate such a small amount of time does not make since.

I urge those in the decision making process to consider NOT widening I-30. And, to consider alternatives for traffic and the transportation of people - rail, car pooling, etc...

Thank you for your consideration -

R. Lee Fleming Owner, WFM Enterprises Resident, 2126 S. Arch St, Little Rock, AR

Sent from my iPad

From:

Hetzel, Jon, D <jdhetzel@garverusa.com> on behalf of Hetzel, Jon, D

Sent:

Monday, May 04, 2015 9:40 AM

To:

CA0602\_I-530-Hwy.\_67\_Widening\_Reconst.\_I-30\_I-40\_F.Comments7@docs.e-

builder.net

Subject:

04-20-15\_EML\_CA0602\_Gibbens\_I30ProjectLittleRock

From: Johnston, Perry M.

Sent: Monday, April 20, 2015 11:33 AM

To: Wylie, Keli

**Cc:** Ingram, Jeff L.; Braden, James F. **Subject:** I-30 Project - Little Rock

Keli,

Mr. Tom Gibbens, Arkansas General Manager for Lamar Outdoor Advertising, read an article stating that 6 billboards owned by Lamar would be affected by the proposed reconstruction of the I-30 bridge. Mr. Gibbens has asked for more detailed information concerning which billboards may be involved. He can be contacted as follows:

Phone:

501-562-2476

Email:

tgibbens@lamar.com

Thanks,

Perry

From:

Hetzel, Jon, D <jdhetzel@garverusa.com> on behalf of Hetzel, Jon, D

Sent:

Monday, May 04, 2015 9:24 AM

To:

CA0602\_I-530-Hwy.\_67\_Widening\_Reconst.\_I-30\_I-40\_F.Comments7@docs.e-

builder.net

Subject:

2015-04-20\_EML\_CA0602\_Oman\_I30CorridorStudyPELRecommendationsDisplacements

**From:** Noel Oman [mailto:noman@arkansasonline.com]

Sent: Monday, April 20, 2015 11:57 AM

To: Straessle, Danny

**Subject:** I-30 Corridor Study PEL Recommendations — Displacements

Danny,

The environmental screening for the Top Reasonable Alternative showed that a total of 19 displacements would result if, of course, it the project was built without any changes in the NEPA or design-build process. They included five residential, seven commercial and seven billboards. May I have a list and location of those properties?

Noel

Noel Oman Staff Writer Arkansas Democrat-Gazette Little Rock, Arkansas

Tel: 501.399.3646

"People ask me what I do in winter when there's no baseball. I'll tell you what I do. I stare out the window and wait for spring."

Rogers Hornsby

#### **April English**

From: Connecting Arkansas Program <info@connectingarkansasprogram.com> on behalf of

Connecting Arkansas Program

**Sent:** Tuesday, May 12, 2015 1:17 PM

To: CA0602\_I-530-Hwy.\_67\_Widening\_\_Reconst.\_I-30\_I-40\_F.Comments7@docs.e-

builder.net

**Subject:** 2015-04-20\_EML\_CA0602\_Roble\_I30 PublicInvolvementMeeting

From: Robert Roble [mailto:rroble@massman.net]

Sent: Monday, April 20, 2015 10:04 AM
To: <a href="mailto:lnfo@ConnectingArkansasProgram.com">lnfo@ConnectingArkansasProgram.com</a>
Subject: I30 Public Involvement Meeting

Hi Jon,

Would it be possible to get a copy of any information which was presented at the I30 public meeting last week? We were unable to attend.

Much appreciated!

Regards, Bob Roble

Robert F. Roble

**Business Development Manager** 

#### Massman Construction Co.

1000 Edwards Avenue, Suite A | Harahan, LA 70123 | Mobile 816.807.9096 | Office 504.733.0720 8901 State Line Road, Suite 240 | Kansas City, MO 64114 | Mobile 816.807.9096 | Office 816.523.1000



www.massman.net | rroble@massman.net

Connecting Arkansas Program <info@connectingarkansasprogram.com> on behalf of

Connecting Arkansas Program

Sent:

From:

Thursday, April 23, 2015 9:07 AM

To:

CA0602\_I-530-Hwy.\_67\_Widening\_Reconst.\_I-30\_I-40\_F.Comments7@docs.e-

builder.net

Subject:

2015-04-21\_EML\_CA0602\_Collins\_Question

From: Will Collins [mailto:Will@cypress-properties.com]

**Sent:** Tuesday, April 21, 2015 4:23 PM **To:** Connecting Arkansas Program

Subject: Question

Hello,

Can you please let me know if any of my company's properties will be affected by the planned expansion of I-30/I-40. Our property is highlighted in red. I believe the large parcel near the bottom left of the images will not be affected, but I am not sure about the other three north of the highway. We have a billboard that I hope is not affected (see third image).

Image 1:

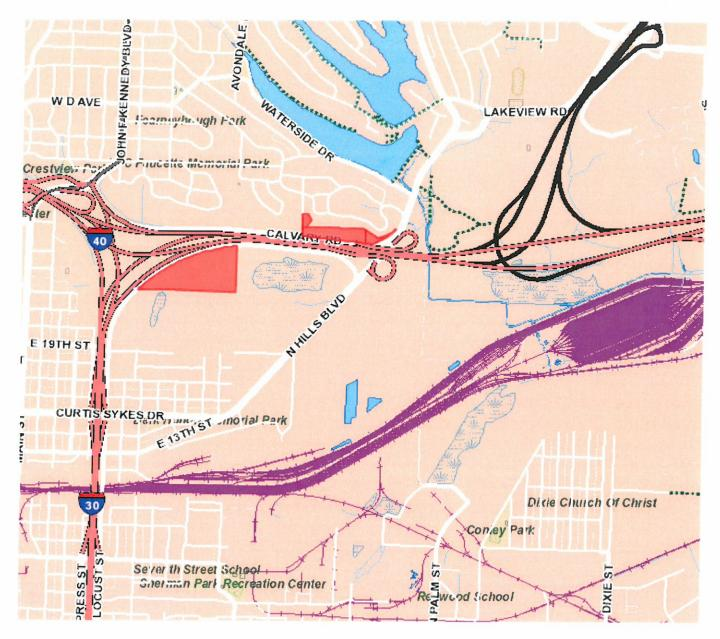
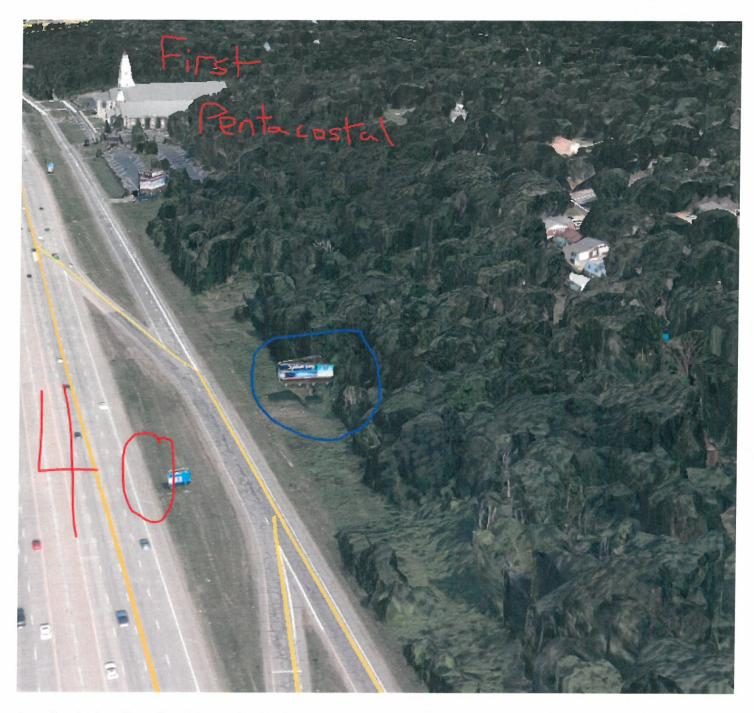


Image 2:



Image 3:



Sorry for the (very) rough writing on the third image, I am not very adept when it comes to freehand with a computer mouse!

Thank you.

William B. Collins
Cypress Properties
2200 N. Rodney Parham Rd.
Little Rock, AR 72212
o: (501) 907-9070
f: (501) 224-4588
www.cypress-properties.com

From: Connecting Arkansas Program <info@connectingarkansasprogram.com> on behalf of

Connecting Arkansas Program

Sent: Thursday, April 23, 2015 9:09 AM

To: CA0602\_I-530-Hwy.\_67\_Widening\_\_Reconst.\_I-30\_I-40\_F.Comments7@docs.e-

builder.net

**Subject:** 2015-04-21\_EML\_CA0602\_Jones\_ProposedI30Expansion

From: beverly jones [mailto:bevhoodjones@yahoo.com]

**Sent:** Tuesday, April 21, 2015 3:13 PM **To:** <u>info@connectingarkansasprogram.com</u>

Subject: Proposed I-30 Expansion

A city can take decades to rebuild a decimated neighborhood. Just like a sound family structure leads to a sound citizenry, sound policies considering long term effects on the community lead to a prosperous and happy community. Do not throw good money after bad. Listen to the cries of those directly effected!

I know these things from living the history of the downtown, Quapaw, Mansion and Midtown areas. When money is at issue, policymakers must still ultimately make judgments that best fit into the fabric of Our Town.

Beverly Jones 2222 South Gaines Street Little Rock, Arkansas 72206

#### **April English**

From: Connecting Arkansas Program <info@connectingarkansasprogram.com> on behalf of

Connecting Arkansas Program

Sent: Thursday, April 23, 2015 9:08 AM

To: CA0602\_I-530-Hwy.\_67\_Widening\_\_Reconst.\_I-30\_I-40\_F.Comments7@docs.e-

builder.net

**Subject:** 2015-04-21\_EML\_CA0602\_McRae\_PropertyOwnerAt10th&I30

Attachments: 3804\_001.pdf

From: Wylie, Keli [mailto:Keli.Wylie@ahtd.ar.gov]

**Sent:** Tuesday, April 21, 2015 4:19 PM **To:** Connecting Arkansas Program

Subject: Fwd: Property owner at 10th & I-30

FYI

#### Begin forwarded message:

From: "Martin, Chuck L." < Chuck. Martin@ahtd.ar.gov>

Date: April 21, 2015 at 3:34:43 PM CDT

To: "Wylie, Keli" < Keli. Wylie@ahtd.ar.gov >, "Browning, Benjamin" < Benjamin.Browning@ahtd.ar.gov >

Subject: Property owner at 10th & I-30

I just received a call from Mr. McRae. He requested information regarding the impacts due to the concept shown at a public meeting. I believe this is the Design-Build project. Can one of you provide that information or contact him. He gave the location of his property and email address on attached note.

Thanks,

Mr. Chuck Martin, P.E. Asst. Division Head - Roadway Design Ph. 501.569.2337

Fax 501.569.2057

Arkansas State Highway & Transportation Dept.

P.O. Box 2261; Little Rock, AR 72203

From:

Connecting Arkansas Program <info@connectingarkansasprogram.com> on behalf of

Connecting Arkansas Program

Sent:

Thursday, April 23, 2015 9:00 AM

To:

CA0602\_I-530-Hwy.\_67\_Widening\_Reconst.\_I-30\_\_I-40\_F.Comments7@docs.e-

builder.net

Subject:

2015-04-21\_EML\_CA0602\_Price\_SyncWeeklyInterstateQuestion

----Original Message----

From: Joseph Price [mailto:Joseph@syncweekly.com]

Sent: Tuesday, April 21, 2015 10:06 AM To: <a href="mailto:lnfo@ConnectingArkansasProgram.com">lnfo@ConnectingArkansasProgram.com</a> Subject: Sync Weekly Interstate question

Hello,

This is Joseph Price for Sync Weekly. We saw that someone has made a pitch for a 10 lane interstate in downtown Little Rock.

We were interested in knowing what that could mean for Little Rock itself as far as business goes. If it would have an effect or if it would be business as usual. We were particularly interested in knowing if current conditions throw many people off the idea of coming downtown and if speedier traffic would curb that reluctance.

Thanks, Joseph Price

From: Connecting Arkansas Program <info@connectingarkansasprogram.com> on behalf of

Connecting Arkansas Program

Sent: Thursday, April 23, 2015 9:06 AM

To: CA0602\_I-530-Hwy.\_67\_Widening\_Reconst.\_I-30\_I-40\_F.Comments7@docs.e-

builder.net

**Subject:** 2015-04-22\_EML\_CA0602\_Burney\_CAPOnlineRequest

From: brw6258@aol.com [mailto:brw6258@aol.com]

**Sent:** Wednesday, April 22, 2015 4:53 PM **To:** info@connectingarkansasprogram.com

Subject: CAP Online Request

From: Belinda Burney brw6258@aol.com

Curtis Sykes exit North should be moved back SOUTH, not North.

#### **April English**

From: Connecting Arkansas Program <info@connectingarkansasprogram.com> on behalf of

Connecting Arkansas Program

**Sent:** Tuesday, May 12, 2015 1:18 PM

To: CA0602\_I-530-Hwy.\_67\_Widening\_\_Reconst.\_I-30\_I-40\_F.Comments7@docs.e-

builder.net

**Subject:** 2015-04-22\_EML\_CA0602\_Fries\_PublicInvolvementMeeting

From: Fries, Andrew (Andy) [mailto:afries@burnsmcd.com]

Sent: Wednesday, April 22, 2015 1:39 PM
To: <a href="mailto:lnfo@ConnectingArkansasProgram.com">lnfo@ConnectingArkansasProgram.com</a>
Subject: CA0602 Public Involvement Meeting

John,

I wanted to let you know that I tried to download the first handout and the file is either really large, or something might be wrong with the link. It wants to open it, but it just sits at a blank screen. Problem might be on my end. <a href="https://connectingarkansasprogram.com/downloads/118/public-meeting-notice-flier-april-2015-ca0602/">https://connectingarkansasprogram.com/downloads/118/public-meeting-notice-flier-april-2015-ca0602/</a>

All the other links worked fine.

Great public meeting last Thursday. Very well laid out. Hope you guys are getting a lot of good feedback.

Regards, Andy

#### Andy Fries, PE\*, ENV SP \ Burns & McDonnell

Project Manager o 314-682-1635 \ m 314-704-4296

afries@burnsmcd.com \ burnsmcd.com

425 S. Woodsmill Rd., Suite 300 \ St. Louis, MO 63017



Proud to be one of FORTUNE's 100 Best Companies to Work For

\*Registered in MO, AR, TX, KS, NC

Please consider the Environment before printing this email

## ARKANSAS STATE HIGHWAY AND TRANSPORTATION DEPARTMENT (AHTD)

(Please Print)

Name: Lawrence Finn





### **CITIZEN COMMENT FORM**

#### **AHTD JOB NUMBER CA0602**

I-30 PLANNING AND ENVIRONMENTAL LINKAGES (PEL) STUDY
I-530 – Hwy. 67 (I-30 & I-40)
PULASKI COUNTY

#### **PUBLIC MEETING #4**

HORACE MANN ARTS AND SCIENCE MAGNET MIDDLE SCHOOL (CAFETERIA)
1000 EAST ROOSEVELT ROAD, LITTLE ROCK, AR
4:00 – 7:00 p.m.
THURSDAY, APRIL 16, 2015

Make your comments on this form and leave it with AHTD Connecting Arkansas Program personnel at the meeting or mail it within 15 days to: AHTD Connecting Arkansas Program, RE: I-30 PEL Study, 4701 Northshore Drive, North Little Rock, AR 72118. Email: Info@ConnectingArkansasProgram.com.

| Address:                                      | North Little Rock  | Phone: (404)                               | 931         | 8426            |             |
|---|--|--|-------------|-----------------|-------------|
| E-mail:                                       | Lawfinn@dakdev.com   |  | -           |                 |             |
|   | lane solution does not seem to sl                            |  |             |                 |             |
|   | o dedicated ROW for alternate tr                             |  |             |                 |             |
| occupa <u>nt</u> automo                       | biles and commerce <sub>.</sub> Typically, ur                | ban areas will expand H                    | ighways on  | nly to encourag | ge more     |
| single occupant a                             | utomobiles ultimately confronting                            | the same problems year                     | s from now  | v. The probles  | m is        |
| not being solved it                           | t is only being perpetuated. It wou                          | ld be interesting to see h                 | ow the mo   | del would look  | k           |
| considering econom                            | nic and population growth over the                           | e nxt 20 years. Unfortuna                  | ately AHT   | D is not asking | g the right |
| questions and theref<br>as other congested si | fore will not deliver long term solu<br>ster Cities (Continu | ntions. Arkansas will cont<br>ned on back) | tinue to ma | ake the same m  | ustakes     |

## **ARKANSAS STATE HIGHWAY AND** TRANSPORTATION DEPARTMENT (AHTD)

(Please Print)



## **CITIZEN COMMENT FORM**

#### AHTD JOB NUMBER CA0602

I-30 PLANNING AND ENVIRONMENTAL LINKAGES (PEL) STUDY I-530 – Hwy. 67 (I-30 & I-40) Pulaski County

RECEIVED

#### **PUBLIC MEETING #4**

GARVER, LLC HORACE MANN ARTS AND SCIENCE MAGNET MIDDLE SCHOOL (CAFETERIA) 1000 EAST ROOSEVELT ROAD, LITTLE ROCK, AR 4:00 - 7:00 P.M.THURSDAY, APRIL 16, 2015

Make your comments on this form and leave it with AHTD Connecting Arkansas Program personnel at the meeting or mail it within 15 days to: AHTD Connecting Arkansas Program, RE: I-30 PEL Study, 4701 Northshore Drive, North Little Rock, AR 72118. Email: Info@ConnectingArkansasProgram.com.

| Domments:  Being at the public meeting and studying the proposed  10 lane W(2) cd's along partine I-30 cornidor  further convinus me that control Arkansas needs to invest in restricturing the public transit-system so  that there are other choices other than religing on the | Name :                 |                       |                |
|---|------------------------|-----------------------|----------------|
| Domments:  Being at the public meeting and studying the proposed  10 lane W(2) cd's along partine I-30 cornidor  further convinus me that control Arkansas needs to invest in restricturing the public transit-system so  that there are other choices other than religing on the | Address:               | Phone: ()             |                |
| further convinus me that central Arkansas needs to  | -                      |                       |                |
| Being at the pulsit meeting and studying the proposed 10-lane M(2) cd's along partial I-30 cornidor further convinus me that central Arkansas needs to invest in restricturing the public transit-system so that there are other choices other than religing on the               | =-mail:                |                       |                |
| Being at the pulsit meeting and studying the proposed 10-lane M(2) cd's along partial I-30 cornidor further convinus me that central Arkansas needs to invest in restricturing the public transit-system so that there are other choices other than religing on the               | Comments:              |                       |                |
| invest in restricturing the public transit system so<br>must there are other choices other than religing on the   | Being at the puesiis 1 | neeting and studying  | g the proposed |
| that there are other choices other than relying on the  | 12.6                   |                       |                |
| automobile. This proposed plan is projected to 2040   | invest in restricturin | g the public transit  | system so      |
|   | antomobile. This pri   | posed plan i projecte | ying on the    |

(Continued on back)

| and costs more of the \$450 million budget, which i   |
|---|
| alst of 4 and a lot of space. Il A A A A A A A A A A A A A A A A A A                                    |
| I think the reasoning behind going to the 10 -lan   |
| M2 cd's needs to be further evaluated - is it   |
| Tally worn an extra \$ 29 mmm - based on  |
| wast time in partie & supery? I lossed at   |
| The numbers and it wasn't that much differente  |
| Also, want to stress the cast I west connections  |
| and veally thinking about how trese can be  |
| further enhanced other trum widening, lighting  |
| They read to be places where people I community   |
| cornect. It willing to not have 10-lane y 2 ces   |
| it dollars don't dern for good unban Patrice  |
| there east west connections.  |
|   |
| allestrin the almit for AHTO to main thin The   |
| expanse of the highway - how do they fre see the  |
| Arleans in Maintaining?   |
|   |
| I'd vather must in better public francit system,  |
| have & lane Mr ca's and further en bance  |
| und west connections than have all the sufety   |
| and naiting Ismes projected for 2040.   |
|   |
| Need to really think about apart the value of   |
| Necd to really think about apart the value of<br>adding \$25 milling to 10-lane (2) cd -<br>not nown is |
| not north it  |
|   |
|   |

For additional information, please visit our website at <u>www.ConnectingArkansasProgram.com</u>

#### **April English**

From: Connecting Arkansas Program <info@connectingarkansasprogram.com> on behalf of

Connecting Arkansas Program

Sent: Monday, April 27, 2015 10:41 AM

To: CA0602\_I-530-Hwy.\_67\_Widening\_Reconst.\_I-30\_I-40\_F.Comments7@docs.e-

builder.net

**Subject:** 2015-04-23\_EML\_CA0602\_Walker\_IDONOTWantAnyWideningOfI630

**From:** Robert Walker [mailto:therobertwalker@hotmail.com]

Sent: Thursday, April 23, 2015 6:03 PM

**To:** Connecting Arkansas Program; Warwick Representative Sabin

Subject: RE: I DO NOT want any widening of I-630

Now that we have established communication.

You are just going to run over us, our neighborhood, again, with a noisy, disruptive, crime causing, neighborhood decaying, freeway again, right?

I 630 pervades my neighborhood with noise.

The 630 exit onto Woodrow makes a wall of steel splitting my neighborhood. It is the only exit from 630 leading into a narrow two lane residential street.

630 was built before FEMA flood plain regulations. Floods happen in my neighborhood. Houses flood. Neighbors nearly drown. This is due to 630 grading.

Any construction along the I 30 - 630 route will increase noise and pollution along my stretch without any mitigation until actual widening at the stretch along my neighborhood, the part which was constructed first.

Who are the Federal officials to contact about these projects?

I've received your comment and provided it to the project team. Thanks.



**Jon Hetzel**CAP Communications Manager
Office: 501-255-1519

E-mail: Info@ConnectingArkansasProgram.com

**From:** Robert Walker [mailto:therobertwalker@hotmail.com]

Sent: Saturday, April 18, 2015 11:28 PM

**To:** info@connectingarkansasprogram.com **Subject:** I DO NOT want any widening of I-630

I DO NOT want any widening of I-630 from
Robert Charles Walker
3224 West Capitol
Little Rock, Ar. 72205
telephone 501-666-6111

therobertwalker@hotmail.com

# ARKANSAS STATE HIGHWAY AND TRANSPORTATION DEPARTMENT

Scott E. Bennett, P.E.

Director

Telephone: (501) 569-2000

Voice/TTY: 711





P.O. Box 2261 Little Rock, AR 72203-2261 Telefax: (501) 569-2400 www.ArkansasHighways.com

## Phone Call – Comment Documentation

Date Call Received: 4/28/15

Commenter: Long, Dennis

Comment: Has property at 9th street and I-30. Wants to know if there is anything on the internet showing what AHTD will do regarding the I-30 job and impacted property.

From:

Hetzel, Jon, D <jdhetzel@garverusa.com> on behalf of Hetzel, Jon, D

Sent:

Monday, May 04, 2015 9:46 AM

To:

CA0602\_I-530-Hwy.\_67\_Widening\_Reconst.\_I-30\_I-40\_F.Comments7@docs.e-

builder.net

Subject:

2015-04-29\_EML\_CA0602\_Holland\_I30CorridorQuestion

From: Steve Holland [mailto:sholland@thesoco.com]

Sent: Wednesday, April 29, 2015 9:13 AM

To: Roberson, Blake, W

Subject: I-30 corridor question

#### Blake,

I know you aren't working on the I-30 Corridor project, but I was hoping you could put me in touch with someone who is.

I saw an article in the newspaper yesterday showing some of the potential displacement locations in NLR. One is a billboard that is on our property. The other was listed as "400 E 13<sup>th</sup> St" which is the corner we set on. I know everything is preliminary and subject to change. But we would like to know how close the widening will be to our front door. I-30 is directly in front our office. In fact we use part of the ROW for employee parking. We would like to know if there is the potential that this project would decimate our business by taking away our access for freight trucks, customers, etc.

I went to some of the public input meetings that were held. I did not see anything like what is described in the newspaper.

Any information that we could get concerning the potential impact on the area around  $13^{th}$  & N Cypress would be greatly appreciated.

Sincerely,



Steve Holland

The Southern Co. of NLR, Inc.

501-376-6333

From:

Connecting Arkansas Program <info@connectingarkansasprogram.com> on behalf of

Connecting Arkansas Program

Sent:

Monday, May 04, 2015 9:06 AM

To:

CA0602\_I-530-Hwy.\_67\_Widening\_Reconst.\_I-30\_I-40\_F.Comments7@docs.e-

builder.net

Subject:

2015-05-01\_EML\_CA0602 Maher I30PELStudy

**Attachments:** 

30 and 630 Expansion Resolution 2014.pdf

From: Boyd Maher [mailto:Boyd.Maher@arkansas.gov]

Sent: Friday, May 01, 2015 4:57 PM

To: info@connectingarkansasprogram.com

Subject: I-30/630 PEL study

Dear Sir or Madam:

The Capitol Zoning District Commission passed the attached resolution last year regarding the potential widening of Interstates 30 and 630 through downtown Little Rock. Our agency has already submitted this resolution to AHTD, but wished to resubmit since the public comment period on the PEL study is closing. We hope this material is helpful in your review.

Yours,

Boyd I. Maher, Executive Director Capitol Zoning District Commission 410 S. Battery St, Little Rock, AR 72201 501-324-9644 czdc.arkansas.gov

## CAPITOL ZONING DISTRICT COMMISSION RESOLUTION REGARDING POTENTIAL WIDENING OF INTERSTATES 630 and 30

#### August 21, 2014

WHEREAS the purpose of the Capitol Zoning District Commission is to promote the general welfare of the state, and the Commission has been tasked with preserving the dignity of the Arkansas State Capitol and Governor's Mansion, ensuring efficient expenditure of public funds, and promoting the safety, convenience, and general well-being of the District's inhabitants and property owners; and

WHEREAS Interstates 630 and 30 in their current form have long served as physical and cultural barriers, disconnecting neighborhoods in Arkansas's capital city, and expanding these freeways could serve to exacerbate this sense of disconnect; and

WHEREAS the prevalence of auto-centric transportation infrastructure such as urban freeways reduces people's transportation choices by making driving the only viable option for many; and

WHEREAS residents of Little Rock and Central Arkansas have long expressed a preference for building a more balanced transportation system including improved public transit, better walking and biking infrastructure, and a well-connected street grid; and recent development along Main Streets in Little Rock and North Little Rock, and in a broad range of communities across Arkansas and the nation have demonstrated that there is strong demand for dense, livable, walkable, vibrant neighborhoods where people can take care of many daily needs without having to drive; and

WHEREAS rather than reducing congestion, a growing body of research indicates that road expansions tend to induce new demand, increase traffic, and make urban development more difficult; and

WHEREAS Metroplan's Metro 2030.2 study shows that the design of roadways, public transportation systems, and pedestrian and bicycle facilities can significantly impact personal and public health; that increased dependence on automobiles has also contributed to physical inactivity; that the prevalence of auto-centric development patterns is a major factor in regional air quality; that transportation infrastructure addressing only the needs of automobiles discourages healthy behaviors and encourages driving to all destinations; and that when transportation options are limited, fewer people are able to contribute to the economic development of the region; and

WHEREAS wider interstates through downtown Little Rock could have significant potential to adversely impact the character and historic integrity of the neighborhoods surrounding the State Capitol and Governor's Mansion, other downtown neighborhoods, and hundreds of individual historic properties;

**NOW THEREFORE BE IT RESOLVED** that the Capitol Zoning District Commission supports transportation planning that strives to maximize transportation choices in the area, leading to reduced costs, improved economic development, strengthened neighborhoods, healthier citizens, and greater personal freedom; and

**BE IT FURTHER RESOLVED** that the Capitol Zoning District Commission earnestly recommends that the Arkansas Department of Highways and Transportation give the strongest possible consideration to the broadest range of available alternatives, while preserving Little Rock's historic neighborhoods, to widening Interstates 630 and 30 through downtown Little Rock.

## RECEIVED

MAY 0 5 2015

## **GARVER, LLC**

Courtney R. Gentry 1509 Welch Street Little Rock, AR 72202 Courtney.R.Gentry@gmail.com

April 16, 2015

To Whom It May Concern:

My name is Courtney Gentry, and I live at 1509 Welch Street. I purchased this home in 2009 while in my mid-twenties. I fell in love with the history of my home and felt that even though the neighborhood was definitely transitional, it had the potential for revival and reinvention. My neighbors are friendly, children play freely outside, and the neighborhood itself is in a great location. In addition, I also work downtown, which keeps my commute extremely reasonable. I can't imagine living anywhere else at this point in my life.

Since I bought my home, I have seen the beginnings of a downtown renaissance. Entrepreneurs are realizing that our city's downtown has promise. Young people are flocking to downtown to live, work, and play because they love the kind of atmosphere developing in this part of town. It has a wonderful mix of small town charm and city ambience that is alluring to a large number of people from different walks of life. Millions of dollars of investment are being poured into downtown to draw even more people to it. Each month, new restaurants are opening, buildings are being renovated for business and residential use, and events are scheduled to bring people into downtown. The downtown area both north and south of I-630 are starting to generate a feeling of community and purpose. This area is reinventing itself for the twenty-first century. Residents are currently calling on the city to develop complete road plans to safely accommodate bicyclists on downtown surface streets.

The mayors of both Little Rock and North Little Rock are bringing in businesses to locate to the downtown area to revitalize our cities. If we are in the midst of a real renaissance, how could it be in the city's best interest to further demarcate parts of downtown with the widening of the interstate corridors? In the short term, I see it impacting the people who call downtown home by forcing us to endure the commotion and inconvenience of the construction project itself. In the long-term, I see such a project putting a more solid chokehold on this area of the city that is just now starting to revive itself. Lessons should be learned from what happened to communities north and south of the I-630 corridor construction decades earlier. While very convenient, the convenience was gained at the expense of the residents of these communities. These areas are just now starting an era of rehabilitation and revitalization.

I fail to see a legitimate purpose of further widening the I-30 corridor through the heart of our downtown that could not be solved with other means. As a resident who also works downtown, I have noticed that the only times that I-630 and I-30 are congested are during peak commuter traffic times in the morning and afternoon. Outside of those times, and the occasional traffic accident outside of these times, the traffic flow is unproblematic. I can get from my home to the west side of town or to North Little Rock in minutes without incident or inconvenience. Most of the traffic delays that I have witnessed in my years of driving during these hours are related more to drivers' impatience and inattention. Drivers fail to obey traffic laws and either drive far above the speed limit or well below, change lanes without signaling, talk on their cell phones or text when they should be paying attention, rubberneck at accidents and at cars pulled over by police, and overall not using common sense. There would be far less traffic congestion if people weren't so focused on getting ahead of the next person and getting out of town. We could all benefit if everyone exercised their better judgment, allowed cars to change lanes and merge into traffic appropriately, and acted reasonably when behind the wheel. This is an issue that won't be solved by simply widening the interstate. Driver behavior cannot be changed by widening the roads on which they drive; it only gives them more lanes to engage in their bad behaviors. Instead, we need to look at how to alter drivers' behavior through changing the way the roads are striped, signage, and other traffic calming methods. Perhaps even slightly lowering the speed limit from the Roosevelt exit to the I-40 interchange might help alleviate some of the problem. Drivers should also be made aware of different means of traveling in and out of the city. If the same amount of people are taking ten different routes instead of two, traffic congestion would dissipate.

I fear that the allure of widening these interstate corridors comes from people who have no invested interest in the city itself. The city is merely a place to work and then escape as quickly as possible. These people would more than welcome widening interstates because it would facilitate their egress. I doubt that they have even stopped to consider the impact that such a course of action would have upon downtown and its residents. The city of Little Rock has a population of approximately 200,000 and the entire metropolitan area has just under 730,000 according to the latest census data. By comparison, the city of Dallas, Texas has a population of just over 1.2 million and a metropolitan population of over 6.5 million. Granted, this area has more highway routes to choose from, but most of them still keep to three lanes. The city is even contemplating demolishing the highways that cut through their downtown in order to encourage real estate development. By looking at trends in Dallas, as well as other larger cities around the

<sup>&</sup>lt;sup>1</sup> "Little Rock, Arkansas." Wikipedia, last modified April 7, 2015. Accessed April 16, 2015. wikipedia.org/wiki/Little Rock, Arkansas

<sup>&</sup>lt;sup>2</sup> "Dallas, Texas." Wikipedia, last modified April 14, 2015. Accessed April 16, 2015. wikipedia.org/wiki/Dallas\_texas

world, a new trend of rethinking highway development is occurring. It seems that simply adding on to a highway seems like a twentieth century answer to a twenty-first century problem.

Another issue is that of funding. The city has already had issues with highway funding projects. At this point in time, I do not believe that this project has 100% of its funding accounted for. Where would the funding come from? The US Highway trust fund is in danger. Arkansas already has a funding deficit of \$160 million for highway projects. Ongoing projects are stalled until Congress can act on how to fund the trust fund. An estimated \$490 million of federal funding is in danger if an agreement cannot be reached.<sup>3</sup> Why would anyone think to start a new expansion project that would prove to be more costly than replacing the existing structures when we have not secured funding for projects that are already pending? It is extremely fiscally irresponsible. Such a project should not be attempted without the certainty of being able to fund it to completion.


I think that while widening these corridors seem like the obvious and simplest solution to the traffic problem, it would be in the city's best interest to spend more time discussing alternative options. We have a chance to do something innovative that will help our city thrive in the years to come. We need to look at incentives for attracting people to come to live as well as work in the city. We need to look at traffic calming strategies to alleviate congestion throughout the city. The city's mass transit system should be evaluated to increase efficiency, reliability, and convenience to increase ridership. I hope that serious thought goes into developing a solution can that has minimal negative impact on the city's downtown residents and businesses.

Sincerely,

Courtney R. Stentry
Courtney R. Gentry

1509 Welch Street Little Rock, AR 72202

30 AFR 2015 PM2 1



Connecting AR Program
RE: 1-30 PEL Study
H701 Northshore Drive
North Little Rock, AR 72118

72118532501

րվուլիլիննիրը անդարդիննիրը հուրաբանին անհանգությունների հայարան հայարական հայարական հայարական հայարական հայարա

<sup>&</sup>lt;sup>3</sup> "Arkansas Highway Department Stalls Projects Due To Funding Uncertainty." *Times Record, Online Edition,* March 25, 2015. Accessed April 16, 2015. swtimes.com/news/arkansas-highway-department-stalls-projects-due-funding-uncertainty