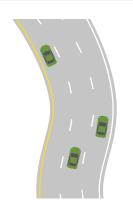
I-30/I-40 SAFETY EXISTING CONDITIONS



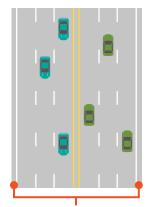
CURVES

8 Deficient Locations Curves do not meet design standards



SHOULDERS

9 Deficient Locations Inadequate shoulder widths

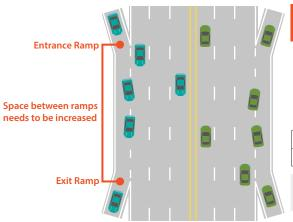


Existing shoulders range from 1-6 ft wide and proposed widths are 10 ft or greater

RAMP SPACING

11 Deficient Locations

Lack of required spacing to safely allow weaving between entrance/exit ramps



PROPOSED ALTERNATIVES

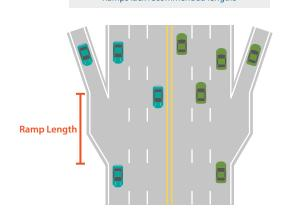
All safety deficiencies are corrected except for the following:

	Ramp Spacing for the Study Corridor	
	Alternative Includes Single-Point Urban Interchange (SPUI) at Cantrell Rd.	Alternative Includes Split Diamond at Cantrell Rd.
	Improved but still less than desirable	
8-Lane	8	4
6-Lane ¹	6	4

¹The 6-lane alternative provides a Collector-Distributor (CD) Road which allows ramp movements to occur on a slower speed facility.

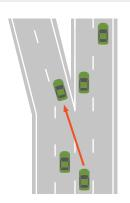
RAMP LENGTH

15 Deficient Locations Ramps lack recommended lengths



LEFT EXITS

2 Deficient LocationsLeft exits on I-40 cause significant weaving issues



RIVER NAVIGATION

1 Deficient Location

Pier obstructions in navigational channel under I-30

